







Planning and Development Services Department

PB-14-166 LUC/ Ordinance 140693 Amend Future Land Use Map Series concerning historic districts

April 2, 2015 Legistar #140693

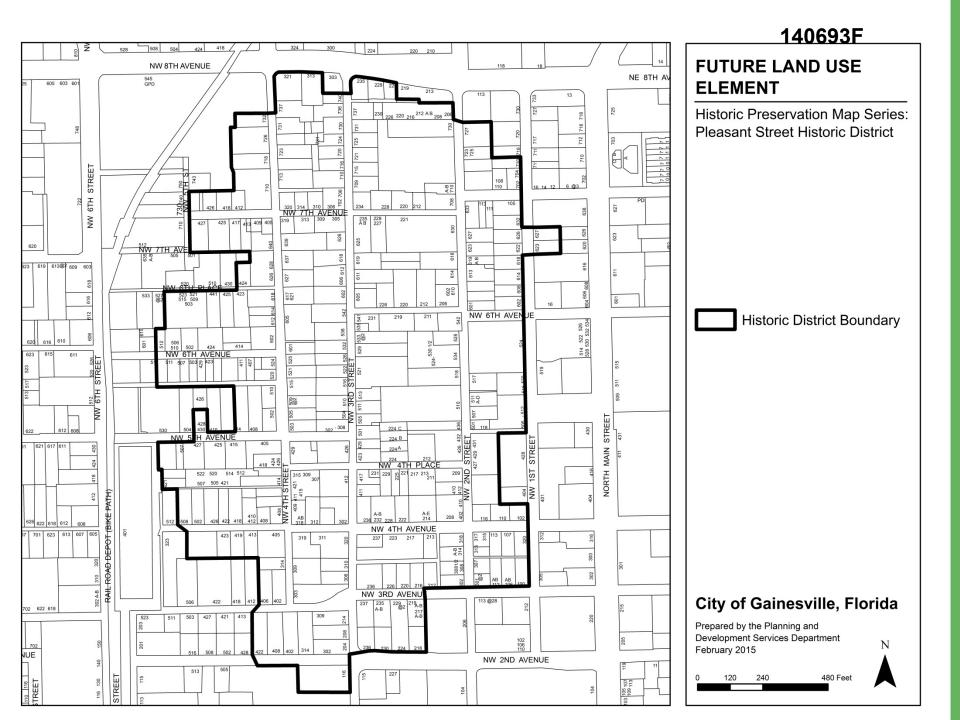
Prepared by Onelia Lazzari

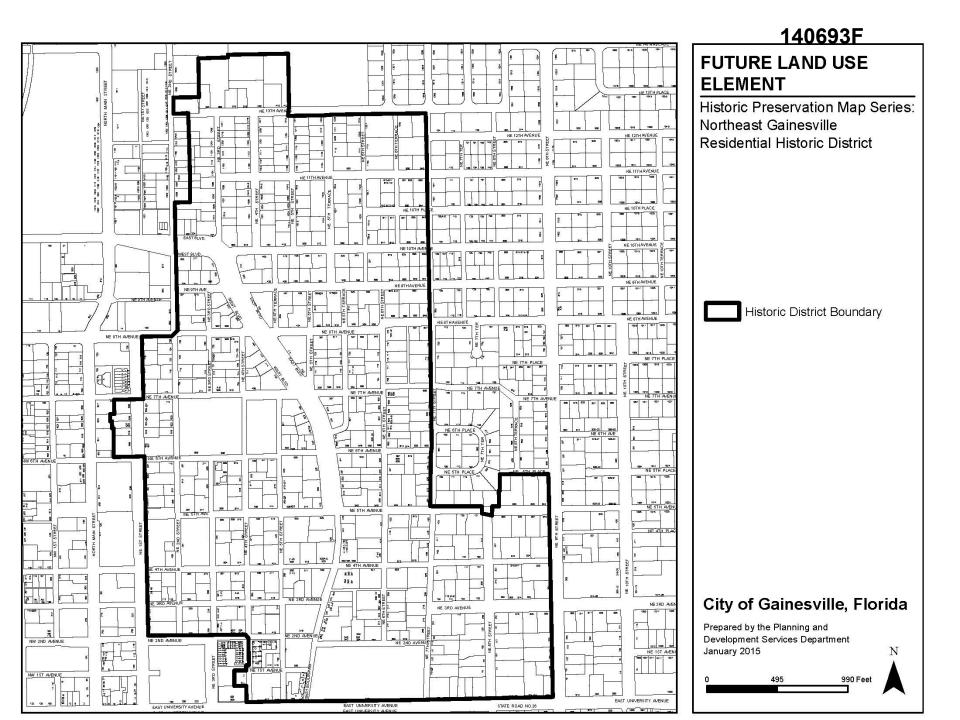


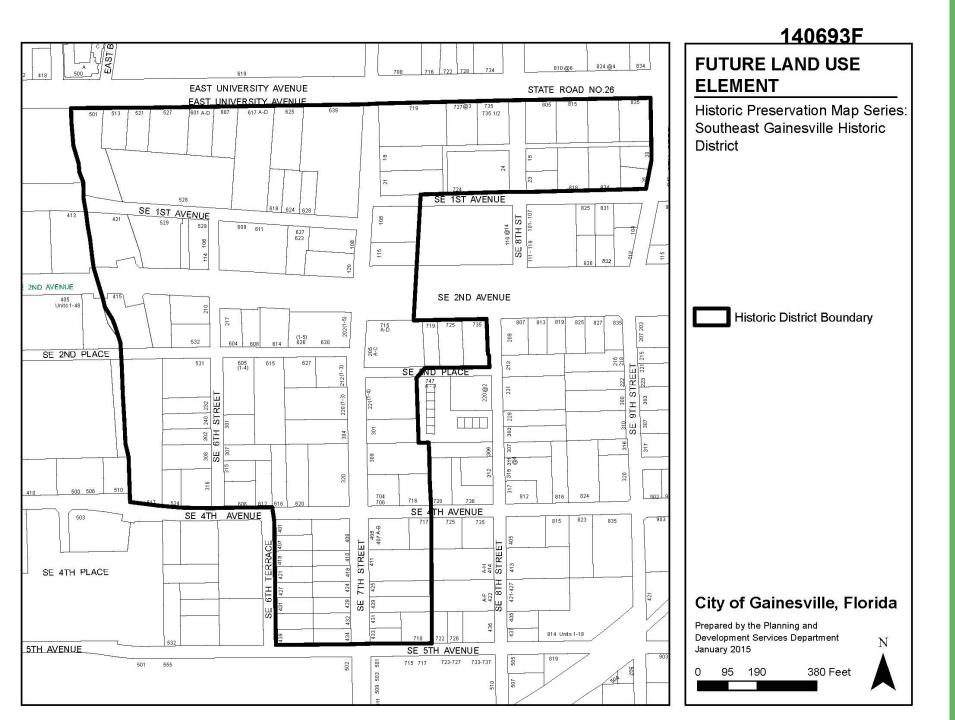


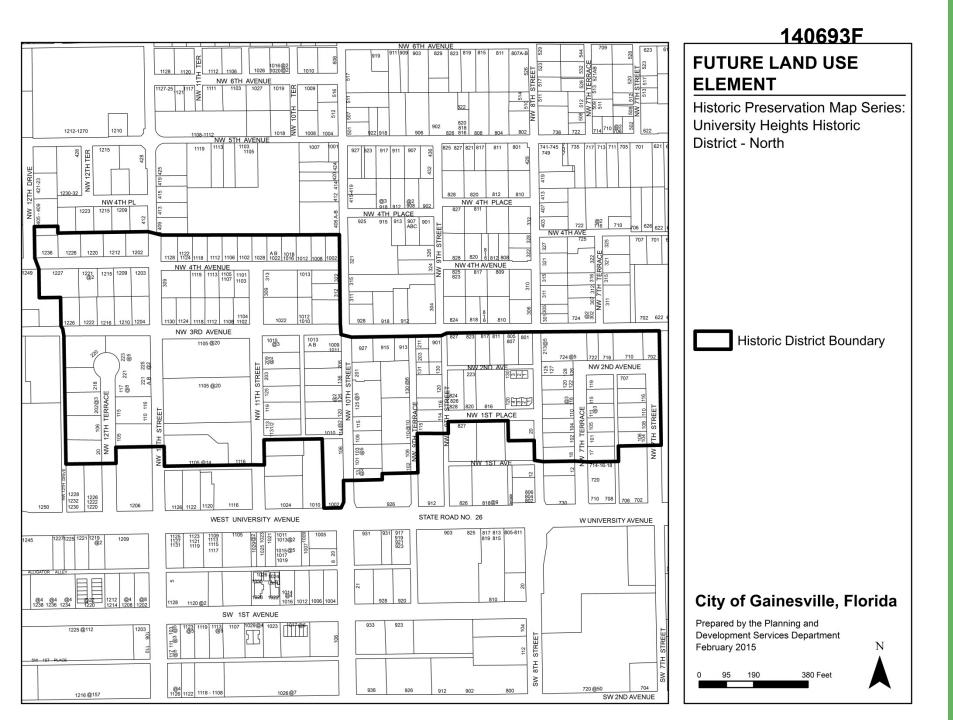
Petition Description

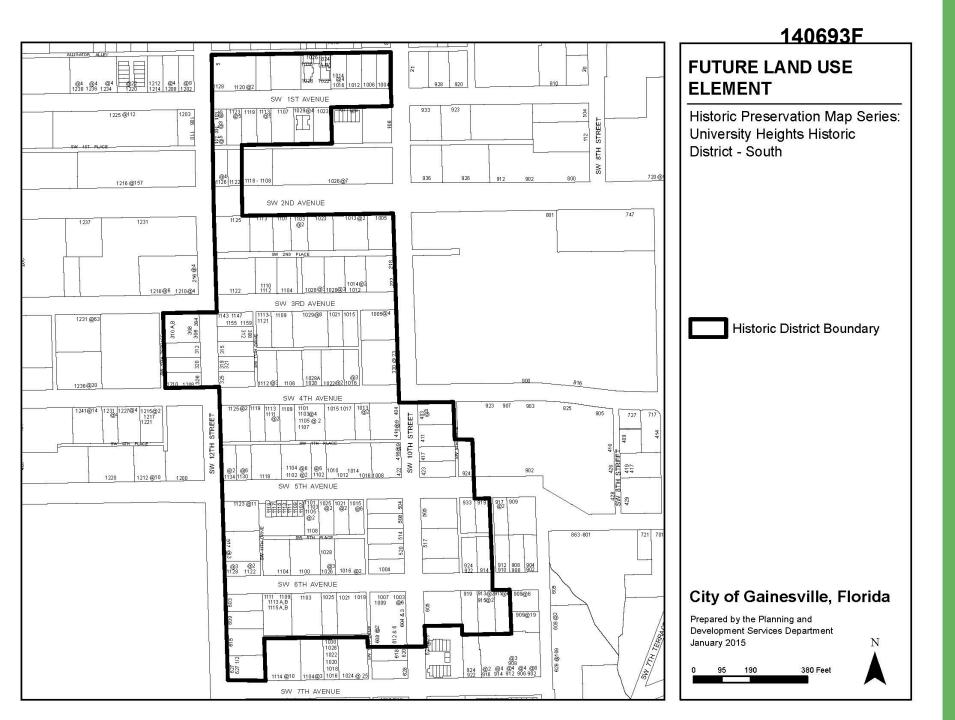
- Amend the Future Land Use Map Series to delete existing maps of the historic districts that show boundaries and contributing/non-contributing structures
- Replace with 5 maps showing only the district boundaries













Staff Recommendation

Approve Petition PB-14-166 LUC (Plan Board voted: 6-0 to approve)

Approve Ordinance 140693 for transmittal to the Florida Department of Economic Opportunity