# LEGISLATIVE # 200887A

1	ORDINANCE NO. 200887		
23	An ordinance of the City of Gainesville, Florida, amending the Zoning Map		
4 5	Atlas by rezoning approximately 83.79 acres of property generally located on the 755-1100 block on the south side of NE 39 <sup>th</sup> Avenue, as more specifically described in this ordinance, from Planned Development (PD) to Automotive- Oriented Business (BA), Urban 2 (U2), and Urban 6 (U6); providing directions to		
6 7			
8 9	the City Manager; providing a severability clause; providing a repealing clause; and providing an effective date.		
10 11			
12	WHEREAS, Section 163.3167, Florida Statutes, requires the City of Gainesville to maintain a		
13	Comprehensive Plan to guide the future development and growth of the city; and		
14	WHEREAS, Section 163.3177(6), Florida Statutes, requires the City of Gainesville		
15	Comprehensive Plan to include a Future Land Use Element with a Future Land Use Map that		
16	designates the future general distribution, location, and extent of the uses of land for		
17	residential, commercial, industry, agriculture, recreation, conservation, education, public		
18	facilities, and other categories of the public and private uses of land, with the goals of		
19	protecting natural and historic resources, providing for the compatibility of adjacent land uses,		
20	and discouraging the proliferation of urban sprawl; and		
21	WHEREAS, the City of Gainesville is required by Section 163.3202, Florida Statutes, to adopt or		
22	amend and enforce land development regulations that are consistent with and implement the		
23	Comprehensive Plan and that are combined and compiled into a single land development code		
24	for the city; and		
25	WHEREAS, the City of Gainesville Land Development Code (Chapter 30 of the City of Gainesville		
26	Code of Ordinances) establishes zoning districts to implement the Comprehensive Plan and		
27	land development regulations on specific classifications of land within the city; and		

1

28 WHEREAS, this ordinance, which was noticed as required by law, will amend the Zoning Map

29 Atlas by rezoning the property that is the subject of this ordinance; and

WHEREAS, the City Plan Board, which acts pursuant to the authority granted in Section 4.02 of the Charter Laws of the City of Gainesville and which acts as the Local Planning Agency pursuant to Section 163.3174, Florida Statutes, held a public hearing on February 25, 2021, and voted to recommend that the City Commission approve this rezoning; and

WHEREAS, at least ten days' notice has been given once by publication in a newspaper of general circulation notifying the public of this proposed ordinance and of public hearings to be held by the City Commission; and

37 WHEREAS, public hearings were held pursuant to the notice described above at which hearings

the parties in interest and all others had an opportunity to be and were, in fact, heard; and

39 WHEREAS, the City Commission finds that the rezoning of the subject property will be

40 consistent with the City of Gainesville Comprehensive Plan when the amendment to the

41 Comprehensive Plan adopted by Ordinance No. 200886 becomes effective as provided therein.

42 NOW, THEREFORE, BE IT ORDAINED BY THE CITY COMMISSION OF THE CITY OF GAINESVILLE,

43 **FLORIDA:** 

44 **SECTION 1.** The Zoning Map Atlas of the City of Gainesville is amended by rezoning the 45 following property from Planned Development (PD) to Automotive-Oriented Business (BA), 46 Urban 2 (U2), and Urban 6 (U6):

47 See legal description attached as **Exhibit A** and made a part hereof as if set forth 48 in full. The location of the property is shown on **Exhibit B** for visual reference.

- 49 In the event of conflict or inconsistency, **Exhibit A** shall prevail over **Exhibit B**.
- 50

51 **SECTION 2.** The City Manager or designee is authorized and directed to make the necessary

52 changes to the Zoning Map Atlas to comply with this ordinance.

53 **SECTION 3.** If any word, phrase, clause, paragraph, section, or provision of this ordinance or 54 the application hereof to any person or circumstance is held invalid or unconstitutional, such 55 finding will not affect the other provisions or applications of this ordinance that can be given 56 effect without the invalid or unconstitutional provision or application, and to this end the 57 provisions of this ordinance are declared severable.

SECTION 4. All ordinances or parts of ordinances in conflict herewith are to the extent of such conflict hereby repealed, including specifically Ordinance No. 960937 which is hereby repealed.
SECTION 5. This ordinance will become effective immediately upon adoption; however, the rezoning will not become effective until the amendment to the City of Gainesville
Comprehensive Plan adopted by Ordinance No. 200886 becomes effective as provided therein.

63

64	PASSED AND ADOPTED this day of	, 2022.	
65			
66			
67			
68		LAUREN POE	
69		MAYOR	
70			
71	Attest:	Approved as to form and legality:	
72		· · · · · · · · · · · · · · · · · · ·	
73			
74			
75	OMICHELE D. GAINEY	DANIEL M. NEE	
76	CITY CLERK	INTERIM CITY ATTORNEY	
77			
78			
79	This ordinance passed on first reading this _	day of , 2022.	
80			
81	This ordinance passed on second reading this day of, 2022.		

# Exhibit A to Ordinance 200887

### **LEGAL DESCRIPTIONS**

### PARCEL A (Proposed BA Zoning)

A PORTION OF THE NORTHWEST 1/4 OF SECTION 28, TOWNSHIP 9 SOUTH, RANGE 20 EAST, CITY OF GAINESVILLE, ALACHUA COUNTY, FLORIDA; BEING MORE PARTICULARLY DESCRIBED AS FOLLOWS:

COMMENCE AT THE NORTHEAST CORNER OF SECTION 28, TOWNSHIP 9 SOUTH, RANGE 20 EAST, ALACHUA COUNTY, FLORIDA AND RUN THENCE SOUTH 89°08'12" WEST, ALONG THE NORTH LINE OF SAID SECTION 28, A DISTANCE OF 3410.84 FEET; THENCE SOUTH 01°04'46" EAST, 63.87 FEET TO A POINT ON THE SOUTH RIGHT OF WAY LINE OF STATE ROAD NO. 222, BEING THE NORTHWEST CORNER OF LOT 1 OF A MINOR SUBDIVISION AS RECORDED IN MINOR SUBDIVISION BOOK 2, PAGE 35 OF THE PUBLIC RECORDS OF ALACHUA COUNTY, FLORIDA AND TO THE POINT OF BEGINNING; THENCE CONTINUE SOUTH 01°04'46" EAST, ALONG THE WEST LINE OF SAID MINOR SUBDIVISION, ALONG THE EAST LINE OF A MINOR SUBDIVISION AS RECORDED IN MINOR SUBDIVISION BOOK 22, PAGE 23 OF SAID PUBLIC RECORDS, AND ALONG THE EAST LINE OF "NORTH MAIN STREET COMMERCIAL PARK", A SUBDIVISION AS PER PLAT THEREOF, RECORDED IN PLAT BOOK "H", PAGE 96 OF SAID PUBLIC RECORDS, AND A SOUTHERLY EXTENSION THEREOF, A DISTANCE OF 2442.08 FEET TO A POINT ON THE NORTH RIGHT OF WAY LINE OF N.E. 31st AVENUE; THENCE NORTH 89°24'01" EAST, ALONG SAID NORTH RIGHT OF WAY LINE, 598.43 FEET; THENCE NORTH 00°54'24" WEST, 205.00 FEET; THENCE NORTH 89°24'01" EAST, 167.62 FEET TO A POINT ON THE SOUTHERLY EXTENSION OF THE EAST LINE OF SAID MINOR SUBDIVISION RECORDED IN MINOR SUBDIVISION BOOK 2, PAGE 35 OF SAID PUBLIC RECORDS; THENCE NORTH 01°04'46" WEST, ALONG SAID SOUTHERLY EXTENSION AND SAID EAST LINE OF SAID MINOR SUBDIVISION RECORDED IN MINOR SUBDIVISION BOOK 2, PAGE 35, A DISTANCE OF 2240.60 FEET TO A POINT ON SAID SOUTH RIGHT OF WAY LINE OF STATE ROAD NO. 222; THENCE SOUTH 89°08'12" WEST, ALONG SAID SOUTH RIGHT OF WAY LINE, 766.65 FEET TO THE POINT OF BEGINNING.

CONTAINING 42.22 ACRES (1,839,130 SQUARE FEET), MORE OR LESS.

# Exhibit A to Ordinance 200887

## PARCEL B (Proposed U6 Zoning)

A PORTION OF THE NORTHWEST 1/4 OF SECTION 28, TOWNSHIP 9 SOUTH, RANGE 20 EAST, CITY OF GAINESVILLE, ALACHUA COUNTY, FLORIDA; BEING MORE PARTICULARLY DESCRIBED AS FOLLOWS:

COMMENCE AT THE NORTHEAST CORNER OF SECTION 28, TOWNSHIP 9 SOUTH, RANGE 20 EAST, ALACHUA COUNTY, FLORIDA AND RUN THENCE SOUTH 89°08'12" WEST, ALONG THE NORTH LINE OF SAID SECTION 28, A DISTANCE OF 3410.84 FEET; THENCE SOUTH 01°04'46" EAST, 63.87 FEET TO A POINT ON THE SOUTH RIGHT OF WAY LINE OF STATE ROAD NO. 222, BEING THE NORTHWEST CORNER OF LOT 1 OF A MINOR SUBDIVISION AS RECORDED IN MINOR SUBDIVISION BOOK 2, PAGE 35 OF THE PUBLIC RECORDS OF ALACHUA COUNTY, FLORIDA; THENCE NORTH 89°08'12" EAST, ALONG SAID SOUTH RIGHT OF WAY LINE, 766.65 FEET TO THE POINT OF BEGINNING; THENCE CONTINUE NORTH 89°08'12" EAST, ALONG SAID SOUTH RIGHT OF WAY LINE, 676.65 FEET; THENCE SOUTH 00°54'24" EAST, 1214.61 FEET; THENCE SOUTH 89°08'12" WEST, 672.99 FEET TO THE SOUTHEAST CORNER OF SAID MINOR SUBDIVISION; THENCE NORTH 01°04'46" WEST, ALONG THE EAST LINE OF SAID MINOR SUBDIVISION, 1214.62 FEET TO THE POINT OF BEGINNING.

CONTAINING 18.82 ACRES (819,644 SQUARE FEET), MORE OR LESS.

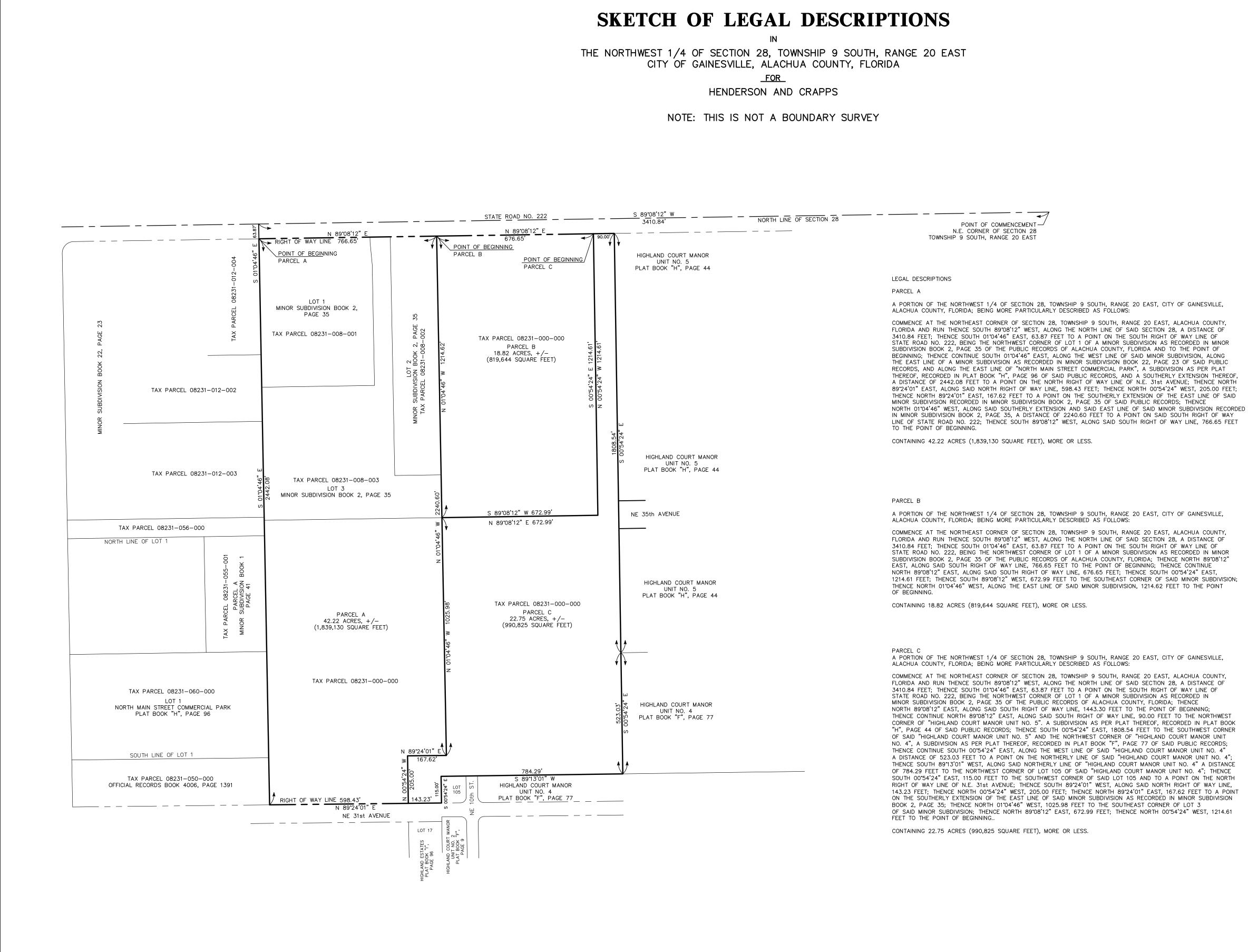
# Exhibit A to Ordinance 200887

### PARCEL C (Proposed U2 Zoning)

A PORTION OF THE NORTHWEST 1/4 OF SECTION 28, TOWNSHIP 9 SOUTH, RANGE 20 EAST, CITY OF GAINESVILLE, ALACHUA COUNTY, FLORIDA; BEING MORE PARTICULARLY DESCRIBED AS FOLLOWS:

COMMENCE AT THE NORTHEAST CORNER OF SECTION 28, TOWNSHIP 9 SOUTH, RANGE 20 EAST, ALACHUA COUNTY, FLORIDA AND RUN THENCE SOUTH 89°08'12" WEST, ALONG THE NORTH LINE OF SAID SECTION 28, A DISTANCE OF 3410.84 FEET; THENCE SOUTH 01°04'46" EAST, 63.87 FEET TO A POINT ON THE SOUTH RIGHT OF WAY LINE OF STATE ROAD NO. 222, BEING THE NORTHWEST CORNER OF LOT 1 OF A MINOR SUBDIVISION AS RECORDED IN MINOR SUBDIVISION BOOK 2, PAGE 35 OF THE PUBLIC RECORDS OF ALACHUA COUNTY, FLORIDA; THENCE NORTH 89°08'12" EAST, ALONG SAID SOUTH RIGHT OF WAY LINE, 1443.30 FEET TO THE POINT OF BEGINNING; THENCE CONTINUE NORTH 89°08'12" EAST, ALONG SAID SOUTH RIGHT OF WAY LINE, 90.00 FEET TO THE NORTHWEST CORNER OF "HIGHLAND COURT MANOR UNIT NO. 5". A SUBDIVISION AS PER PLAT THEREOF, RECORDED IN PLAT BOOK "H", PAGE 44 OF SAID PUBLIC RECORDS; THENCE SOUTH 00°54'24" EAST, 1808.54 FEET TO THE SOUTHWEST CORNER OF SAID "HIGHLAND COURT MANOR UNIT NO. 5" AND THE NORTHWEST CORNER OF "HIGHLAND COURT MANOR UNIT NO. 4", A SUBDIVISION AS PER PLAT THEREOF, RECORDED IN PLAT BOOK "F", PAGE 77 OF SAID PUBLIC RECORDS; THENCE CONTINUE SOUTH 00°54'24" EAST, ALONG THE WEST LINE OF SAID "HIGHLAND COURT MANOR UNIT NO. 4" A DISTANCE OF 523.03 FEET TO A POINT ON THE NORTHERLY LINE OF SAID "HIGHLAND COURT MANOR UNIT NO. 4"; THENCE SOUTH 89°13'01" WEST, ALONG SAID NORTHERLY LINE OF "HIGHLAND COURT MANOR UNIT NO. 4" A DISTANCE OF 784.29 FEET TO THE NORTHWEST CORNER OF LOT 105 OF SAID "HIGHLAND COURT MANOR UNIT NO. 4"; THENCE SOUTH 00°54'24" EAST, 115.00 FEET TO THE SOUTHWEST CORNER OF SAID LOT 105 AND TO A POINT ON THE NORTH RIGHT OF WAY LINE OF N.E. 31st AVENUE; THENCE SOUTH 89°24'01" WEST, ALONG SAID NORTH RIGHT OF WAY LINE, 143.23 FEET; THENCE NORTH 00°54'24" WEST, 205.00 FEET; THENCE NORTH 89°24'01" EAST, 167.62 FEET TO A POINT ON THE SOUTHERLY EXTENSION OF THE EAST LINE OF SAID MINOR SUBDIVISION AS RECORDED IN MINOR SUBDIVISION BOOK 2, PAGE 35; THENCE NORTH 01°04'46" WEST, 1025.98 FEET TO THE SOUTHEAST CORNER OF LOT 3 OF SAID MINOR SUBDIVISION; THENCE NORTH 89°08'12" EAST, 672.99 FEET; THENCE NORTH 00°54'24" WEST, 1214.61 FEET TO THE POINT OF BEGINNING.

CONTAINING 22.75 ACRES (990,825 SQUARE FEET), MORE OR LESS.



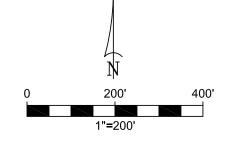
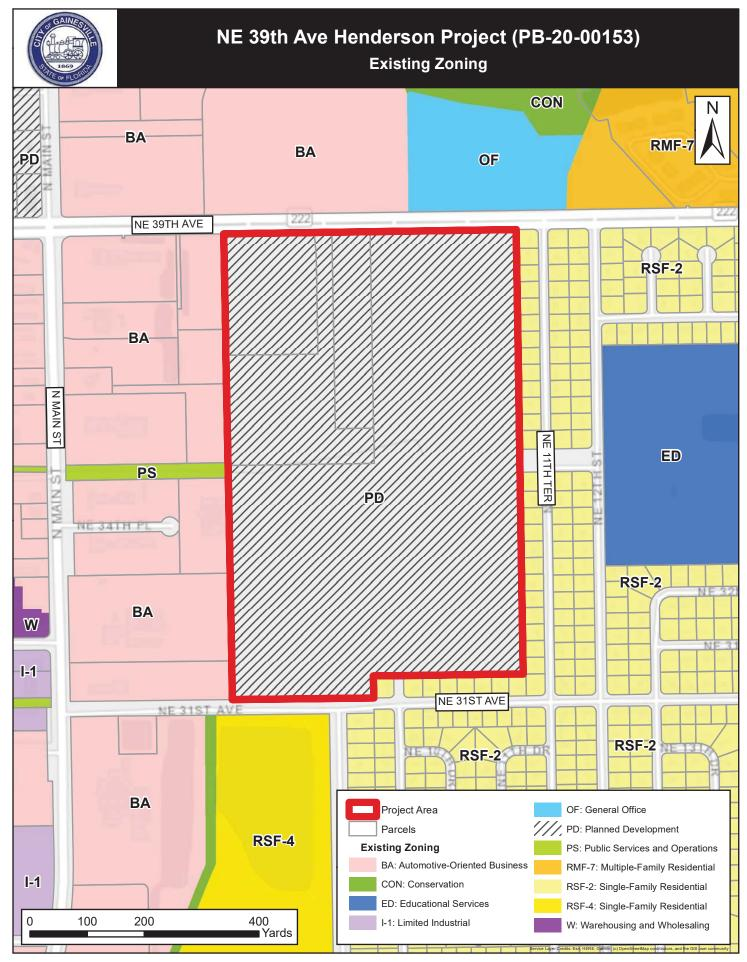




Exhibit B to Ordinance 200887



Page 1 of 2

Exhibit B to Ordinance 200887



Page 2 of 2