LEGISLATIVE # 120279A

DRAFT

1	ORDINANCE NO. 120279
2	An andinance encoding the Zening Man Atlan of the City of Chinemille
3 4	An ordinance amending the Zoning Map Atlas of the City of Gainesville, Florida, by rezoning approximately 313 acres of annexed properties, as more
5	specifically described in this ordinance, located in the Urban Village (in the
6	vicinity of SW 20 th Avenue, SW 24 th Avenue, SW 34 th Street, and SW 43 rd
7	Street) from the Alachua County zoning categories of Business and
8 9	professional (BP), Retail sales and services (BR), Planned development (PD), Single family low density (R-1a & R-1c), Multiple family medium density (R-
10	2), Multiple family medium-high density (R-2a), Multiple family high density
11	(R-3), and Manufactured mobile home park (RM) to the City of Gainesville
12	zoning category of Urban mixed-use district 2 (UMU-2); providing directions
13	to the City Manager; providing a severability clause; providing a repealing
14 15	clause; and providing an effective date.
16	WHEREAS, publication of notice of a public hearing was given that the Zoning Map
17	Atlas of the City of Gainesville, Florida, be amended by rezoning certain properties, as more
18	specifically described in this ordinance, from various Alachua County zoning categories to the
19	City of Gainesville zoning category of Urban mixed-use district 2 (UMU-2); and
20	WHEREAS, notice was given and publication made as required by law and a public
21	hearing was held by the City Plan Board on July 26, 2012; and
22	WHEREAS, pursuant to law, an advertisement no less than two columns wide by 10
23	inches long was placed in a newspaper of general circulation and provided the public with at least
24	seven (7) days advance notice of the first public hearing to be held in the City Hall Auditorium,
25	First Floor, City Hall, in the City of Gainesville; and
26	WHEREAS, a second advertisement no less than two columns wide by 10 inches long was
27	placed in the aforesaid newspaper and provided the public with at least five (5) days advance notice
28	of the second public hearing; and
29	WHEREAS, public hearings were held pursuant to the published notices described above
30	at which hearings the parties in interest and all others had an opportunity to be and were, in fact,

-1-

1 heard; and

2	WHEREAS, the City Commission finds that the rezoning of the property described
3	herein is consistent with the City of Gainesville Comprehensive Plan.
4	NOW, THEREFORE, BE IT ORDAINED BY THE CITY COMMISSION OF THE
5	CITY OF GAINESVILLE, FLORIDA:
6	Section 1. The Zoning Map Atlas of the City of Gainesville is amended by rezoning the
7	following described properties from the Alachua County zoning categories of Business and
8	professional (BP), Retail sales and services (BR), Planned development (PD), Single family low
9	density (R-1a & R-1c), Multiple family medium density (R-2), Multiple family medium-high
10	density (R-2a), Multiple family high density (R-3), and Manufactured mobile home park (RM) to
11	the City of Gainesville zoning category of Urban mixed-use district 2 (UMU-2):
12 13 14 15 16 17	The existing Alachua County zoning categories on the properties are depicted on the map attached as Exhibit "A" (consisting of 1 page) and made a part hereof as if set forth in full. The new City of Gainesville zoning category on the properties is depicted on the maps attached as Exhibit "B" (consisting of 3 pages) and made a part hereof as if set forth in full.
18 19	Section 2. The City Manager is authorized and directed to make the necessary changes to
20 21	the Zoning Map to comply with this ordinance.
22	Section 3. If any word, phrase, clause, paragraph, section or provision of this ordinance
23	or the application hereof to any person or circumstance is held invalid or unconstitutional, such
24	finding shall not affect the other provisions or applications of this ordinance that can be given
25	effect without the invalid or unconstitutional provision or application, and to this end the
26	provisions of this ordinance are declared severable.
27	Section 4. All ordinances, or parts of ordinances, in conflict herewith are to the extent of
28	such conflict hereby repealed.
29	Section 5. This ordinance shall become effective immediately upon final adoption.

-2-

DRAFT

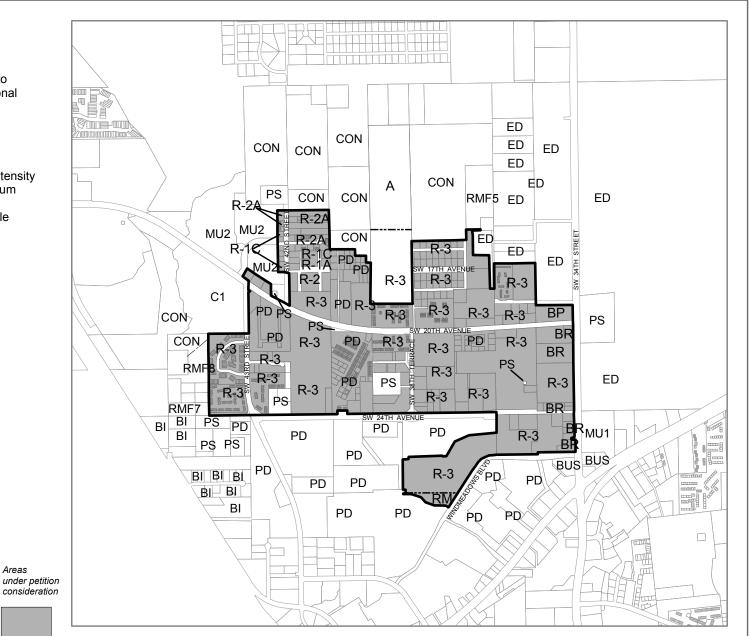
9/12/12

1			
2	PASSED AND ADOPTED this	day of	, 2012
3			
4			
5			
6		CRAIG LOWE	
7		MAYOR	
8			
9	ATTEST:	APPROVED AS TO FORM A	ND LEGALITY:
10			
11			
12	By:	By:	
13	KURT LANNON	NICOLLE M. SHALLEY	
14	CLERK OF THE COMMISSION	CITY ATTORNEY	
15			
16			
17			
18		Janua C	2012
19	This ordinance passed on first reading this	day of	, 2012.
20			2012
21	This ordinance passed on second reading th	nis day of	_, 2012.

City of Gainesville Zoning Districts

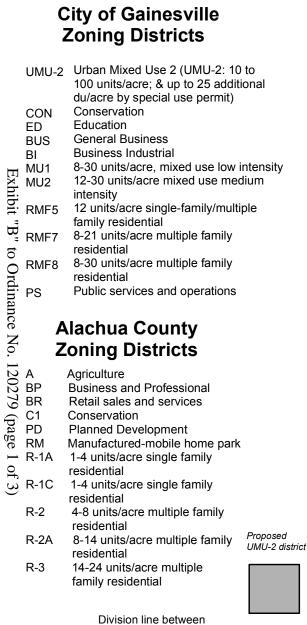
UMU-2 Urban Mixed Use 2 (UMU-2: 10 to 100 units/acre; & up to 25 additional du/acre by special use permit) Conservation CON Education ED General Business BUS **Business Industrial** BI 8-30 units/acre, mixed use low intensity MU1 12-30 units/acre mixed use medium MU2 intensity 12 units/acre single-family/multiple RMF5 family residential 8-21 units/acre multiple family Exhibit "A" to Ordi RMF7 residential 8-30 units/acre multiple family RMF8 residential Public services and operations PS **Alachua County** Zoning Districts

IJ.	Zoning Districts						
inance No. 120279	A BP BR C1 PD RM R-1A R-1C	Retail Conse Plann Manuf 1-4 ur reside	ess and Pr sales and ervation ed Develop factured-m nits/acre si ential				
	R-2	reside 4-8 ui reside	nits/acre m	ultiple family			
	R-2A	8-14 reside		multiple family	Areas		
	R-3	R-3 14-24 units/acre multiple family residential					
	Division line between two land use districts						
		N					



EXISTING ZONING

W	Name	Petition Request	Map(s)	Petition Number
No Scale	City of Gainesville, applicant	Rezone from various Alachua County districts to City of Gainesville UMU-2 district	4144, 4145, 4243, 4244, 4245, 4344, 4345	PB-12-73 ZON

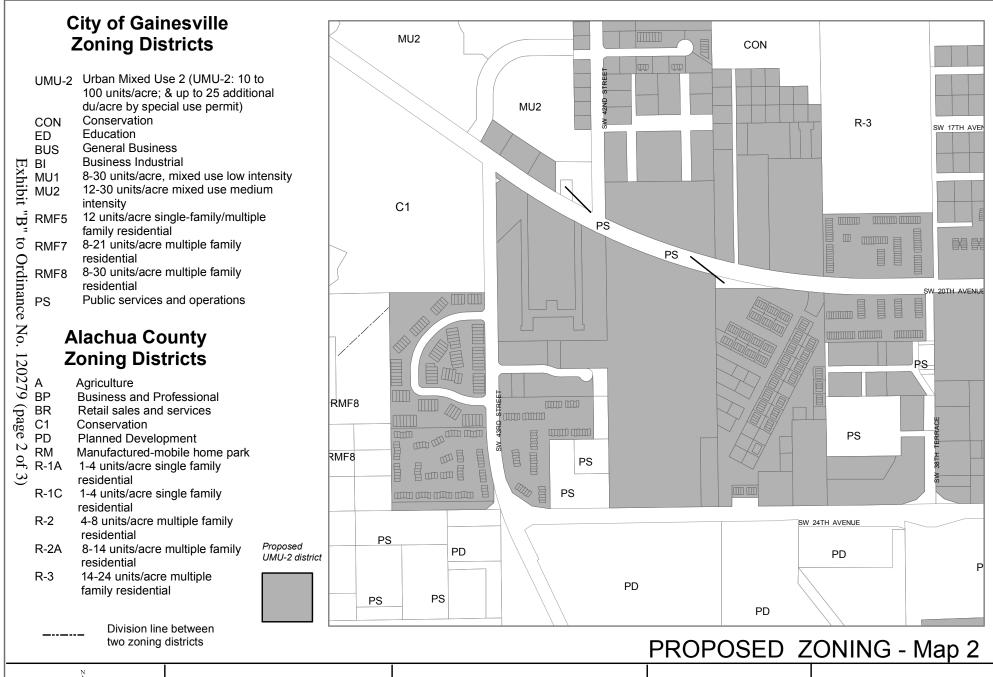


two zoning districts



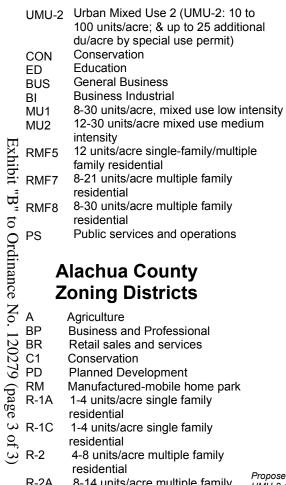
PROPOSED ZONING - Map 1

W	Name	Petition Request	Map(s)	Petition Number
No Scale	City of Gainesville, applicant	Rezone from various Alachua County districts to City of Gainesville UMU-2 district	4144, 4145, 4243, 4244, 4245, 4344, 4345	PB-12-73 ZON

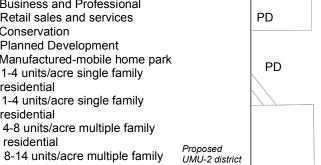


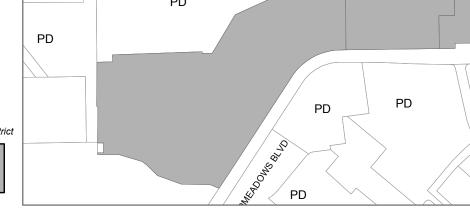
W	Name	Petition Request	Map(s)	Petition Number
No Scale	City of Gainesville, applicant	Rezone from various Alachua County districts to City of Gainesville UMU-2 district	4144, 4145, 4243, 4244, 4245, 4344, 4345	PB-12-73 ZON

City of Gainesville Zoning Districts



R-2A residential R-3 14-24 units/acre multiple family residential





Division line between two zoning districts



N E	Name	Petition Request	Map(s)	Petition Number
No Scale	City of Gainesville, applicant	Rezone from various Alachua County districts to City of Gainesville UMU-2 district	4144, 4145, 4243, 4244, 4245, 4344, 4345	PB-12-73 ZON



PD