# LEGISLATIVE # 110800D

# **Hodge Property**

Small-scale Comprehensive Plan Amendment Application Package

**Prepared for Submittal to:**The City of Gainesville, Florida

**Prepared on Behalf of:** Hodge Investments, Ltd.

# Prepared by:

Causseaux, Hewett, & Walpole, Inc.
Engineering • Surveying • Planning
6011 NW 1st Place Gainesville, Florida 32607
Phone: (352) 331-1976 Fax: (352) 331-2476
http://www.chw-inc.com

January 12, 2012 PN 11-0414

- 1. Cover Letter
- 2. Ss-CPA Application
- 3. Ownership Affidavit
- 4. Legal Description
- 5. Property Deed & Tax Records
- 6. Florida Department of State, Division of Corporations Information
- 7. Directions to Site
- 8. Neighborhood Workshop Materials
- 9. Justification Report
- 10. Map Set

- 1. Cover Letter
- 2. Ss-CPA Application
- 3. Ownership Affidavit
- 4. Legal Description
- 5. Property Deed & Tax Records
- 6. Florida Department of State, Division of Corporations Information
- 7. Directions to Site
- 8. Neighborhood Workshop Materials
- 9. Justification Report
- 10. Map Set



Focused on Excellence Delivered with Integrity January 12, 2012

Mr. Erik Bredfeldt, AICP, Ph.D., Planning and Development Director City of Gainesville Planning & Development Services 306 Northeast 6<sup>th</sup> Street Gainesville, FL 32601

Re: Hodge Property (Alachua County Tax Parcel 15239-000-000) – Small-scale Comprehensive Plan Amendment (Ss-CPA) Application

Dear Mr. Bredfeldt:

Attached, please find attached the following items:

- The required City of Gainesville application;
- An affidavit authorizing Causseaux, Hewett, & Walpole, Inc. as agent with property records and tax roll documents;
- A check in the amount of \$1,575.00 for application fees;
- Neighborhood Workshop materials;
- A legal description for the subject property;
- Fourteen (14) copies of the Ss-CPA Justification Report.

We submit these items for your review and approval for the above referenced project. As you know, the proposed change on ±0.25 acres is from Residential-Medium (RM) to Mixed Use Low (MUL). The Ss-CPA will enhance redevelopment opportunity by designating a FLU classification that is consistent with adjacent neighboring properties.

We trust this submittal will be sufficient for your review and subsequent approval by the City Plan Board and City Commission. If you have any questions or need additional information, please call me directly.

Sincerely,

Causseaux, Hewett, & Walpole, Inc.

Gerry Dedu

Gerry R. Dedenbach, AICP, LEED<sup>®</sup> AP Director of Planning & GIS Services

I:\JOBS\2011\11-0414\Application\SsCPA\LTR\_Hodge SsCPA\_120112.doc

6011 NW 1st Place Gainesville, Florida 32607

Phone: (352) 331-1976 Fax: (352) 331-2476 www.chw-inc.com

- 1. Cover Letter
- 2. Ss-CPA Application
- 3. Ownership Affidavit
- 4. Legal Description
- 5. Property Deed & Tax Records
- 6. Florida Department of State, Division of Corporations Information
- 7. Directions to Site
- 8. Neighborhood Workshop Materials
- 9. Justification Report
- 10. Map Set



# APPLICATION—CITY PLAN BOARD Planning & Development Services

OFFICE USE ONLY		
Petition No		
1 <sup>st</sup> Step Mtg Date:	EZ Fee: \$	
Tax Map No Receipt No		
Account No. 001-670-6710-3401 [ ]		
Account No. 001-670-6710-1124 (Enterprise Zone) [ ]		
Account No. 001-670-6710-1125 (Enterprise Zone Credit [ ]		

Owner(s) of Record (please print)
Name: Hodge Investments, Ltd.
Address: 1303 SE 59th Street
Ocala, FL 34480
Phone: (352) 376-2692 Fax:
(Additional owners may be listed at end of applic.)

Applicant(s)/Agent(s), if different			
Name: Causseaux, Hewett, & Walpole, Inc.			
Address: 6011 NW 1st Place			
Gainesville, FL 32607			
Phone: (352) 331-19	76 Fax: (352) 331-2476		

**Note:** It is recommended that anyone intending to file a petition for amendments to the future land use map or zoning map atlas, meet with the Department of Community Development prior to filing the petition in order to discuss the proposed amendment and petition process. Failure to answer all questions will result in the application being returned to the applicant.

application being returned to the applicant.		
REQUEST		
Check applicable request(s) below:		
Future Land Use Map [X] Zoning Map [ ] Master Flood Control Map [ ]		
Present designation: RM	Present designation:	Other [ ] Specify:
Requested designation: MUL	Requested designation:	

INFORMATION ON PROPERTY		
1. Street address:	515 NW 13th Terrace (Alachua County Property Appraiser Information)	
2. Map no(s):		
3. Tax parcel no(s): 15239-000-000		
4. Size of property:	0.25 acre(s)	

All requests for a land use or zoning change for property of less than 3 acres are encouraged to submit a market analysis or assessment, at a minimum, justifying the need for the use and the population to be served. All proposals for property of 3 acres or more **must** be accompanied by a market analysis report.

## **Certified Cashier's Receipt:**

Phone: 352-334-5022

- 5. Legal description (attach as separate document, using the following guidelines):
  - a. Submit on 8 ½ x 11 in. sheet of paper, separate from any other information.
  - b. May not be included as part of a Purchase Agreement, Contract for Sale, Lease Agreement, Transfer of Title, Warranty Deed, Notice of Ad Valorem Taxes, Print-outs from Property Appraiser's Office, etc.
  - c. Must correctly describe the property being submitted for the petition.
  - d. Must fully describe directions, distances and angles. Examples are: North 20 deg. West 340 feet (not abbreviated as N 20 deg. W 340'); Right-of-Way (not abbreviated as R/W); Plat Book (not abbreviated as PB); Official Records Book 1, page 32 (not abbreviated as OR 1/32); Section 1, Township 9 South, Range 20 East (not abbreviated as S1-T9S-R20E).
    - 6. **INFORMATION CONCERNING ALL REQUESTS FOR LAND USE AND/OR ZONING CHANGES (NOTE:** All development associated with rezonings and/or land use changes must meet adopted level of service standards and is subject to applicable concurrency requirements.)

A.	What are the existing surround	ding land uses?
	North	
	Residential Medium (RM) &	Mixed-Use Low (MUL)
	South	
	Mixed-Use Low (MUL) & U	rban Mixed-Use 1 (UMU-1)
	East	
	Mixed-Use Low (MUL)	
	West	
	Residential Medium (RM)	
В.		vacant buildings within ½ mile of the site that have the for your intended use of this site?
	NO	YES X If yes, please explain why the other properties cannot accommodate the proposed use?
	See Justification Report for e	xplanation

110800D

re	esidential, what are the impacts	of the proposed	I use of the property on the following:
	Residential streets		
	See Justification Report		
	Noise and lighting		
	See Justification Report		
D.	± ±	ys, floodplains,	mpacted by any creeks, lakes, wetlands or other environmental factors or by
	NO X	YES	(If yes, please explain below)
E.	Does this request involve eith	her or both of th	ne following?
	a. Property in a historic dis	strict or property	y containing historic structures?
	NO X	YES	
	b. Property with archaeolo	gical resources	deemed significant by the State?
	NO X	YES	
F.			the type of development pattern you in the impact of the proposed change or
	Redevelopment X		Urban Infill X
	Activity Center Strip Commercial		Urban Fringe Traditional Neighborhood

C. If the request involves nonresidential development adjacent to existing or future

G.

H.

I.

NO \_\_\_\_

Explanation of how the proposed development will contribute to the community.
Please see Justification Report
What are the potential long-term economic benefits (wages, jobs & tax base)?
Please see Justification Report
What impact will the proposed change have on level of service standards?
Roadways
Please see Justification Report for public facilities analysis
Recreation
Please see Justification Report for public facilities analysis
Water and Wastewater
Please see Justification Report for public facilities analysis
Solid Waste
Please see Justification Report for public facilities analysis
Mass Transit
Please see Justification Report for public facilities analysis
Is the location of the proposed site accessible by transit, bikeways or pedestriar facilities?

YES X (please explain)

Please see the Justification Report for additional explanation

#### **CERTIFICATION**

The undersigned has read the above application and is familiar with the information submitted. It is agreed and understood that the undersigned will be held responsible for its accuracy. The undersigned hereby attests to the fact that the parcel number(s) and legal description(s) shown in questions 3 and 5 is/are the true and proper identification of the area for which the petition is being submitted. Signatures of all owners or their agent are required on this form. Signatures by other than the owner(s) will be accepted only with notarized proof of authorization by the owner(s).

Owner of Record	Owner of Record
Name:	Name:
Address:	Address:
Phone: Fax:	Phone: Fax:
Signature:	Signature:
Owner of Record	Owner of Record
Name:	Name:
Address:	Address:
Phone: Fax:	Phone: Fax:
Signature:	Signature:
	Gwy Defulus  Owner/Agent Signature
	/ - 12 - 28/2
STATE OF FLORDIA COUNTY OF Alachua	Date
Sworn to and subscribed before me this  Deden Dach  Notary Public State of Florida Kelly Jones Bishop My Commission EE057502 Expires 02/04/2015  Personally Known  OR Produced Ident	day of January 2012 by (Name)  Velly bus Bisher
•	Signature – Notary Public  ification (Type)

- 1. Cover Letter
- 2. Ss-CPA Application
- 3. Ownership Affidavit
- 4. Legal Description
- 5. Property Deed & Tax Records
- 6. Florida Department of State, Division of Corporations Information
- 7. Directions to Site
- 8. Neighborhood Workshop Materials
- 9. Justification Report
- 10. Map Set

# **AFFIDAVIT**

Hodge Investments, Ltd.				
Owner(s)		Арр	lication Number	
Causseaux, Hewett, & Walpole,	Inc.			
Appointed Agent(s)				
15238-000-000, 15238-001-000 15240-000-000	, 15239-000-000, and	6	10	20
Parcel Number(s)		Section	Township	Range
Comprehensive Plan Amendme Development Plan Approval	nt, Rezoning, Special Are	ea Plan Map	Amendment,	and
Type of Request	•			
I (we), the property owner(s) of the subject	property, being duly sworn, depo	se and say the fo	llowing:	
1. That I am (we are) the owner(s) an	d record title holder(s) of the prop	perty described in	n the attached legal	description;
<ol> <li>That this property constitutes the property Commissioners;</li> </ol>	property for which the above note	d land use reque	st is being made to	the City of
<ol> <li>That I (we), the undersigned, have any agreement(s), and other docum aforementioned land use request;</li> </ol>	appointed, and do appoint, the ab nents necessary to effectuate such	ove noted perso agreement(s) in 1	n(s) as my (our) ag he process of purs	ent(s) to execute uing the
4. That this affidavit has been execute subject request;	ed to induce the City of Gainesvill	e City Commissi	oners to consider a	and act on the
5. That I (we), the undersigned author	rity, hereby certify that the forego	ing statements ar	e true and correct.	
Owner (Signature)	Owner (S	ionature)		
STATE OF FLORIDA	2	,	- TING LOH	D.W.
COUNTY OF ALACHUA	SWORN AND SUBSCRIBE OF Churay, 2		= THIS <u> \alpha\ -</u>	DAY
	By Kenneth H	ah o		
Notary Public State of Florida Kelly Jones Bishop	WHO IS/ARE PERSONALL	Y KNOWN TO	 ME OR HAS/H/	<b>1</b> \/E
My Commission EE057502 Expires 02/04/2015	PRODUCED	- 1410111110	WISORTIAOITIA	\VL
~~~~~~	500 O MARKOCK MARKOCKA	DENTIFICATIO	 N) AS IDENITIF	ICATION
(SEAL ABOVE)			,	
Kelly Lues B	ishop EE	0575	<b>5</b> 2	
Name of Notary typed, printed or stam	ped / Commis	sion Number		

- 1. Cover Letter
- 2. Ss-CPA Application
- 3. Ownership Affidavit
- 4. Legal Description
- 5. Property Deed & Tax Records
- 6. Florida Department of State, Division of Corporations Information
- 7. Directions to Site
- 8. Neighborhood Workshop Materials
- 9. Justification Report
- 10. Map Set

## **LEGAL DESCRIPTION**

Section thirty five (35), Township nine (9) South, Range seventeen (17) East, Alachua County, Florida.

Also:

That part of the South Quarter (S1/4) of Section twenty six (26), lying East of State Road No. 235, all in Township nine (9) South, Range seventeen (17) East, Alachua County, Florida.

Less the following tract of land:

A tract of land situated in Section 35, Township 9 South, Range 17 East, Alachua County, Florida, said tract of land being more particularly described as follows: Commence at the Southwest corner of Section 35, Township 9 South, Range 17 East, and run North 02 degrees 59 minutes 20 seconds East, along the West line of said Section 35, 50.00 feet to the northerly right of way line of S.R. No. 26 and the point of beginning; thence continue North 02 degrees 59 minutes 20 seconds East, along the West line of said Section 35, 4005.51 feet; thence run South 86 degrees 20 minutes 01 seconds East, 2639.38 feet, thence run South 03 degrees 07 minutes 15 seconds West, 1343.61 feet; thence run South 86 degrees 30 minutes 47 seconds East, 2536.25 feet; thence run South 03 degrees 15 minutes 11 seconds West, 2623.45 feet to the northerly right of way line of said S.R. No. 26; thence run North 86 degrees 50 minutes 49 seconds West along the northerly right of way line of said S.R. No. 26, 5160.19 feet to the point of beginning; said tract of land containing 394.541 acres, more or less.

- 1. Cover Letter
- 2. Ss-CPA Application
- 3. Ownership Affidavit
- 4. Legal Description
- 5. Property Deed & Tax Records
- 6. Florida Department of State, Division of Corporations Information
- 7. Directions to Site
- 8. Neighborhood Workshop Materials
- 9. Justification Report
- 10. Map Set

Prepared by: ticorge F. Tubb 2700R'NW 43rd St.

CLERY'S CHROUIT COUNTY COURT ALACHEA COUNTY, FL.

OL "IGE CANGED

93 DEC -4 AH 10: 57

# WARRANTY DEED

Tax parcel # see below

أو This deed, made this

Doc. St. Amt. \$ 0.70

J.K. Buddy' Irby, Clerk of Circuit Court

Alachua County - By Janet Pallin

day of December 1995, between

ANNE GOCEK HODGE a/k/a ANNE G. HODGE, a/k/a ANNE HODGE a/k/a ANNIE HODGE, single

whose post office address is: 1710 NW 23rd St, Gainesville, FL 32605

, grantor\*, and

10.50

HODGE INVESTMENTS, LTD. a Florida Limited Parinership whose post office address is 1710 NW 23rd St CANESUME FL 30605 , grantee\*,

WITNESSETH. That said grantor, for and in consideration of Ten (\$10.00) Dollars, and other good and valuable considerations to said grantor in hand paid by said grantee, the receipt whereof is hereby acknowledged, grants, sells, and conveys to the said grantee the following described land, situate, lying and being in ALACHUA county. Florida. to-wit:

Parcel 1

1 09945-003-000 Lot Three (3) HAWTHORNE HEIGHTS, a subdivision as per plat thereof recorded in Plat Book "E", page 247 of the Public Records of Alachua County, Florida.

06797-004-000 Parcel 2

Lot Four (4) ROBBINSWOOD, a subdivision as per plat thereof recorded in Plat Book "E", page 69 of the Public Records of Alachua County, Florida.

15239-000-000

Lots 3 and 4, Block G of WESTFIELD, a subdivision as per plat thereof in Plat Book "A", page 67 of the Public Records of Alachua County, Florida.

15240-000-000 Parcel 4

Grantor's 53% interest in Lots 5 and 6, Block G of WESTFIELD; a subdivision as per plat thereof in Plat Book "A", page 67 of the Public Records of Alachua County, Florida ...

01919-001-000

A 53% interest of Grantor's 1/3 interest in the parcel described at Exhibit "A" (said exhibit being the property described in Official Records Book 931, page 497, of the Public Records of Alachua County, Florida)
6 08723-001-000

Lot 12 and South 1/2 of Lot 11, Block M of OAK PARK, a subdivision as per plat thereof in Plat Book "A", page 176, of the Public Records of Alachua County, Florida less R/W/(subject to lease)

08723-000-000 Parcel 7

Grantor's 60% interest in Lot 10 and North 1/2 of Lot 11, Block M of OAK PARK, a / subdivision as per plat thereof in Plat Book "A", page 176, of the Public Records of Alachua County, Florida less R/W NW 13th Street, together with South 30 feet of closed street adjacent AND LESS North 6 feet of South 30 feet of closed street adjacent. (subject to lease)

SUBJECT TO easements and restrictions and other interests of record and taxes for 1995.

1368220

쌺2040 PG0056

does hereby bind grantor and grantor's heirs, successors, and assigns to warrant and forever defend the title to the property to the grantee above named and grantee's heirs, successors, and assigns, against every person lawfully claiming the property, or any part thereof, by, through, or under the grantor, but not otherwise.

"grantor" and "grantee" are used for singular or plural, as context requires.

IN WITNESS WHEREOF. Grantor has hereunto set grantor's hand and seal the day and year first above written.

Signed scaled & delivered in our presence:

M

GRUNDS F. TUSO

MINE G. HODGE

CRUMOS F. 1

Danca Thomas

Donna Thomas

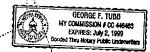
State of Florida, County of Alachua

The foregoing instrument was acknowledged before me this day of December, 1995 by ANNE G. HODGE a/k/a ANNE HODGE a/k/a ANNE HODGE who is personally known to me or who has produced as identification.

 $\sim$ 

My commission expires:

EXHIBIT "A"



Section thirty five (35), Toynthip nine (9) South, Range seventeen (17) East, Alachua County, Florida.

Also:

That part of the South Quarter (\$1/4) of Section twenty six (26), lying East of State Road No. 235, all in Township nine (9) South, Range seventsen (17) East, Alachua County, Plorida.


Less the following tract of land:

A tract of land situated in Section 35, Township 9 South, Range 17 East, Alachua County, Florida, said tract of land being more particularly described as follows: Commence at the Southwest corner of Section 35, Township 9 South, Range 17 East, and run North 02 degrees 59 minutes 20 seconds East, along the West line of said Section 35, 50.00 fest to the northerly right of way line of 5.R. No. 26 and the point of beginning; thence continue North 02 degrees 59 minutes 20 seconds East, along the West line of said Section 35, 4005.51 feet; thence run South 96 degrees 20 minutes 01 second East, 2639.39 feet; thence run South 93 degrees 07 minutes 15 seconds West, 1343.61 feet; thence run South 86 degrees 30 minutes 47 seconds East 2536.25 feet; thence run South 86 degrees 15 minutes 11 seconds West, 2623.45 feet to the northerly right of way line of said S.R. No. 26; thence run North 86 degrees 50 minutes 49 seconds West along the northerly right of way line of said S.R. No. 26, 5160.19 feet to the point of beginning; said tract of land containing 394.541 acres, more of less.



Tax Record

Alachua County Tax Collector 12 SE 1st Street Gainesville, FL 32601















## Details

#### **Tax Record**

» Print View Legal Desc. Property Appr. -> Payment History Print Tax Bill **Shopping Cart** 

Alachua County

TAX COLLECTOR

#### Searches

#### **Account Number**

Owner Name Mailing Address

#### Site Functions

County Login Welcome

#### Tax Search

**Business Tax** Contact Us Online Help **Property Appraiser** Home

Last Update: 12/5/2011 3:24:23 PM EST

#### Ad Valorem Taxes and Non-Ad Valorem Assessments

The information contained herein does not constitute a title search and should not be relied on as such.

Account Number	Tax Type	Tax Year
15239-000-000	REAL ESTATE	2011
Mailing Address	Physical Address	
HODGE INVESTMENTS LTD	515 NW 13TH TER	
PO BOX 358402 GAINESVILLE FL 32635	CEO Number	
GAINESVILLE I E 32033	GEO Number	
	06-10-20-15239000000	

Exempt Amount	Taxable Value
See Below	See Below

**Exemption Detail** NO EXEMPTIONS

Millage Code 3600

**Escrow Code** 

**Legal Description** 515 NW 13TH TER WESTFIELD PB A-67 LOTS 3 4 BK G OR 2040/ 0056

	Ad Va	lorem Taxes			
Taxing Authority	Rate	Assessed Value	Exemption Amount	Taxable Value	Amount
BOARD OF COUNTY COMMISSIONERS					
CNTY GENERAL	8.5956	184,000	0	\$184,000	\$1,581.59
CNTY DEBT LL	0.2500	184,000	0	\$184,000	\$46.00
ALACHUA CNTY LIBRARY DISTRICT					
LIBRARY GENERAL	1.3638	184,000	0	\$184,000	\$250.94
LIBRARY BONDS	0.1152	184,000	0	\$184,000	\$21.20
SCHOOL BOARD OF ALACHUA COUNTY					
SCHL GENERAL	5.4540	184,000	0	\$184,000	\$1,003.54
SCHL DISCRNRY & CN	0.7480	184,000	0	\$184,000	\$137.63
SCHL BOND 5	0.3900	184,000	0	\$184,000	\$71.76
SCHOOL VOTED	1.0000	184,000	0	\$184,000	\$184.00
SCHL CAP27 PROJECT	1.5000	184,000	0	\$184,000	\$276.00
ST JOHNS RIVER WATER MGT DISTR	0.3313	184,000	0	\$184,000	\$60.96
CITY OF GAINESVILLE	4.2544	184,000	0	\$184,000	\$782.81

Total Willage	24.0023	Total Taxes	\$4,410.43
	Non-Ad Valorem As	sessments	

	71011714 741010111710000111	onto .
Code	Levying Authority	Amount
R710	SOLID WASTE MANAGEMENT	\$35.56
T360	GAINESVILLE FIRE ASSESSMENT	\$193.07

Total Assessments	\$228.63
Taxes & Assessments	\$4,645.06

If Paid By	Amount Due
	\$0.00

Date Paid	Transaction	Receipt	Year	Amount Paid
11/30/2011	PAYMENT	3020183.0002	2011	\$4,459.26

	Prior Year Taxes Due
NO DELINQUENT TAXES	

Print | << First < Previous Next > Last >>

Legal Disclaimer / Privacy Statement



- 1. Cover Letter
- 2. Ss-CPA Application
- 3. Ownership Affidavit
- 4. Legal Description
- 5. Property Deed & Tax Records
- 6. Florida Department of State, Division of Corporations Information
- 7. Directions to Site
- 8. Neighborhood Workshop Materials
- 9. Justification Report
- 10. Map Set

# **Detail by Entity Name**

## Florida Limited Partnership

HODGE INVESTMENTS, LTD.

## Filing Information

 Document Number
 A95000001535

 FEI/EIN Number
 593341686

 Date Filed
 10/12/1995

State FL Status ACTIVE

Last Event CONTRIBUTION CHANGE

Event Date Filed 03/19/1996 Event Effective Date NONE

## **Principal Address**

1303 SE 59TH ST OCALA FL 34480

Changed 02/18/2004

## Mailing Address

1303 SE 59TH ST OCALA FL 34480

Changed 02/18/2004

# **Registered Agent Name & Address**

HODGE, KENNETH J 1303 SE 59TH ST. OCALA FL 34486 US

Name Changed: 01/26/2005 Address Changed: 01/26/2005

#### **General Partner Detail**

#### Name & Address

Document Number P95000076114

HODGE FAMILY PROPERTY MANAGEMENT INC. 1303 SE 59TH ST

OCALA FL 34480

#### **Annual Reports**

1 of 2 12/5/2011 10:47 AM

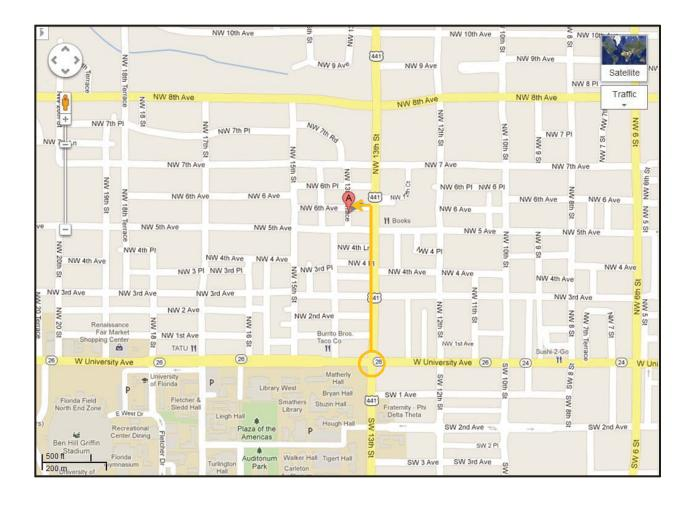
Report Year Filed Date			
2009 03/30/2009			
2010 01/26/2010			
2011 01/11/2011			
Document Images			
01/11/2011 ANNUAL REPORT	View image in PDF format		
01/26/2010 ANNUAL REPORT	View image in PDF format		
03/30/2009 ANNUAL REPORT	View image in PDF format		
02/05/2008 ANNUAL REPORT	View image in PDF format		
02/28/2007 ANNUAL REPORT	View image in PDF format		
02/03/2006 ANNUAL REPORT	View image in PDF format		
01/26/2005 ANNUAL REPORT	View image in PDF format		
02/18/2004 ANNUAL REPORT	View image in PDF format		
01/07/2003 ANNUAL REPORT	View image in PDF format		
03/11/2002 ANNUAL REPORT	View image in PDF format		
01/17/2001 ANNUAL REPORT	View image in PDF format		
01/14/2000 ANNUAL REPORT	View image in PDF format		
10/15/1998 ANNUAL REPORT	View image in PDF format		
09/09/1997 ANNUAL REPORT	View image in PDF format		
10/14/1996 ANNUAL REPORT	View image in PDF format		
10/12/1995 DOCUMENTS PRIOR TO 1997	View image in PDF format		
Note: This is not official record. See documents	s if question or conflict.		
Previous on List Next on List Return	n To List		Entity Name Search
Events No Name History			Submit
<u>Home</u>   <u>Contact us</u>	Copyright © and Privacy Policies		
	State of Florida, Department of Stat	<del>-</del>	

2 of 2

- 1. Cover Letter
- 2. Ss-CPA Application
- 3. Ownership Affidavit
- 4. Legal Description
- 5. Property Deed & Tax Records
- 6. Florida Department of State, Division of Corporations Information
- 7. Directions to Site
- 8. Neighborhood Workshop Materials
- 9. Justification Report
- 10. Map Set

# **Directions to Site:**

From the intersection of W. University Avenue and NW 13<sup>th</sup> Street, head north approximately ¼ mile and turn left onto NW 6<sup>th</sup> Avenue. The site is on your left.



- 1. Cover Letter
- 2. Ss-CPA Application
- 3. Ownership Affidavit
- 4. Legal Description
- 5. Property Deed & Tax Records
- 6. Florida Department of State, Division of Corporations Information
- 7. Directions to Site
- 8. Neighborhood Workshop Materials
- 9. Justification Report
- 10. Map Set

#### **PUBLIC NOTICE**

A Neighborhood Workshop will be held to discuss a proposed Small-scale Comprehensive Plan Amendment, Rezoning, and Special Area Plan (SAP) Amendment on a ±0.25-acre site located at Alachua County Tax Parcel 15239-000-000. The proposed changes will amend the Future Land Use category from Residential-Medium (RM) to Mixed-Use Low (MUL), the Zoning district from Residential Multi-Family 8 (RMF-8) to Mixed-Use 1 (MU1), and the College Park SAP building type from Type III to Type I.

This is not a public hearing. The workshop's purpose is to inform neighboring property owners of the proposal's nature and to seek their comments.

The workshop is Tuesday, December 20, 2011 at 6:00 p.m. at The Holiday Inn University Center, Gator Boardroom, 1250 W. University Avenue, Gainesville, FL 32601.

#### Contact:

Gerry Dedenbach, AICP, LEED® AP **Phone Number:** (352) 331-1976

# Astronomers find biggest black holes yet

One of these newly surveyed monsters weighs as much as 21 hillion suns

#### By Dennis Overbye The New York Times

Don't get too close.

Astronomers are reporting that they have taken the measure of the biggest, baddest black holes yet found in the universe, abyssal yawns 10 times the size of our solar system into which billions of suns

yawin a to the system into which billions of suns have vanished like a guilty thought. Such holes, they say, might be the gravitational cornerstones of galaxies and clues to the fates of violent quasars, the almost supernaturally powerful explosions in the hearts of young galaxies that dominated the early years of the winters.

dominated the case y y universe.
One of these newly surveyed monaters, which weighs as much as 21 billion auns, is in an egg-shaped swift of start a lenown as NGC 4889, the brightest galaxy in a sprawling cloud of thousands of galaxies about 336 million light-years away in the Coma constellation.

Coma constellation.

The other black hole, a graveyard for the equivalent of 9.7 billion suns, more or less, lurks in the center of NGC 3842, a galaxy that anchors another cluster known as Abell 1367, 331 million light-years away in Leo.


1367, 334 Dission or Leo.

"These are the most massive reliably measured black holes ever, said Nicholas J. McConnell, a graduate student at the University California, Berkeley, in an email, referring to the new observations. These results are more than just cool and record-setting. Observations with the Hubble Space Telescope have shown that such monst black holes seem to inhabit the centers of all galaxies — the bigger the galaxy, the bigger the black hole. Researchers and that the new work could abed light on the role these black hole plack hole with the galaxy M87, a member of the Virgo culture ones \$4 million Virgo culture ones \$4 million should be placed by the plack hole weighted in at a mere 6.3 billion solar manner.

hole weighed in at a mere 6.3 billion solar masses.
The new black holes, however, were even larger than astronomers had predicted based on the earlier measurements, suggesting that there is something special about how the most massive galaxies are built.

"Measurements of these massive black holes will help us understand

black holes will help us under how their host galaxies were assembled, and how the holes



This image provided by the Gemini Observatory via the Journal Nature shows an artist's conception of stars moving in the central regions of a glant elliptical galaxy that harbors a supermassive black hole.

achieved such monstrous mass," McConnell said. McConnell and his thesis adviser,

McConneil sain. McConneil sain

published online Wednesday.

Martin Rees, a cosmologist at
Cambridge University, called the
new work "an incremental step,"
noting that the study of these
monsters has been a part of his life
for a long time.

"It's good to learn about even
bigger one," he said.

bigger ones," he said.

Black holes, regions of space where gravity is so intense that not even light can escape from it, are

among the weirdest of the predictions of Albert Einstein's curved-space theory of gravity — general relativity — so weird that Einstein himself did not believe it. He once wrote to a firend that there ought to be a law of nature forbidding such a thing.

But he was wrong. And some of his successors, like Rees and a colleague at Cambridge, Stephen Hawking, have spent their careers studying the implications for physics of objects that can wrap spacetime around themselves like a

nagician's cloak and disappear. Such is the fate, astronomers agree, of some massive stars once they run out of fuel and collapse upon themselves. Indeed the galaxy is littered with stellar-mass black holes detectable by the X-rays spit by doomed matter swirling around them like water in a drain. And there seem to be giant ones in the heart of every galaxy.

#### Attorneys: Husband should not have left kids with mentally ill wife

left kids with mentally ill wife

TAMPA—Attorneys for a Florida woman accused of killing her two teenage children say her ex-husband was negligent to leave them in the mentally ill woman's care.

In a Monday court filing, The Tampa Tribune reported that attorneys for 50-year-old Julie Schenecker say Col. Parker Schenecker had a responsibility to his wife and children to make sure she received proper care. The husband had been deployed overseas with the Army in January earlier this year.

That's when authorities say Julie Schenecker fatully shot their 16-year-old daughter, Calyx, and Jayear-old son, Beau, in their Tampa home.

Schenecker's attorneys have previously indicated they would use an insanity defense. She faces two counts of first-degree murder, and prosecutors are seeking the death penalty.

#### Senate president to join Gov. Scott on a trade mission to Israel

on a trade mission to Israel
TALIAHASSEE — Senate President Mike Haridopolos will be joining Gov. Rick Scott on a week-long
trade mission to Israel.
Both Haridopolos and his wife, Dr. Stephanie
Haridopolos, are joining Scott and first lady Ann
Scott on the trip to Tel Aziv and Jerusalem. Democratic state Sen. Maria Sacho Toleraly Beach is also
joining the group of nearly 50 on the trip. They leave
Thursday.

#### Report: Woman tried to sell her 8-month-old son for \$7,000

8-month-old son for \$7,000

MIAMI — Authorities say a South Florida woman tried to sell her infant son for \$7,000.

The Florida Department of Law Enforcement reported that 30-year-old Keina Quala Bosque was arrested at her Opa-Locka apartment Sunday. The Monroe County Sheriff's Office had learned the previous night that Bosque had arranged to sell the S-month old boy. An undercover FDLE agent went to a pre-arranged meeting in Hialeah, but authorities asy Bosque didn't show up. Investigators, however, say they already had enough evidence for an arrest. Bosque was charged with adoption violation. She was being held at the Miami-Dade jail on \$5,000 bail. Jail records didn't say if she had an attorney.

— Compiled from The Associated Press

# Gilchrist man. 28. arrested in meth case

By Karen Voyles



By Karen Voyles
Staffwriter
A Gilchriet County man on probation for cultivating
marijuana was picked up over the weekend on
suspicion of operating a methamphetamine laboratory.
Christopher John Goldthorpe II, 28,
of rural Gilchriat County, was a rested
late Friday when Gilchriat County
Sheriff's Office deputies served a
search warrant at his home.
Investigator Edwin Jenkins said the
items taken during the search included
a 22-calibre pitol, ingredients to
manufacture methamphetamine as
well as methamphetamine, several knives and other
homemade weapons, ammunition and drug paraGoldthorpe was charged with possession of
methamphetamine, possession of a frearm by a
convicted felon, drug possession, possession of drug
paraphernalia and violation of felony drug probation.
According to the Florida Department of Corrections, in September 2010, Goldthorpe was sentenced
to two years of probation for growing 99 marijuana
plants.
Goldthorpe was being held at the Gilchrist County

plants.
Goldthorpe was being held at the Gilchrist County jail on Monday.

# Gov. Scott goes slowly on more changes to pension

TALLAHASSEE — Heading into a

TALLAHASSEE—Heading into crucial election year, Gov. Rickl Scott won't be pushing any further changes to the state's massive \$100 billion-plus pension plan. Scott is releasing his budget proposal for 2012 later this week and the governor will ask for a small amount of tax cuts, enough money to avoid potential cuts to a knools and higher health insurance premiums for state workers. While he has not

said much about it so far, Scott has said it will be a "tight budget" given a neary \$2 billion shortfall. "We should all expect our government to be efficient, so I'we asked all our agencies to tighten their belts just like all I'loridians have," Scott said. But emails obtained by The Associated Press show that while Scott wants more changes to the state pension plan, he and his staff agreed to wait until 2013 before pursuing them.

That's a remarkable turnaround from earlier this year when Scott pushed for extensive changes to the Florida Retirement System that covers roughly 900,000 current and other public employees. Brian Burgess, a spokesman for Scott, said Monday that the governor remains committed to making the pension plan "fiscally sound" and looking for a "path forward on pension reform."

# **FORUM:** Economic development was stressed

Continued from 1B

most are opponents.

Poe has said he stands by his vote in favor of the deal, while Skop has

in favor of the deal, while Skop has expressed regret for voting for it when it came before the Florida Public Service Commission, where he was a commissioner until 2010. After an audience question on candidates running just on that issue, Poe shot back at Skop, saying, "It takes somebody that understands every aspect of that commity and is not focused and obsessed with one thing that has already been done."

with one thing that has already be done."
The other candidates, including Dejeon Cain, James Ingle, Donna Lutz, Darlene Pifalo, Richard Selveh and Mark Venzlee, expressed doubt and frustration about the biomass plant, particularly because

of the rate impacts.
The utility has said the deal will initially add \$10.56 to the monthly bills of average residential ratepay-

Ingle, an electrician, also contin-Ingle, an electrician, also continued his platform push to have more city government projects done by local companies. That would mean local jobs, which he said are sorely meeded, pointing to a recent Census Bureau report ranking Gainesville as the fifth-worst city for income disparity in the country. "Every other problem this city faces starts with that." Ingle said.

Pifalo, a real estate agent, said the city's "unbelievable" property

regulations should be curtailed, saying businesses should instead be offered tax incentives to locate here instead of red tape.
"I don't have a college degree. I just have common sense," Pifalo said. "I

"I don't have a college degree. I just have common sense, "Pitfal said." I want to see regulations slow down. I want to see regulations slow down. I want to sek hard questions of (eity) staff," who she said are "running away with time; that they shouldn't be running away want. American Accountability Alliance, a nonprofit known as the 4As, did not offer an endorsement in the at-large race because no candidate received more than 50 percent of the vote. That could very well happen again in the real election on Jan. 31, meaning a runoff would take place between the top two vote-getters. In the three-way District I race, however, the 4As came to a consensus, endorsing Armando Grundy for the seat.

aus, endorsing Armando Grundy for the seat.
Grundy, a Wal-Mart employee and the only candidate who is a duespaying 4As member, touted his experience pushing for extended city bus service in Gaineaville as well as his relationship with current District I Commissioner Scherwin Henry, who has endorsed him.
"This race is about District I moving forward, and clearly three is only one candidate who understands where we are right now," Grundy said in his opening statement.

Economic development in the district, which encompasses mo

east Gainesville, was key for all

east conficiently, was key for an three candidates.

Yvonne Hinson-Rawls, a retired educator who was born in the district before moving to New York and Miami for work, said she wants

district before moving to New York and Minmi for work, said she wants the east side to harness the energy coming from the University of Florida's push for a so-called innovation economy and transform the city into an epicenter of "green technology."

"I'm thinking a Hewlett-Packard. The thinking a Microsoft. I'm thinking a Herosoft. I'm thinking a present echnology," and such as the said of the said

done?" he said.

Washington also criticized his two
opponents for not opposing the
biomass plant, prompting Grundy to
say he does indeed oppose it.
Still, Washington vowed to stop
the deal if elected, although he
would need the support of three
colleagues on the commission.

Contact Chad Smith at 338-3104 or chad.smith@gvillesun.com.







#### PUBLIC NOTICE

A Neighborhood Workshop will be held to discuss a proposed Small-scale Comprehensive Plan Amendment, Rezoning, and Special Area Plan (SAP) Amendment on a ±0.25-acre site located at Alachua County Tax Parcel 15239-000-000. The proposed changes will amend the Future Land Use category from Residential-Medium (RM) to Mixed-Use Low (MUL), the Zoning district from Residential Multi-Family 8 (RMF-8) to Mixed-Use 1 (MU1), and the SAP building type from Type III to Type I.

This is not a public hearing. The workshop's purpose is to inform neighboring property owners of the proposal's nature and to seek their comments.

The workshop is Tuesday, December 20, 2011 at 6:00 p.m. at The Holiday Inn University Center, Gator Room, 1250 W. University Avenue, Gainesville, FL 32601.

Contact: Gerry Dedenbach, AICP, LEED® AP Phone Number: (352) 331-1976



# **MAILING LABEL APPLICATION**

# For Neighborhood Workshop

Mailing Address: City of Gainesville, Station 12

**Planning and Development Services** 

P.O. Box 490

Gainesville, FL 32602-0490

Phone: 352-334-5023 Fax: 352-334-3259

Physical Address: 306 NE 6<sup>th</sup> Avenue

Thomas Center Building B, Room 158

Today's Date: Location Map Provided ☑				
ax Parcel Number:15238, 15238-001, 15239, &15240				
roperty Address: 3001 NW 13th Street				
roject Name: Hodge Property on US 441 and NW 5th Avenue				
Project Description: Comprehensive Plan Amendment, Rezoning, and Special Use Permit (SUP)				
irst Step Meeting Date/ Planner: To Be Determined (See Ralph Hilliard)				
ircle One: Owner Agent				
pplicant: Craig Brashier, AICP Signature:				
Paytime Phone No.: (352) 331-1976 Fax No.: (352) 331-2476				
n incomplete application will not be processed and will be returned to you. pplications may take up to five business days to be processed.				
Office Use Only				
Due Date:/				

#### **EXHIBIT B-1** 110800D

Neighborhood Workshop Notice

14848-113-000 Hodge Properties 1460 NORTHWEST 3RD PLACE LLC 19 OCEAN DUNE CIRCLE PALM COAST, FL 32137

Neighborhood Workshop Notice

14837-000-000 Hodge Properties ABC LIQUORS PO BOX 593688 ORLANDO, FL 32859

Neighborhood Workshop Notice

14848-307-000 Hodge Properties VERN A ALLEN 3327 LAKE PADGETT DR LAND O LAKES, FL 34639

Neighborhood Workshop Notice

14033-000-000 Hodge Properties BEAL & BOOTH & BUSIC & OSBORNE % JUDITH BOOTH 9560 SARASOTA DR KNOXVILLE, TN 37923

<u>Neighborhood Workshop Notice</u> 14848-301-000 Hodge Properties

BROWN & BROWN 2967 HAMPTON COVE WAY HAMPTON COVE, AL 35763

Neighborhood Workshop Notice

14031-000-000 Hodge Properties CAMPBELL & CAMPBELL 4 LLC 120 ROSEWOOD DR GUYTON, GA 31312

Neighborhood Workshop Notice

14838-010-305 Hodge Properties CHRISDAN LLC 2505 N DUNDEE ST TAMPA, FL 33629

Neighborhood Workshop Notice

14838-010-103 Hodge Properties CLERC-FAKHAR & FAKHAR W/H ET AL 325 NW 14TH ST #103 GAINESVILLE, FL 32603

Neighborhood Workshop Notice

15197-000-000 Hodge Properties KEVIN DALY 2300 NW 23RD ST GAINESVILLE, FL 32605

Neighborhood Workshop Notice

14848-202-000 Hodge Properties DAVILA & DAVILA ET AL 1440 NW 3RD PLACE #202 GAINESVILLE, FL 32603

<u>Neighborhood Workshop Notice</u> 14838-010-307 Hodge Properties

307 JACKSON SQUARE LLC 116 NORTH BELLEVUE AVE STE 300 LONGHORNE, PA 19047

Neighborhood Workshop Notice

14838-010-201 Hodge Properties ADAMEC & ADAMEC & ADAMEC 136 OCEANFOREST DR NORTH ATLANTIC BEACH, FL 32233

Neighborhood Workshop Notice

15245-001-000 Hodge Properties C B AMMERMAN 7805 NW 28TH PL #M223 GAINESVILLE, FL 32606

<u>Neighborhood Workshop Notice</u> 15245-000-000 Hodge Properties

DAVID M BEIGEL 4917 NW 37TH PL GAINESVILLE, FL 32606

Neighborhood Workshop Notice

14828-000-000 Hodge Properties LAP T BUI 3612 NW 18TH TER GAINESVILLE, FL 32605

Neighborhood Workshop Notice

14848-314-000 Hodge Properties CASEY & CASEY 6826 WATERBURY LANE MASON, OH 45040

<u>Neighborhood Workshop Notice</u> 14072-000-000 Hodge Properties CHURCHILL & TUNNAGE 450 NW 20TH AVE FT LAUDERDALE, FL 33311

Neighborhood Workshop Notice

15198-000-000 Hodge Properties COLLEGE PARK APTS OF GAINESVILLE 303 NW 17TH ST GAINESVILLE, FL 32603

Neighborhood Workshop Notice

14027-000-000 Hodge Properties DARBY & FARRELL & FARRELL ET AL 8913 NW 155TH PL ALACHUA, FL 32615

Neighborhood Workshop Notice

14091-000-000 Hodge Properties SNEAD Y DAVIS TRUSTEE 1560 LANCASTER TER # 1500 JACKSONVILLE, FL 32204

<u>Neighborhood Workshop Notice</u> 14848-214-000 Hodge Properties A TO Z ENTERPRISES LLC

6614 NW 50TH LN GAINESVILLE, FL 32653

Neighborhood Workshop Notice

14848-304-000 Hodge Properties SOHRAB AFSHARI 6104 SAN JOSE BLVD WEST JACKSONVILLE. FL 32217

Neighborhood Workshop Notice

15205-000-000 Hodge Properties FRANCIS M ARNAU III TRUSTEE 221 NEAL RD

COMMERCE, GA 30530

Neighborhood Workshop Notice

14848-207-000 Hodge Properties BROWN & BROWN 1440 NW 3RD PL UNIT 207 GAINESVILLE, FL 32603

Neighborhood Workshop Notice

14826-000-000 Hodge Properties GERALD L BUSH LIFE ESTATE 1311 NW 5TH AVE GAINESVILLE, FL 32603

Neighborhood Workshop Notice

14848-312-000 Hodge Properties CAROLE A CHAPMAN 12312 EQUINE LN WELLINGTON, FL 33414

Neighborhood Workshop Notice

14848-313-000 Hodge Properties CLIFORD CITRANO 8149 LOWBANK DR NAPLES, FL 34109

Neighborhood Workshop Notice

14838-010-302 Hodge Properties TINA JAMESON COX 5067 RIVER RD CAMILLA, GA 31730

Neighborhood Workshop Notice

14838-010-202 Hodge Properties JOHN PETER DASBURG 791 CRANDON BLVD UNIT 408 KEY BISCAYNE, FL 33149

Neighborhood Workshop Notice

14829-000-000 Hodge Properties DOBBIE & HALL ET UX 9224 NW 59TH LN GAINESVILLE, FL 32653

Neighborhood Workshop Notice 14848-213-000 Hodge Properties JAMES DUDASH 4303 SW 180TH ST NEWBERRY, FL 32669

Neighborhood Workshop Notice 15214-000-000 Hodge Properties VERA FLEMING HEIRS 1411 NW 7TH AVE GAINESVILLE, FL 32603

Neighborhood Workshop Notice
13913-000-000 Hodge Properties
GAINESVILLE FLA HOUSING CORP INC
1900 SE 4TH ST
GAINESVILLE, FL 32641

Neighborhood Workshop Notice 14848-101-000 Hodge Properties GARCIA LORENZO LLC 6527 CORAL WAY MIAMI, FL 33155

Neighborhood Workshop Notice 14833-000-000 Hodge Properties GATOR GRANDE LLC 220 N MAIN ST GAINESVILLE. FL 32601

Neighborhood Workshop Notice 14830-000-000 Hodge Properties GLIKES & GLIKES 66 FAIRFIELD LN CHESTER SPRINGS, PA 19425

Neighborhood Workshop Notice 15247-001-000 Hodge Properties HALABI & LEARY PO BOX 15532 GAINESVILLE, FL 32604

Neighborhood Workshop Notice 14838-010-208 Hodge Properties JACKSON SQUARE AT THE 1320 NW 3RD AVE #206 GAINESVILLE, FL 32603

Neighborhood Workshop Notice 14848-201-000 Hodge Properties THOMAS A JOINER 2504 DOUBLETREE CT ALBANY, GA 31721

<u>Neighborhood Workshop Notice</u> 15233-000-000 Hodge Properties JOHNNY M KELLY 2101 NW 142ND AVE GAINESVILLE, FL 32609 Neighborhood Workshop Notice 14848-211-000 Hodge Properties FILIUS LLC 5015 SE 7TH AVE OCALA, FL 34480

Neighborhood Workshop Notice 15207-000-000 Hodge Properties DAVID M FORRESTEL 1319 NW 7TH AVE GAINESVILLE, FL 32603

Neighborhood Workshop Notice 14022-000-000 Hodge Properties GAINESVILLE HISTORIC PARCELS 911 COMMERCE BLVD NORTH SARASOTA, FL 34243

<u>Neighborhood Workshop Notice</u> 15238-000-000 \*\*\*\* Hodge Properties GATE CENTRAL INC PO BOX 23627 SS #1445 JACKSONVILLE, FL 32241

Neighborhood Workshop Notice 14060-000-000 Hodge Properties GHETTO EAST 12TH PROPERTIES LLC PO BOX 12252 GAINESVILLE. FL 32604

Neighborhood Workshop Notice 14848-102-000 Hodge Properties OSCAR E GONZALEZ 6031 NW 37TH TER GAINESVILLE, FL 32653

Neighborhood Workshop Notice 15212-002-001 Hodge Properties JO ANNA G HALLMAN 3606 NW 61ST PL GAINESVILLE, FL 32653

Neighborhood Workshop Notice 14838-010-205 Hodge Properties SUSAN B JACOBSON 10166 AQUA VISTA WAY BOCA RATON, FL 33248

Neighborhood Workshop Notice 14848-115-000 Hodge Properties JURADO & MONAHAN 860 SE 15TH AVE DEERFIELD, FL 33441

Neighborhood Workshop Notice 14848-309-000 Hodge Properties KHOSRAVANI & KHOSRAVANI 318 GENIUS DR WINTER PARK, FL 32789 Neighborhood Workshop Notice
14092-000-000 Hodge Properties
FIRST UNION NATL BANK OF FLA
PO BOX 40062
ATTN: PATTI FRIEND
JACKSONVILLE, FL 32203

Neighborhood Workshop Notice 15212-001-000 Hodge Properties FORRESTEL & SELZO H/W 701 NW 15TH ST GAINESVILLE, FL 32603

Neighborhood Workshop Notice
14848-114-000 Hodge Properties
GARCIA & KRAUSE
500 182ND AVE EAST
REDINGTON SHORES, FL 33708

Neighborhood Workshop Notice 15227-001-000 Hodge Properties GATOR FAMILY LLC 2660 SCOTT MILL LN JACKSONVILLE, FL 32223

Neighborhood Workshop Notice 14848-311-000 Hodge Properties THOMAS JOSEPH GISPANSKI 3379 STERLING RIDGE CT LONGWOOD, FL 32779

Neighborhood Workshop Notice 14093-000-000 Hodge Properties PHILLIP S HAISLEY 2157 NW 9TH AVE GAINESVILLE, FL 32603

Neighborhood Workshop Notice 15239-000-000 \*\*\*\* Hodge Properties HODGE INVESTMENTS LTD PO BOX 358402 GAINESVILLE, FL 32635

Neighborhood Workshop Notice 14838-010-306 Hodge Properties BRUCE A JASINSKY 311 CENTRE ST FERNANDINA BEACH, FL 32034

Neighborhood Workshop Notice 14023-000-000 Hodge Properties R J KAROW 7008 SW 30TH WAY GAINESVILLE, FL 32608

<u>Neighborhood Workshop Notice</u> 14848-212-000 Hodge Properties PETER JOHN KIM 8612 SW 42ND PL GAINESVILLE, FL 32608

Neighborhood Workshop Notice

14838-010-102 Hodge Properties KING & PAINE W/H & PAINE ET AL 290 POINCIANA DR INDIAN HARBOR BEACH, FL 32937

Neighborhood Workshop Notice

15206-000-000 Hodge Properties BUM JOON KWAK 9218 SW 21ST AVE GAINESVILLE, FL 32608

Neighborhood Workshop Notice

15212-002-000 Hodge Properties MARIA L MARTINEZ 18205 SE 59TH ST MICANOPY, FL 32667

Neighborhood Workshop Notice

15216-000-000 Hodge Properties MARC J MCKNIGHT PO BOX 14786 GAINESVILLE, FL 32604

Neighborhood Workshop Notice

14838-010-203 Hodge Properties JOHN B MORROW PO BOX 1446 PANAMA CITY, FL 32402

Neighborhood Workshop Notice

14029-000-000 Hodge Properties OSPINA ENTERPRISES 407 NW 13TH ST GAINESVILLE, FL 32601

Neighborhood Workshop Notice

14838-010-104 Hodge Properties PENSCO TRUST COMPANY 560 MISSION ST FLOOR 13 SAN FRANCISCO, CA 94105

Neighborhood Workshop Notice

14838-010-101 Hodge Properties JAMES G POPIELINSKI 811 THE ESPLANADE #804 VENICE, FL 34285

Neighborhood Workshop Notice

14826-001-000 Hodge Properties ROBERTSON & ROBERTSON TRUSTEES 18203 NW 23RD PL NEWBERRY, FL 32669

Neighborhood Workshop Notice

14848-306-000 Hodge Properties SAVARDI & SAVARDI 1440 NW 3RD PL #306 GAINESVILLE, FL 32603 Neighborhood Workshop Notice 15227-000-000 Hodge Properties

15227-000-000 Hodge Propertie KIRKPATRICK LLC PO DRAWER K GAINESVILLE. FL 32602

Neighborhood Workshop Notice

15235-001-000 Hodge Properties J S LARSEN PO BOX 14287 GAINESVILLE, FL 32604

Neighborhood Workshop Notice

14825-000-000 Hodge Properties JOHN P MCDONALD JR PO BOX 13072 GAINESVILLE, FL 32604

Neighborhood Workshop Notice

14838-010-204 Hodge Properties MCLAULIN JR TRUSTEE PO BOX 819 BARTOW, FL 33831

Neighborhood Workshop Notice

14848-308-000 Hodge Properties WILLIAM B MUIRHEAD 2826 SOUTH FLETCHER AVE FERNANDINA BEACH. FL 32034

Neighborhood Workshop Notice

14831-000-000 Hodge Properties PARADIGM 413 LLC PO BOX 13116 GAINESVILLE, FL 32604

Neighborhood Workshop Notice

14836-000-000 Hodge Properties HENRY D PFEIFFER 4422 NW 22ND ST GAINESVILLE, FL 32605

Neighborhood Workshop Notice

14848-303-000 Hodge Properties QUADRAT & TERRELL 101 SHADY BRANCH TRAIL ORMOND BEACH, FL 32174

Neighborhood Workshop Notice

14838-010-301 Hodge Properties SALLY J SACHER 8778 SW 59TH TER OCALA, FL 34476

Neighborhood Workshop Notice

14848-112-000 Hodge Properties JAMES SERLUCO 5214 SAND TRAP PL VALRICO, FL 33594 Neighborhood Workshop Notice 15228-000-000 Hodge Properties KOMANIECKA & MANKIN

503 NW 89TH ST GAINESVILLE, FL 32607

Neighborhood Workshop Notice

14848-210-000 Hodge Properties FRED J LOUNSBERRY 9005 CRICHTON WOOD DR ORLANDO, FL 32819

Neighborhood Workshop Notice

14838-010-304 Hodge Properties KEVIN P MCGOWAN 325 NW 14TH ST UNIT 304 GAINESVILLE, FL 32603

Neighborhood Workshop Notice

15234-000-000 Hodge Properties MERRILL INVESTMENTS LLC 825 NW 13TH ST GAINESVILLE, FL 32601

Neighborhood Workshop Notice

14848-103-000 Hodge Properties NANTUCKET LLC 2770 NW 43RD ST STE B GAINESVILLE, FL 32606

Neighborhood Workshop Notice

14848-215-000 Hodge Properties RAY PEACOCK 1199 ALLIGATOR CREEK RD CLEARWATER, FL 33765

Neighborhood Workshop Notice

15212-000-000 Hodge Properties PHILIP A PISTORINO 7400 NW 47TH CT GAINESVILLE, FL 32606

Neighborhood Workshop Notice

15232-000-000 Hodge Properties RITZ & RITZ TRUSTEES 2405 SE 19TH CIR OCALA, FL 34471

Neighborhood Workshop Notice

14055-000-000 Hodge Properties SANTA FE AUTO SUPPLIES 5745 SW 75TH ST #315 GAINESVILLE, FL 32608

Neighborhood Workshop Notice

14848-315-000 Hodge Properties ERIC C SMITH 1460 NW 3RD PL # 315 GAINESVILLE, FL 32603

Neighborhood Workshop Notice 14050-000-000 Hodge Properties FRANK & CYNTHIA STETZ 13237 FOOTBRIDGE WAY APPLE VALLEY, MN 55124

Neighborhood Workshop Notice 15204-000-000 Hodge Properties UPPER WESTSIDE LLLP 2770 NW 43RD ST STE B GAINESVILLE, FL 32606

Neighborhood Workshop Notice 15245-002-000 Hodge Properties ZEV WAJSMAN 2428 NW 12TH PL GAINESVILLE, FL 32605

Neighborhood Workshop Notice 15215-000-000 Hodge Properties DANIEL T WHITE 1304 NW 98TH TER GAINESVILLE, FL 32606 Neighborhood Workshop Notice 14834-001-000 Hodge Properties ROSEMARY S SWAIN 1403 NW 11TH RD GAINESVILLE. FL 32605

Neighborhood Workshop Notice 14848-302-000 Hodge Properties VEST & VEST 1440 NW 3RD PL #302 GAINESVILLE, FL 32603

Neighborhood Workshop Notice
14838-010-303 Hodge Properties
WATFORD & WATFORD
897 COLDWATER CREEK CIRCLE
NICEVILLE, FL 32578

Neighborhood Workshop Notice
14054-000-000 Hodge Properties
TUSCAWILLA HILLS DEV INC
PO BOX 2548
GAINESVILLE, FL 32602

Neighborhood Workshop Notice 15242-000-000 Hodge Properties VISION NORTH LLC 10965 SW 136TH ST MIAMI, FL 33176

Neighborhood Workshop Notice 14838-010-206 Hodge Properties DANIEL WATSON LIFE ESTATE 4444 COUNTRY CLUB RD JACKSONVILLE, FL 32210

Neighborhood Workshop Notice

5th Avenue ROBERTA PARKS 616 NW 8 ST

GAINESVILLE, FL 32602

Neighborhood Workshop Notice

Azalea Trails MARIE SMALL 1265 SE 12 AVE GAINESVILLE. FL 32601

Neighborhood Workshop Notice

Carol Estates South BECKY RUNNESTRAND 1816 NE 16 TER GAINESVILLE, FL 32609

Neighborhood Workshop Notice

Debra Heights SARAH POLL PO BOX 14198 GAINESVILLE, FL 32604

Neighborhood Workshop Notice

Edgewood Hills BONNIE O'BRIAN 2329 NW 30 AVE GAINESVILLE, FL 32605

Neighborhood Workshop Notice

Gateway Park HAROLD SAIVE 1716 NW 10 TER GAINESVILLE, FL 32609

Neighborhood Workshop Notice

Grove Street
MARIA HUFF-EDWARDS
1102 NW 4 ST
GAINESVILLE, FL 32601

Neighborhood Workshop Notice

Hidden Lake GEORGE KASNIC 2116 NW 74 PL GAINESVILLE, FL 32653

Neighborhood Workshop Notice

Kensington Park MASINE HINGE 5040 NW 50 TER GAINESVILLE, FL 32606

Neighborhood Workshop Notice

Lamplighter
LARRY NICHOLSON (PROP MGR)
5200 NE 50 DR
GAINESVILLE, FL 32609

Neighborhood Workshop Notice

CITY OF GAINESVILLE ATTN: MIKE HOGE PO BOX 490 MS 11 GAINESVILLE, FL 32627

Neighborhood Workshop Notice

Black Acres ANNE MURRAY 224 NW 28 TER GAINESVILLE, FL 32607

Neighborhood Workshop Notice

Cedar Grove II HELEN HARRIS 1237 NE 21 ST GAINESVILLE, FL 32641

Neighborhood Workshop Notice

Duckpond RANDY WELLS 820 NE 5 AVE GAINESVILLE, FL 32601

Neighborhood Workshop Notice

Elizabeth PL/Northwest 23rd ST GALE FORD 715 NW 23 ST GAINESVILLE, FL 32607

Neighborhood Workshop Notice

Golfview DAVID CHALMERS 2740 SW 7 PL GAINESVILLE, FL 32607

Neighborhood Workshop Notice

Hazel Heights ALLAN MOYNIHAN PO BOX 357412 GAINESVILLE, FL 32635

Neighborhood Workshop Notice

Highland Court Manor DAVID SOUTHWORTH 3142 NE 13 ST GAINESVILLE, FL 32609

Neighborhood Workshop Notice

Kingswood Court JOHN ORTON 5350 NW 8 AVE GAINESVILLE, FL 32605

Neighborhood Workshop Notice

Landmark Woods JACK OSGARD 4332 NW 12 PL GAINESVILLE, FL 32605 Neighborhood Workshop Notice

Ashton DAVID L. SMOCK 5858 NW 45 DR GAINESVILLE, FL 32653

Neighborhood Workshop Notice

Capri JOHN DOLES 4539 NW 37 TER GAINESVILLE. FL 32605

Neighborhood Workshop Notice

Creekwood HELEN SCONYERS 2056 NW 55 BLVD. GAINESVILLE, FL 32653

Neighborhood Workshop Notice

Duval GERALDINE NOBLE 2247 NE 13 AVE GAINESVILLE, FL 32641

Neighborhood Workshop Notice

Forest Ridge MELODY MARSHALL 1935 NW 22 ST GAINESVILLE, FL 32605

Neighborhood Workshop Notice

Greater Northeast Community, The MIRIAM CINTRON 915 NE 7 AVE GAINESVILLE, FL 32601

Neighborhood Workshop Notice

Hibiscus Park
CAROL BISHOP
2616 NW 2 AVE
GAINESVILLE, FL 32607

Neighborhood Workshop Notice

Ironwood NANCY TESTA 4207 NE 17 TER GAINESVILLE, FL 32609

Neighborhood Workshop Notice

Kirkwood
JANE BURMAN-HOLTON
701 SW 23 PL
GAINESVILLE, FL 32601

Neighborhood Workshop Notice

Las Pampas PETER JANOSZ 3418 NW 37 AVE GAINESVILLE, FL 32605

#### **EXHIBIT B-1** 110800D

Neighborhood Workshop Notice

Libby Heights MARTIN McKELLAR 3442 NW 13 AVE GAINESVILLE, FL 32605

Neighborhood Workshop Notice

Mason Manor JOANNA LEATHERS 2550 NW 13 AVE GAINESVILLE, FL 32605

Neighborhood Workshop Notice

Northwood SUSAN W. WILLIAMS PO BOX 357492 GAINESVILLE, FL 32653

Neighborhood Workshop Notice

Oakview DEBRA BRUNER 914 NW 14 AVE GAINESVILLE, FL 32601

Neighborhood Workshop Notice Pine Park

DELORES BUFFINGTON 721 NW 20 AVE GAINESVILLE, FL 32609

Neighborhood Workshop Notice

Porters Community JANIE WILLIAMS 811 SW 5 ST GAINESVILLE, FL 32601

Neighborhood Workshop Notice

Raintree RONALD BERN 1301 NW 23 TER GAINESVILLE, FL 32605

Neighborhood Workshop Notice

Royal Gardens DOUGLAS BURTON 2720 NW 27 PL GAINESVILLE, FL 32605

Neighborhood Workshop Notice

Southeast Evergreen Trails MAUREEN RESCHLY 1208 SE 22 AVE GAINESVILLE, FL 32641

Neighborhood Workshop Notice

Stephen Foster Neighborhood Association BARBARA RUTH 320 NW 36 AVE GAINESVILLE, FL 32609

Neighborhood Workshop Notice

Lincoln Estates DORIS EDWARDS 1040 SE 20 ST GAINESVILLE, FL 32601

Neighborhood Workshop Notice

Mill Pond HAROLD HANEL 309 NW 48 BLVD GAINESVILLE, FL 32607

Neighborhood Workshop Notice

Northeast Neighbors SHARON BAUER 1011 NE 1 AVE GAINESVILLE, FL 32601

Neighborhood Workshop Notice

Phoenix APRIL JONES 3214-B SW 26 TER GAINESVILLE, FL 32608

Neighborhood Workshop Notice

Pineridge RICHARD GIAMBRONE C/O BRISTOL PARK REALTY 4635 NW 53 AVE #201 GAINESVILLE, FL 32653

Neighborhood Workshop Notice

Rainbows East JOE THOMAS 5014 NW 24 TER GAINESVILLE, FL 32605

Neighborhood Workshop Notice

Ridgeview ROB GARREN 1805 NW 34 PL GAINESVILLE, FL 32605

Neighborhood Workshop Notice

Shadow Lawn Estates CONNIE SPITZNAGEL 3521 NW 35 PL GAINESVILLE, FL 32605

Neighborhood Workshop Notice

Springhill/Mount Olive VIVIAN FILER 1636 SE 14 AVE GAINESVILLE, FL 32641

Neighborhood Workshop Notice

Suburban Heights TAYLOR BROWN 4421 NW 19 AVE GAINESVILLE, FL 32605 Neighborhood Workshop Notice

Madison Park CHARLES FLOYD 1911 N.W. 36 DR GAINESVILLE, FL 32605

Neighborhood Workshop Notice

North Lincoln Heights ANDREW LOVETTE SR. 430 SE 14 ST GAINESVILLE, FL 32601

Neighborhood Workshop Notice

Northwest Estates VERN HOWE 3710 NW 17 LN GAINESVILLE, FL 32605

Neighborhood Workshop Notice

Pleasant Street LARRY HAMILTON 212 NW 3 AVE GAINESVILLE, FL 32601

Neighborhood Workshop Notice

Rainbows End SYLVIA MAGGIO 4612 NW 21 DR GAINESVILLE, FL 32605

Neighborhood Workshop Notice

Ridgewood KERRI CHANCEY 1310 NW 30 ST GAINESVILLE, FL 32605

Neighborhood Workshop Notice

South Black Acres DEANNA MONAHAN 14 SW 32 ST GAINESVILLE, FL 32607

Neighborhood Workshop Notice

Springtree KATHY MEISS 2705 NW 47 PL GAINESVILLE, FL 32605

Neighborhood Workshop Notice

Sugarfoot Community/Anglewood JON REISKIND 213 SW 41 ST GAINESVILLE, FL 32607

#### **EXHIBIT B-1** 110800D

Neighborhood Workshop Notice

Sugarhill CYNTHIA COOPER 1441 SE 2 TER GAINESVILLE, FL 32601

Neighborhood Workshop Notice

University Park JIMMY HARSBARGER 402 NW 24 ST GAINESVILLE, FL 32604

Neighborhood Workshop Notice

Woodland Terrace JERRY D. ROSE 3415 NW 1 CT GAINESVILLE, FL 32607

Neighborhood Workshop Notice

ASHTON HOMEOWNERS ASSOC 5200 NW 43 ST STE 102 GAINESVILLE, FL 32606

Neighborhood Workshop Notice

Eagle Eyes BEATRICE ELLIS 316 NE 14 ST GAINESVILLE, FL 32641

Neighborhood Workshop Notice

Porters INA HINES 320 SW 5 AVE GAINESVILLE, FL 32601

Neighborhood Workshop Notice

University Park MEL LUCAS 620 E UNIVERSITY AVE GAINESVILLE, FL 32601

Neighborhood Workshop Notice

LARRY SCHNELL 2048 NW 7 LN GAINESVILLE, FL 32603

Neighborhood Workshop Notice

BOBBIE DUNNELL 3118 NE 11 TER GAINESVILLE, FL 32609

Neighborhood Workshop Notice

STEWART WELLS 6744 NW 36 DR GAINESVILLE, FL 32653 Neighborhood Workshop Notice

Sutters Landing PETER REBMAN 3656 NW 68 LN GAINESVILLE, FL 32653

Neighborhood Workshop Notice

University Village BRUCE DELANEY 75 SW 23 Way GAINESVILLE. FL 32607

Neighborhood Workshop Notice

Stephen Foster Neighborhood Assoc, Inc SANDRA WATTS KENNEDY 514 NW 31 LANE GAINESVILLE, FL 32609

Neighborhood Workshop Notice

Duckpond STEVE NADEAU 2821 NW 23 DR GAINESVILLE, FL 32605

Neighborhood Workshop Notice

Front Porch Florida, Duval JUANITA MILES HAMILTON 2419 NE 8 AVE GAINESVILLE, FL 32641

Neighborhood Workshop Notice

School Board VICK McGRATH 3700 NE 53 AVE GAINESVILLE, FL 32609

Neighborhood Workshop Notice

Millennium Bank DANNY GILLILAND 4340 NEWBERRY RD GAINESVILLE, FL 32607

Neighborhood Workshop Notice

MAC McEACHERN 1020 SW 11 TER GAINESVILLE, FL 32601

Neighborhood Workshop Notice

JAMES WOODLAND 225 SE 14 PL GAINESVILLE, FL 32601

Neighborhood Workshop Notice

BELLINGTON'S CUSTOM SERVICE % BRAXTON LINTON 1907 SE HAWTHORNE RD GAINESVILLE, FL 32641

<u>Neighborhood Workshop Notice</u> Turkey Creek Forest Owners Assn ATTN: MARY FORSYTH 8620 NW 13 ST, #210 CLUBHOUSE OFFICE GAINESVILLE, FL 32653

Neighborhood Workshop Notice

Forest Ridge/Henderson Heights JUANITA CASAGRANDE 1911 NW 22 DRIVE GAINESVILLE, FL 32605-3953

Neighborhood Workshop Notice

Appletree CHRIS GARCIA 5451 NW 35 DR GAINESVILLE, FL 32653

Neighborhood Workshop Notice

Duckpond MELANIE BARR 216 NE 5 ST GAINESVILLE, FL 32601

Neighborhood Workshop Notice

Porters RUBY WILLIAMS 237 SW 6 ST GAINESVILLE, FL 32601

Neighborhood Workshop Notice

University of Florida LINDA DIXON PO BOX 115050 GAINESVILLE, FL 32611

Neighborhood Workshop Notice

Gateway Bank LAUDE ARNALDI 4110 NW 37 PL, STE C GAINESVILLE, FL 32606

Neighborhood Workshop Notice

Stephen Foster Neighborhood Assoc, Inc MARIA PARSONS 439 NW 37 AVENUE GAINESVILLE, FL 32609

Neighborhood Workshop Notice

Bivens North Association PENNY WHEAT 2530 SW 14 DR GAINESVILLE, FL 32608

Neighborhood Workshop Notice

KAREN BILLINGS 2123 NW 72 PL GAINESVILLE, FL 32653



# Focused on Excellence Delivered with Integrity

## **M**EMORANDUM

**TO:** Neighbors of the 1300 Block of NW 6<sup>th</sup> Avenue

PN 11-0414

FROM: Gerry Dedenbach, AICP, LEED® AP, Director of Planning & GIS Services

DATE: Tuesday, December 6, 2011

**RE:** Neighborhood Workshop Public Notice

Causseaux, Hewett, & Walpole, Inc. (CHW) will be holding a Neighborhood Workshop to discuss a proposed Small-scale Comprehensive Plan Amendment, Rezoning, and Special Area Plan (SAP) amendment on a ±0.25-acre site located at Alachua County Tax Parcel 15239-000-000. The proposed changes will amend the Future Land Use category from Residential-Medium (RM) to Mixed-Use Low (MUL), the Zoning district from Residential Multi-Family 8 (RMF-8) to Mixed-Use 1 (MU1), and the College Park SAP building type from Type III: Housing to Type I: Storefront/Office/Apartment.

Date: Tuesday, December 20, 2011

Time: 6:00 p.m.

Place: The Holiday Inn University Center, Gator Boardroom

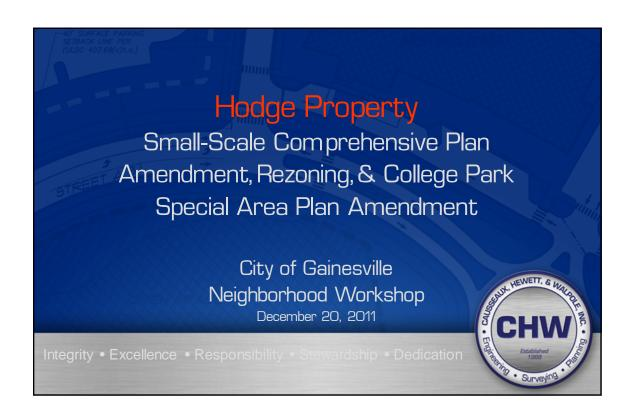
1250 W. University Avenue

Gainesville, FL 32601

Contact: Gerry Dedenbach, AICP, LEED® AP

(352) 331-1976


This is not a public hearing. The purpose of the workshop is to inform neighboring property owners of the proposal's nature and to seek comments. We look forward to seeing you at the workshop.

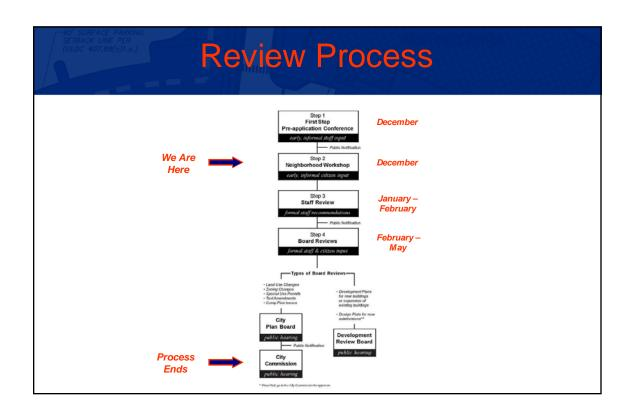


# **Meeting Overview**

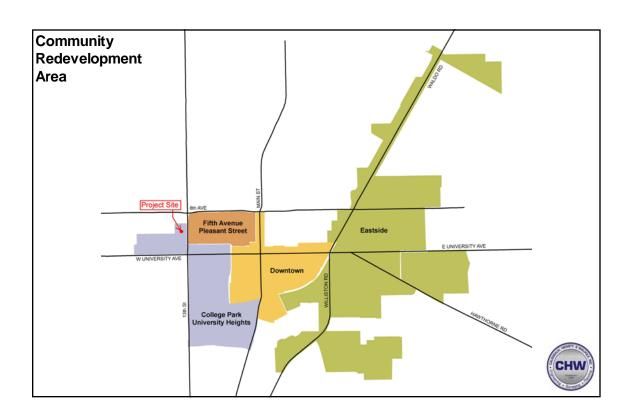
- The City of Gainesville requires Comprehensive Plan Amendment and Rezoning applicants to host a neighborhood workshop.
- The workshop's purpose is to inform neighbors of the proposed development's nature and to get feedback early in the development process.
- This workshop also provides the applicant with an opportunity to mitigate the Public's concerns prior to the application's submission.

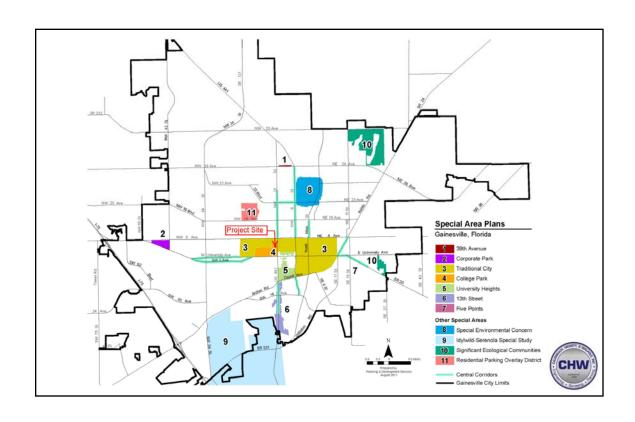


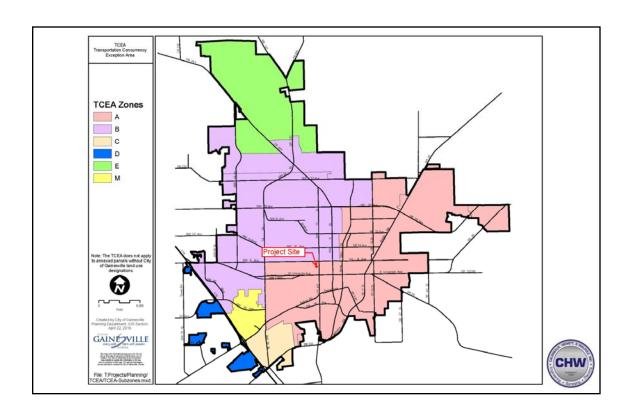


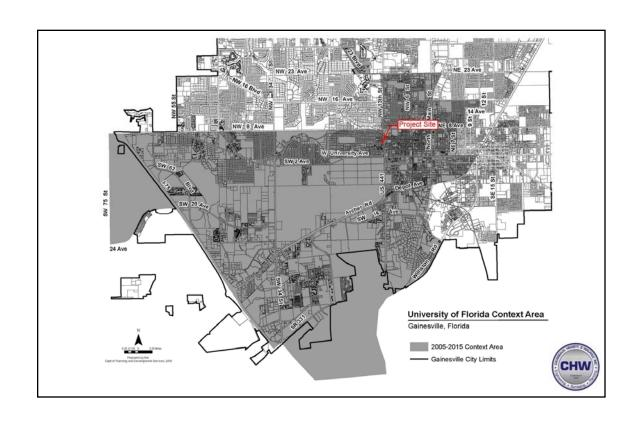




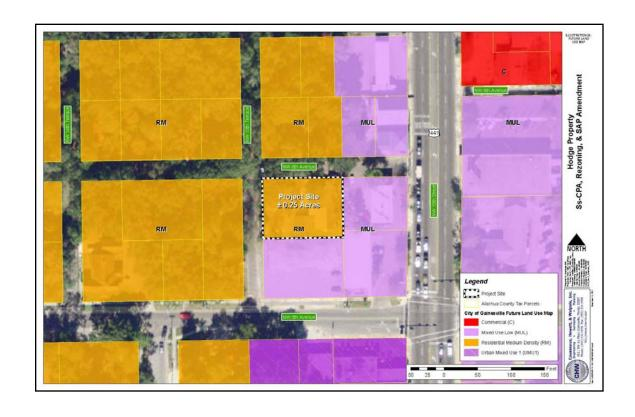








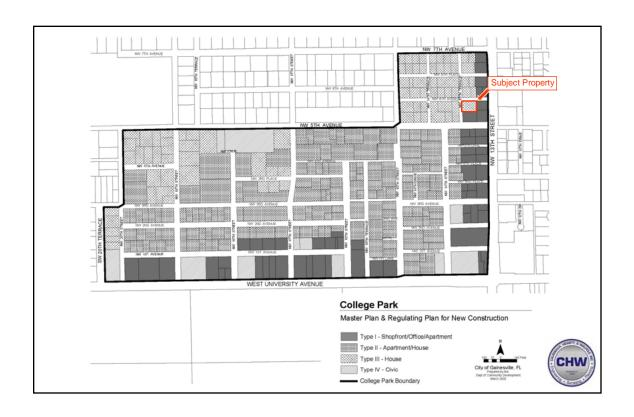


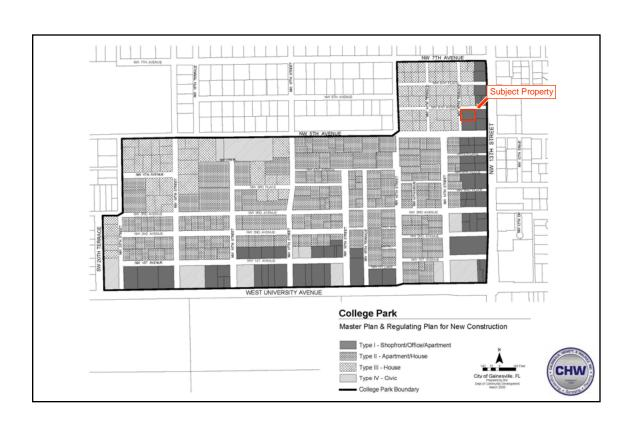












# Ss-CPA & Rezoning Justification

## Approval of this proposal:

- Creates cohesive Future Land Use (FLU) and zoning designations that allow redevelopment opportunities for the entire block;
- Unifies a City block and creates an opportunity for a mixed-use development, in lieu of single-use piecemeal development;
- Allows redevelopment opportunities consistent with College Park Special Area Plan (SAP) design standards; and
- Promotes beneficial continuity with the College Park SAP while allowing redevelopment.

# Existing College Park SAP Prohibited Uses

The following uses are prohibited:

- Off-street surface parking lots as a principal use.
- Drive-throughs (new or expanded).
- Auto dealers, auto service and limited auto services (IN-5511, MG-753).
- Carwashes (IN-7542).
- Gas service stations (IN-5541).
- Gasoline pumps as an accessory use to a food store (MG-54).



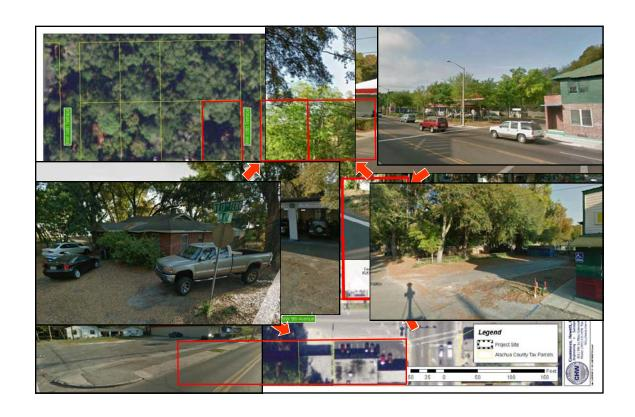
# Proposed College Park SAP Prohibited Uses

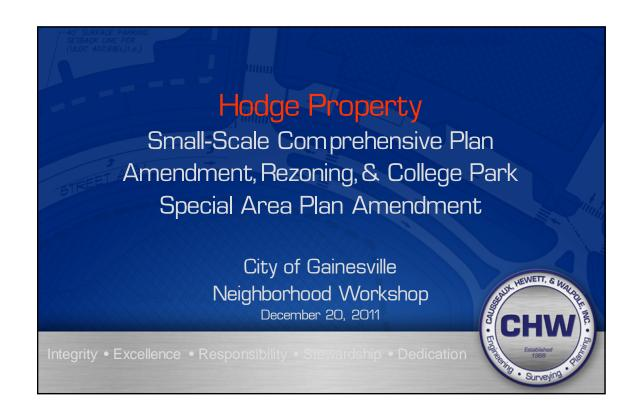
The following uses are prohibited:

- Off-street surface parking lots as a principal use.
- Drive-throughs (new or expanded).
- Auto dealers, auto service and limited auto services (IN-5511, MG-753).
- Carwashes (IN-7542).
- New gas service stations (IN-5541).
- New gasoline pumps as an accessory use to a food store (MG-54).









## **SIGN-IN SHEET**

## NEIGHBORHOOD WORKSHOP

Date:

December 20, 2011

Time:

6:00 pm

Place:

**Holiday Inn University Center** 

Gator Boardroom

1250 W. University Avenue Gainesville, Florida 32601

RE:

Hodge Property - Ss-CPA, Rezoning, & College Park Special Area

Plan (SAP) Amendment Application

No.	Print Name	Street Address	<u>Signature</u>
1	Tom & Ray Merrill	NW 6 Place	Thomas Le Mill
2	•		
3			
4			
5			
6			
7			
8			
9			

# HODGE PROPERTY NEIGHBORHOOD WORKSHOP NOTES DECEMBER 21, 2011 @ 6:00 P.M. THE HOLIDAY INN UNIVERSITY CENTER

Recorded and transcribed by Causseaux, Hewett, & Walpole, Inc. staff.

Causseaux, Hewett, & Walpole, Inc. - Gerry Dedenbach, AICP, LEED<sup>®</sup> AP Craig Brashier, AICP Guy Parola, AICP

Gerry Dedenbach gave a brief project overview that included all required neighborhood workshop elements, including project location, current site characteristics, surrounding uses, project timeline, existing Future Land Use and Zoning designations, proposed Future Land Use, Zoning, and Special Area Plan (SAP) building type designations, and College Park SAP text revisions.

Two (2) near-by property owners attended the NHWS: Tom and Ray Merrill. The Merrill brothers own property located at the corner of NW 6th Place and NW 13th Terrace, behind Swamp Car Wash. The Merrill brothers offered insight to the neighborhood's history and asked some general questions about the College Park Special Area Plan. Neither attendee expressed any opposition to the proposed applications.

The meeting concluded at 6:30 pm.

# Application Package Table of Contents

- 1. Cover Letter
- 2. Ss-CPA Application
- 3. Ownership Affidavit
- 4. Legal Description
- 5. Property Deed & Tax Records
- 6. Florida Department of State, Division of Corporations Information
- 7. Directions to Site
- 8. Neighborhood Workshop Materials
- 9. Justification Report
- 10. Map Set

## **Hodge Property**

Small-scale Comprehensive Plan Amendment Justification Report

# **Prepared for Submittal to:**The City of Gainesville, Florida

**Prepared on Behalf of:** Hodge Investments, Ltd.

## Prepared by:



January 12, 2011 PN 11-0414

## **Table of Contents**

		Page No.
1.	Executive Summary	1
2.	Statement of Proposed Change	2
3.	Impact Analysis	4
4.	Consistency with City of Gainesville Comprehensive Plan	10
5.	Urban Sprawl Analysis	15
	List of Tables	
Tab	ole 1: Surrounding Future Land Use and Zoning Designations	2
Tab	ole 2: Project Trip Generation	8
Tab	ole 3: Projected Potable Water Capacity	8
Tab	ole 4: Projected Sanitary Sewer Capacity	8
Tab	ole 5: Projected Solid Waste Capacity	9
Tab	ole 6: Projected Public School Student Generation	9
Tab	ole 7: Projected Public School Capacities	9
	List of Illustrations	
Figu	ure 1: Aerial Map	2
	ure 2: Existing Future Land Use Map	
Figu	ure 3: Existing Zoning Map	3
Figu	ure 4: Proposed Future Land Use Map	4
Figu	ure 5: Topography, Wetlands, and FEMA Floodplain Map	6
Figu	ure 6: Natural Resources Conservation Service (NRCS) Soils Map	6

#### 1. EXECUTIVE SUMMARY

## Causseaux, Hewett, & Walpole, Inc.

Engineering • Surveying • Planning

**To:** Mr. Erik Bredfeldt, AICP, Ph.D., City of Gainesville,

PN 11-0414

Planning and Development Director

From: Gerry Dedenbach, AICP, LEED® AP, Director of Planning & GIS Services

**Date:** January 12, 2012

Re: Hodge Property - Small-scale Comprehensive Plan Amendment

Jurisdiction:	Intent of Development:
City of Gainesville	Redevelopment
Description of Location:	
515 NW 13 <sup>th</sup> Terrace, Gainesville, FL 32603	
Parcel Number:	Acres:
15239-000-000	± 0.25-acres
	(Source: The Alachua County Property Appraiser)

## **Current Future Land Use (FLU) Classification:**

Residential Medium Density (RM) (± 0.25 Acres)

This land use classification shall allow single-family and multi-family development at densities from 8 to 30 dwelling units per acre. Lots that existed on November 13, 1991 and that are less than or equal to 0.5 acres in size shall be exempt from minimum density requirements. The land shown as Residential Medium-Density on the Future Land Use Map identifies those areas within the City that, due to topography, soil conditions, surrounding land uses and development patterns, are appropriate for single-family, and medium-intensity multi-family development.

## **Proposed FLU Classification:**

Mixed Use Low (MUL) (± 0.25 Acres)

This category allows a mixture of residential and non-residential uses such as standard lot single-family houses, small-lot single-family houses, duplex houses, townhouses (attached housing), accessory dwelling units, group homes, multi-family housing (if compatible in scale and character with other dwellings in the proposed neighborhood), offices scaled to serve the surrounding neighborhood, retail scaled to serve the surrounding neighborhood, public and private schools, places of religious assembly and other community civic uses, and traditional neighborhoods on sites 16 acres or larger in conformance with the adopted Traditional Neighborhood Development (TND) ordinance.

Current FLU Acreage	Proposed FLU Acreage	Net FLU Change
$RM = \pm 0.25$	$MUL = \pm 0.25$	$MUL = \pm 0.25$

## **Current Allowable Density by Right**

Residential Medium Density (RM):

0.25 acres x 20 dwelling units (du)/acre\* = 5 du

\* 20 du/acre by right, 30 du/acre possible with density bonuses)

(Source: City of Gainesville Land Development Code, Section 30-53)

## Potential Maximum Allowable Density and Intensity by Right

Mixed Use Low (MUL):

- 60% max. lot coverage x 0.25 acres x 43,560 x 5 stories = 32,670 ft<sup>2</sup>
- 0.25 acres x 30 du/acre = 7 du

(Source: City of Gainesville Land Development Code, Section 30-64 and Appendix A, section 3)

## 2. STATEMENT OF PROPOSED CHANGE

This Small-scale Comprehensive Plan Amendment (Ss-CPA) application requests to change the existing Future Land Use (FLU) classification on a ±0.25-acre site (Alachua County Tax Parcel 15239-000-000) from Residential Medium Density (RM) to Mixed Use Low (MUL). The site is located at the southeast quadrant of the NW 13<sup>th</sup> Terrace and NW 6<sup>th</sup> Avenue intersection, immediately west of the Gate fueling station on NW 13<sup>th</sup> Street. The requested Ss-CPA is companion to a zoning change and Special Area Plan (SAP) Amendment. The proposed amendments satisfy the logical nexus test because contiguous parcels are also designated with the requested FLU classification, zoning category, and SAP building type.



Figure 1: Aerial Map

The project site fronts NW 6<sup>th</sup> Avenue and NW 13<sup>th</sup> terrace to the north and west, respectively. The site's eastern boundary is contiguous to a Gate fueling station and convenience store. Immediately to the south is an undeveloped lot, which was formerly a store and Laundromat until fire claimed the building. Surrounding FLU and zoning designations are summarized in *Table 1*.

Table 1: Surrounding Future Land Use and Zoning Designations

Direction Future Land Use Designation		Zoning Designation
North Residential Medium Density		Residential Multi-Family 8
East	Mixed Use Low	Mixed Use Low Intensity
South	Mixed Use Low	Mixed Use Low Intensity
West	Residential Medium Density	Residential Multi-Family 7



Figures 2 and 3 depict the existing FLU Map (FLUM) and Official Zoning Atlas.

Figure 2: Existing Future Land Use Map



Figure 3: Existing Zoning Map



Figure 4: Proposed Future Land Use Map

Currently, the site has a limited, single-use residential FLU designation. The MUL FLU classification allows a mixture of commercial, office, and residential uses.

The proposed Ss-CPA is compatible with adjacent parcels and surrounding residential and commercial uses. As illustrated in *Figure 4*, the other three (3) parcels, that comprise this City block, are currently designated Mixed Use Low (MUL).

Approval of this proposal allows redevelopment opportunities supportive of the College Park design standards. The proposed Ss-CPA creates a cohesive FLU designation on the block. This allows redevelopment opportunities for the entire block, and creates an opportunity for property assemblage under a single, unified mixed-use category, in lieu of single-use, piecemeal development. Therefore, this Ss-CPA's approval will benefit the College Park neighborhood.

Redevelopment of the entire block inclusive of the project site will promote a design consistent with the City's vision for the NW 13<sup>th</sup> Street corridor and the College Park area. The remaining three-quarters (¾) of a block that is currently designated mixed-use FLU and zoning is an impracticable shape for redevelopment and engineering purposes.

## 3. IMPACT ANALYSIS

## IMPACT ON RESIDENTIAL STREETS

If the site is developed as a mixed-use building, an additional two (2) dwelling units and an additional 32,670 ft<sup>2</sup> of nonresidential space are permitted. This minimal increase in density and intensity are not expected to impact the residential streets that are located to the site's north and west. Specific impacts to the adjacent roadways are outlined in *Table 2*.

Anyone travelling the local streets adjacent to the project site for daily or weekly needs is already on the roadway network. Pedestrian access to and from numerous houses and apartments is possible and can reduce overall Vehicle Miles Traveled (VMT) based on redevelopment opportunity.

## IMPACT ON NOISE AND LIGHTING

All surrounding uses are located within a mixed-use urban environment. The maximum potential 32,670 ft<sup>2</sup> of nonresidential space is not anticipated to have significant noise and lighting impacts on adjacent residential properties. City of Gainesville ordinances ensure landscaping and carefully placed security lighting.

#### ENVIRONMENTAL FEATURES

The project is located in the City of Gainesville's urban core. As illustrated in *Figure 5*, there are no wetland or floodplain areas within the project site.



Figure 5: Topography, Wetlands, and FEMA Floodplain Map

According to the National Resources Conservation Service (NRCS), the on-site soil types are Urban Land (*Figure 6*). These soils are suitable for urban-type development.

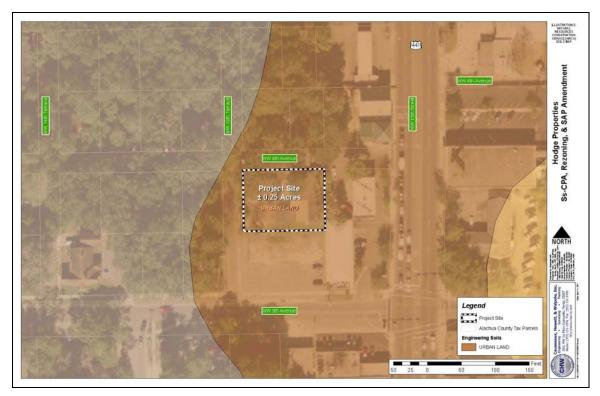


Figure 6: Natural Resources Conservation Service (NRCS) Soils Map

Several trees are located along the site's northern, eastern, and western perimeters, and may be preserved where practicable. Trees that are not able to be saved will be replaced in accordance with City of Gainesville Land Development Code (LDC).

## HISTORIC AND ARCHEOLOGICAL RESOURCES

According to the Florida Division of Historical Resources (DHR), no archeological resources are located on the property.

## **COMMUNITY CONTRIBUTIONS**

The proposed Ss-CPA is consistent with the City of Gainesville Comprehensive Plan and LDC. The redevelopment revitalizes an underutilized site, increases employment opportunities in the area, and promotes a live-work environment. The approval of this Ss-CPA application also provides an opportunity to redevelop the entire City block as a cohesive mixed-use project.

## POTENTIAL LONG-TERM ECONOMIC BENEFITS

The property's potential redevelopment replaces two (2) outdated duplexes. This Ss-CPA serves as a catalyst for much needed redevelopment along NW 13<sup>th</sup>

Street, including the opportunity to redevelop the entire City block as a single mixed-use development. The MUL FLU classification, MU-1 zoning category, and College Park SAP Type I designation promote mixed-use development, consistent with the City's long-term vision.

## LEVEL OF SERVICE STANDARDS

Level of Service (LOS) standards were calculated based on the density and intensity increases that may result from the proposed Ss-CPA. Therefore, two (2) dwelling units and 32,670 ft<sup>2</sup> of nonresidential space were used for the LOS calculations, as this is the increase in potential development associated with this Ss-CPA request.

The site is located within the City's TCEA Zone A, which was established to encourage redevelopment and infill near the University Context Area and the urban core. Developers within TCEA Zone A are responsible to provide transportation improvements that are required due to safety and/or operational conditions. Development or redevelopment within TCEA Zone A may be required to provide the following:

- a. Sidewalk connections to existing and planned public sidewalk;
- b. Cross-access connections/easements or joint driveways;
- c. Deeding of land or conveyance of required easements along the property frontage to the City, as needed, for the construction of public sidewalks, bus turn-out facilities and/or bus shelters;
- d. Closure of existing excessive, duplicative, or unsafe curb cuts or narrowing of overly wide curb cuts at the development site; and
- e. Provide safe and convenient on-site pedestrian circulation.

The proposed redevelopment allows employees and patrons to have walking access to the Regional Transit System's bus routes 8, 10, and 25, which travel along NW 13<sup>th</sup> Street and connect Santa Fe College, Northwood Village, Shands/UF, and downtown. With respect to mass transit, specific LOS standards are not established within the City of Gainesville Comprehensive Plan. However, desired densities along major corridors have been expressed.

## LEVEL OF SERVICE

The following tables summarize the public facilities capacity analysis for the Ss-CPA. As can be seen by the calculations, this proposed Ss-CPA does not degrade existing public facilities below accepted LOS standards.

**Table 2: Projected Trip Generation** 

Category <sup>1</sup>	Units <sup>2</sup>	AADT		A.M. Peak Hour		P.M. Peak Hour	
		Rate	Trips	Rate	Trips	Rate	Trips
Apartment (ITE 220)	2	6.65	13	0.51	1	0.62	1
Specialty Retail Center (ITE 814)	32.67	44.32	1,448	6.84	224	5.02	164
Total		-	1,461	-	225	-	165

Source: <u>ITE Trip Generation Manual</u>, 8<sup>th</sup> <u>Edition</u>.
 Unit = 1 dwelling unit, or 1,000 square feet.

**Table 3: Projected Potable Water Capacity** 

System Category	Gallons Per Day
Murphy Water Treatment Plant Current Capacity <sup>1</sup>	30,000,000
Current Use <sup>1</sup>	23,400,000
Available Capacity	6,600,000
Projected Demand from Ss-CPA	
[2 additional du x 2.46 persons / du x 200 gal/day + 32,670 $$ ft $^2$ x 0.15 gal per $$ ft $^2$ ]	5,885
Residual Capacity After Proposed Ss-CPA	6,594,115

<sup>1.</sup> Source: Gainesville Regional Utilities, Water and Wastewater Systems Division. Date: January 11, 2012

Conclusion: As calculated in Table 3, potable water capacity exists to adequately serve the proposed amendment.

**Table 4: Projected Sanitary Sewer Capacity** 

System Category	Gallons of Effluent Per Day
Main Street Water Reclamation Facility Current	
Capacity <sup>1</sup>	7,500,000
Current Average Demand <sup>1</sup>	6,080,000
Available Capacity	1,420,000
Projected Demand from Ss-CPA	
[2 additional du x 2.46 persons / du x 113 gal/day + 32,670 ft <sup>2</sup> x 0.15 gal per ft <sup>2</sup> ]	5,456
Residual Capacity After Proposed Ss-CPA	1,414,544

<sup>1.</sup> Source: Gainesville Regional Utilities Water and Wastewater Systems Division. Date: January 11, 2012

Conclusion: As calculated in Table 4, sanitary sewer capacity exists to adequately serve the proposed amendment.

Table 5: Projected Solid Waste Capacity

System Category	Tons of Solid Waste Per Year	
Projected Impact from Ss-CPA [((5.5 lbs./1,000 sq. ft./day x 32,670 ft²) x 365 ) / 2000]	36.25	
Alachua County Solid Waste Facility Capacity <sup>1</sup>	>10 years	

<sup>1.</sup> Source: Alachua County Comprehensive Plan

Conclusion: As calculated in Table 5, solid waste facility capacity exists to adequately serve the proposed amendment.

**Table 6: Projected Public School Student Generation** 

	Units <sup>1</sup>	Elementary	Middle	High
Generation Rates <sup>2</sup>				
Single Family Units	-	0.159	0.080	0.112
Multi-family Units	-	0.042	0.016	0.019
Calculations				
Single Family Units	0	0	0	0
Multi-family Units	2	0	0	0
Total	2	0	0	0

<sup>1.</sup> Unit = number of dwelling units.

**Table 7: Projected Public School Capacities** 

School <sup>1</sup>	Permanent Adjusted Program Capacity <sup>2</sup>	5/11/10 Enrollment School Year <sup>2</sup>	Estimated Students Created by Ss-CPA at Build-out <sup>3</sup>	Percentage Capacity
Finley	E02	457	0	049/
Elementary	503	457	0	91%
Westwood			_	
Middle	1,142	965	0	85%
Gainesville High	1,935	1,683	0	87%

Conclusion: As calculated in Tables 10 and 11, the proposed amendment will not exceed existing public school capacity.

<sup>2.</sup> Source: School Board of Alachua County: 2009-2010 Five Year District Facilities Plan.

Source: City of Gainesville Planning Division, School Concurrency Service Area (SCSA) Maps.
 Source: School Board of Alachua County: School Capacity vs. Enrollment. Dated: July 25, 2011

<sup>3.</sup> Source: Table 6: Projected Public School Impact

## 4. Consistency with City of Gainesville Comprehensive Plan

## FUTURE LAND USE ELEMENT

The proposed Ss-CPA site is currently designated Residential Medium Density (RM) FLU classification. The requested FLU classification change to Mixed Use Low (MUL) is consistent with the accompanying rezoning request for the Mixed Use Low Intensity (MU-1) district and the Special Area Plan (SAP) amendment request for Type I building type. The proposed Ss-CPA category permits a mixture of residential and nonresidential uses designed to promote both pedestrian and transit use.

Future Land Use Element (FLUE) Policy 4.1.1

## Mixed-Use Low-Intensity (8-30 units per acre)

This category allows a mixture of residential and non-residential uses such as standard lot single-family houses, small-lot single-family houses, duplex houses, townhouses attached housing), accessory dwelling units, group homes, multi-family housing (if compatible in scale and character with other dwellings in the proposed neighborhood), offices scaled to serve the surrounding neighborhood, retail scaled to serve the surrounding neighborhood, public and private schools, places of religious assembly and other community civic uses, and traditional neighborhoods on sites 16 acres or larger in conformance with the adopted Traditional Neighborhood Development (TND) ordinance.

Intensity will be controlled, in part, by adopting land development regulations that establish height limits of 5 stories or less; however, height may be increased to a maximum of 8 stories by special use permit. Land development regulations shall establish the thresholds for the percentage of mixed uses for new development or redevelopment of sites 10 acres or larger. At a minimum, the land development regulations shall encourage that: at least 10 percent of the floor area of new development or redevelopment of such sites be residential; or, that the surrounding area of equal or greater size than the development or redevelopment site, and within 1/4 mile of the site, have a residential density of at least 6 units per acre. Residential use shall not be a required development component for public and private schools, institutions of higher learning, places of religious assembly and other community civic uses. Buildings in this category shall face the street and have modest (or no) front setbacks.

This category shall not be used to extend strip commercial development along a street. Land development regulations shall ensure a compact, pedestrian-friendly environment for these areas,

and provide guidelines or standards for the compatibility of permitted uses.

Response: the site's redevelopment will ensure a pedestrian-friendly environment, consisting of sidewalks and modest build-to-lines. The site's redevelopment encourages similar efforts in this area and helps support additional area businesses.

FLUE Policy 1.1.3

Neighborhoods should contain a diversity of housing types to enable citizens from a wide range of economic levels and age groups to live within its boundaries.

Response: The proposed project permits multi-family housing, which adds to the housing type diversity in the area. Single-story detached housing is currently the predominant housing type.

FLUE Goal 2

Redevelopment areas within the City, as needed, in a manner that promotes quality of life, transportation choice, a healthy economy, and discourages sprawl.

Response: The Ss-CPA promotes in the redevelopment of an underutilized site within the urban core. The site is in close proximity to several RTS transit lines and within walking distance to the Santa Fe College (SFC) downtown campus and the University of Florida (UF). As an urban infill redevelopment project, the proposal encourages economic development within the area by increasing employment and supporting additional businesses, and further discourages urban sprawl towards and beyond Interstate-75.

## TRANSPORTATION MOBILITY ELEMENT

Transportation Mobility Element Overall Goal

Establish a transportation system that enhances compact development, redevelopment, quality of life, that is sensitive to the cultural and environmental amenities of Gainesville, and implements the vision of the "Year 2020 Livable Community Reinvestment Plan" (Gainesville 2020 Transportation Plan) within the City of Gainesville. The transportation system shall provide equal attention to pedestrian, bicycle, auto, and public transit needs. The system should provide vehicular, public transit and non-motorized access to activity centers, community facilities, and neighborhood commercial areas. Safety and efficiency shall be enhanced by limitations and care in the locations of driveways,

provision of sidewalk connections within developments and an overall effort to enhance pedestrian mobility throughout the community by improvement and provision of safe crossings, complete sidewalk and trail systems and sidewalks of adequate widths to encourage pedestrian activity. Basic transportation should be provided for transportation-disadvantaged residents to employment, education facilities, and basic services.

Response: The proposed Ss-CPA meets the Overall Goal of the Comprehensive Plan Transportation Mobility Element by encouraging multi-modal transportation, creating compact multi-use development proximate to transit facilities, and improving connections between uses.

The site currently has one (1) access point along NW 6<sup>th</sup> Avenue, which can be relocated to NW 13<sup>th</sup> Terrace. As per the College Park SAP, driveways on corner lots should be placed on the side street (NW 13<sup>th</sup> Terrace) at least 25 feet from the corner.

An existing turn lane at NW 6<sup>th</sup> Avenue allows for access from both north-bound and south-bound lanes along NW 13<sup>th</sup> Street. Transportation enhancements, which may include sidewalks, can be made in accordance with the Transportation Mobility Element to improve overall pedestrian and vehicular mobility.

POTABLE WATERWASTEWATER MANAGEMENT ELEMENT

Potable water/wastewater management Element Objective 1.4

The use of existing water and wastewater facilities shall be maximized by adopting the following policies:

Response: Redevelopment resulting from the proposed Ss-CPA application will connect to the City of Gainesville's utilities system. As shown in Section 3: Impact Analysis, redevelopment of the property is not shown to exceed the City of Gainesville Potable Water or Sanitary Sewer systems' capacities. This analysis takes into account planned infrastructure enhancements outlined in the Comprehensive Plan Capital Improvements Element, which include expansions to the potable water plant and wastewater treatment plant capacities.

SOLID WASTE ELEMENT

Solid Waste Element Objective 1.1

By 2001, reduce by 50% the amount of solid waste that would have been disposed of in the absence of landfill diversion practices such as recycling, reuse and composting. Response: Development resulting from the proposed Ss-CPA will utilize appropriate mechanisms for solid waste disposal, including the reuse or recycling of waste materials for on-site or off-site uses. As outlined in *Table 5*, New River Regional Landfill, the area's main landfill, will not be adversely impacted by site development.

STORMWATER MANAGEMENT ELEMENT

Stormwater Management Element Goal 1

Design, construct, and maintain a stormwater management system that reduces the incidence of flooding, and protects, preserves, and enhances desirable water quality conditions, and to the maximum extent feasible, preserves and utilizes the existing natural systems.

Response: Stormwater Management Facilities (SMFs) can be constructed to mitigate the potential impacts of 100-year critical duration rainfall depth. The SMF facilities will be designed to contain the site's stormwater and to allow percolation into the soil rather than run directly into the downstream receiving surface waters.

PUBLIC SCHOOLS FACILITIES ELEMENT

Public School Facilities Element Goal 2

Provide adequate public school capacity to accommodate enrollment demand within a financially feasible, five-year capital improvements program.

Response: Since the proposed Ss-CPA only permits the development of two (2) additional residential dwellings, only minor public school facility impacts are anticipated. If residential redevelopment occurs, Section 3 of this document indicates that the proposed development does not adversely impact the Alachua County's public school system.

URBAN DESIGN ELEMENT

Urban Design Element *Objective 1.2* 

Promote urban livability and aesthetics, including the safety, comfort, and convenience of pedestrians, bicyclists and transit users, while still providing for the needs of cars drivers.

Response: The site's redevelopment can enhance the sidewalk system and public realm, which encourages greater pedestrian interaction.

Urban Design Element Objective 1.4

The City should ensure that the location of off-street surface parking lots reflects quality urban design.

Response: Parking can be located mostly to the facility's side and rear. Additional design features have been discussed throughout this report.

CONSERVATION ELEMENT

Conservation Element Goal 2

Mitigate the effects of growth and development on environmental resources.

Response: The site is within Gainesville's urban core, located on NW 13<sup>th</sup> Street, and one quarter (¼) mile north of West University Avenue. There are no environmental characteristics that prohibit site redevelopment. Therefore, approval of this Ss-CPA application will encourage redevelopment in the City's core, and thereby reduce development pressure near environmental resources at the urban fringe.

Any stormwater runoff that results from the development will be mitigated in accordance with the City of Gainesville and St. Johns River Water Management District (SJRWMD) requirements.

Based on the Natural Resources Conservation Service (NRCS) soils data (*Figure 5*), on-site soils are suitable for urban-type development. Additional site-specific evaluations will be conducted during site redevelopment to determine suitability of specific locations for buildings and support structures. Existing on-site vegetation will be retained to the maximum extent practicable to help maintain soil stability.

The site was also analyzed using Federal Emergency Management Agency (FEMA) 100-year floodplain areas and the National Wetlands Inventory, and the database of Alachua County Regulated Wetlands (*Figure 5*). No floodplain or wetland areas have been located on site.

## 5. URBAN SPRAWL ANALYSIS

The development does not constitute urban sprawl as defined in Florida Statutes. "Urban Sprawl" means "a development pattern characterized by low density, automobile-dependent development with either a single use or multiple uses that are not functionally related, requiring the extension of public facilities and services in an inefficient manner, and failing to provide a clear separation between urban and rural uses" (§ 163.3164(51)).

The thirteen (13) indicators of urban sprawl formerly identified in Rule 9J-5, Florida Administrative Code (FAC), now repealed, are incorporated into Chapter 163. Section 163.3177(6)(a)9.a states:

"The evaluation of the presence of these indicators shall consist of an analysis of the plan or plan amendment within the context of features and characteristics unique to each locality..."

As demonstrated by the following analysis, the proposed Ss-CPA does not trigger any urban sprawl indicators, and adoption of this Ss-CPA will discourage the proliferation of urban sprawl within the City of Gainesville and Alachua County.

1. Promotes, allows or designates for development substantial areas of the jurisdiction to develop as low-intensity, low-density, or single-use development or uses in excess of demonstrated need.

Response: The site is located in Gainesville's urban core, which is characterized by commercial uses located along major corridors and proximate residential neighborhoods. This amendment requests to change the site's Residential Medium Density (RM) FLU classification to Mixed Use Low (MUL). The proposed Ss-CPA allows an additional two (2) dwelling units and 32,670 square feet of nonresidential space. Therefore, this Ss-CPA slightly increases both intensity and density on the site, and creates an opportunity for a mixture of uses.

Promotes, allows or designates significant amounts of urban development to occur in rural areas at substantial distances from existing urban areas while leaping over undeveloped lands which are available and suitable for development.

Response: The site is *not* located at the urban fringe; rather it is located within the City of Gainesville's urban core. The mixed-use FLU classification and the site's location in the urban core discourage development in rural areas. Approval of this Ss-CPA encourages other redevelopment within this area, further decreasing the need for urban fringe development.

3. Promotes, allows or designates urban development in radial, strip, isolated or ribbon patterns generally emanating from existing urban developments.

Response: The site is located in the City of Gainesville's urban core. The proposed development promotes a mixture of uses on a single site, and is compatible with adjacent uses, such as multi-family residential and retail.

4. As a result of premature or poorly planned conversion of rural land to other uses, fails adequately to protect and conserve natural resources, such as wetlands, floodplains, native vegetation, environmentally sensitive areas, natural groundwater aquifer recharge areas, lakes, rivers, shorelines, beaches, bays, estuarine systems, and other significant natural systems.

Response: Due to the site's urban setting, no wetlands, floodplains, or other significant natural systems are present nor will any be impacted.

 Fails adequately to protect adjacent agricultural areas and activities, including silviculture, and including active agricultural and silvicultural activities as well as passive agricultural activities and dormant, unique and prime farmlands and soils.

Response: Due to the site's urban setting, no agricultural activities are adjacent to the site nor will any be interupted or discontinued.

6. Fails to maximize use of existing public facilities and services.

Response: The site utilizes existing public facilities and services supplied by Gainesville Regional Utilities (GRU) and the City of Gainesville Public Works Department, in the form of roads, sidewalks, and other services.

7. Fails to maximize use of future public facilities and services.

Response: The site will utilize the City's existing and future public facilities and services.

8. Allows for land use patterns or timing which disproportionately increase the cost in time, money and energy, of providing and maintaining facilities and services, including roads, potable water, sanitary sewer, stormwater management, law enforcement, education, health care, fire and emergency response, and general government.

Response: The site is located in an urban area that is already supported by public facilities and services. Therefore, site redevelopment attributable to this Ss-CPA does not disproportionately increase the cost in time, money, or energy by providing and maintaining these facilities and services.

9. Fails to provide a clear separation between rural and urban uses.

Response: Located in Gainesville's urban core, this site furthers the definition of urban space, as well as releaves development pressure at the urban fringe and in rural areas.

10. Discourages or inhibits infill development or the redevelopment of existing neighborhoods and communities.

Response: The proposed Ss-CPA encourages urban infill through the redevelopment of existing neighborhoods or communities. Redevelopment will significantly improve the site's visual aesthetic and potentially bring additional nonresidential uses to the College Park community.

11. Fails to encourage an attractive and functional mix of uses.

Response: The proposed site is currently occupied by two (2) duplex dwellings that were built between the late 1940's and the 1960's. The proposed Ss-CPA allows a mixture of residential and nonresidential uses adjacent to the NW 13<sup>th</sup> Street corridor. The proposed Ss-CPA allows attractive and functional design features that ensure compatibility with adjacent properties.

12. Results in poor accessibility among linked or related land uses.

Response: The College Park neighborhood has a gridded street network. Sidewalks that link both nonresidential uses on arterial roadways and residential uses within the neighborhood line most streets. The two (2) streets that the site fronts do not have sidewalks, and can therefore be improved to increase pedestrian accessibility and safety within College Park. The approval of this Ss-CPA promotes such improvements.

13. Results in the loss of significant amounts of functional open space.

Response: The site consists of two (2) duplex structures on ±0.25 acres. Therefore, no functional open space currently exists on-site. Due to the site's small size, redevelopment provides minimal opportunity for functional open space.

In addition to the thirteen (13) indicators of urban sprawl section 163.3177(6)(a)9.b identifies eight (8) development pattern or urban form criteria. If four (4) or more of those criteria are met, the presumption is that the amendment discourages urban sprawl. The amendment and corresponding development are found to meet the following four (4) criteria as identified in §163.3177(6)(a)9.b.(I), (II), (III), and (VII).

1. Directs or locates economic growth and associated land development to geographic areas of the community in a manner that does not have an

adverse impact on and protects natural resources and ecosystems. (163.3177(6)(a)9.b(l))

Response: The site is located in Gainesville's urban core, an area characterized by both residential and nonresidential uses. The site is currently developed with two (2) duplexes, and does not contain significant natural resources or ecosystems.

2. Promotes the efficient and cost-effective provision or extension of public infrastructure and services. (163.3177(6)(a)9.b(II))

Response: The site utilizes existing public facilities and services supplied by Gainesville Regional Utilities (GRU) and the City of Gainesville Public Works Department. Any future redevelopment will retain the use of GRU and City infrastructure and services, including centralized water and sewer. The site's proposed mixed-use nature and adjacency to a major transit corridor and proximity to SFC and UF encourages alternative transportation modes in the area. Additionally, reducing single-occupancy vehicle dependency increases the useful lifespan of roadway infrastructure throughout the City of Gainesville and Alachua County.

 Promotes walkable and connected communities and provides for compact development and a mix of uses at densities and intensities that will support a range of housing choices and a multimodal transportation system, including pedestrian, bicycle, and transit, if available. (163.3177(6)(a)9.b(III))

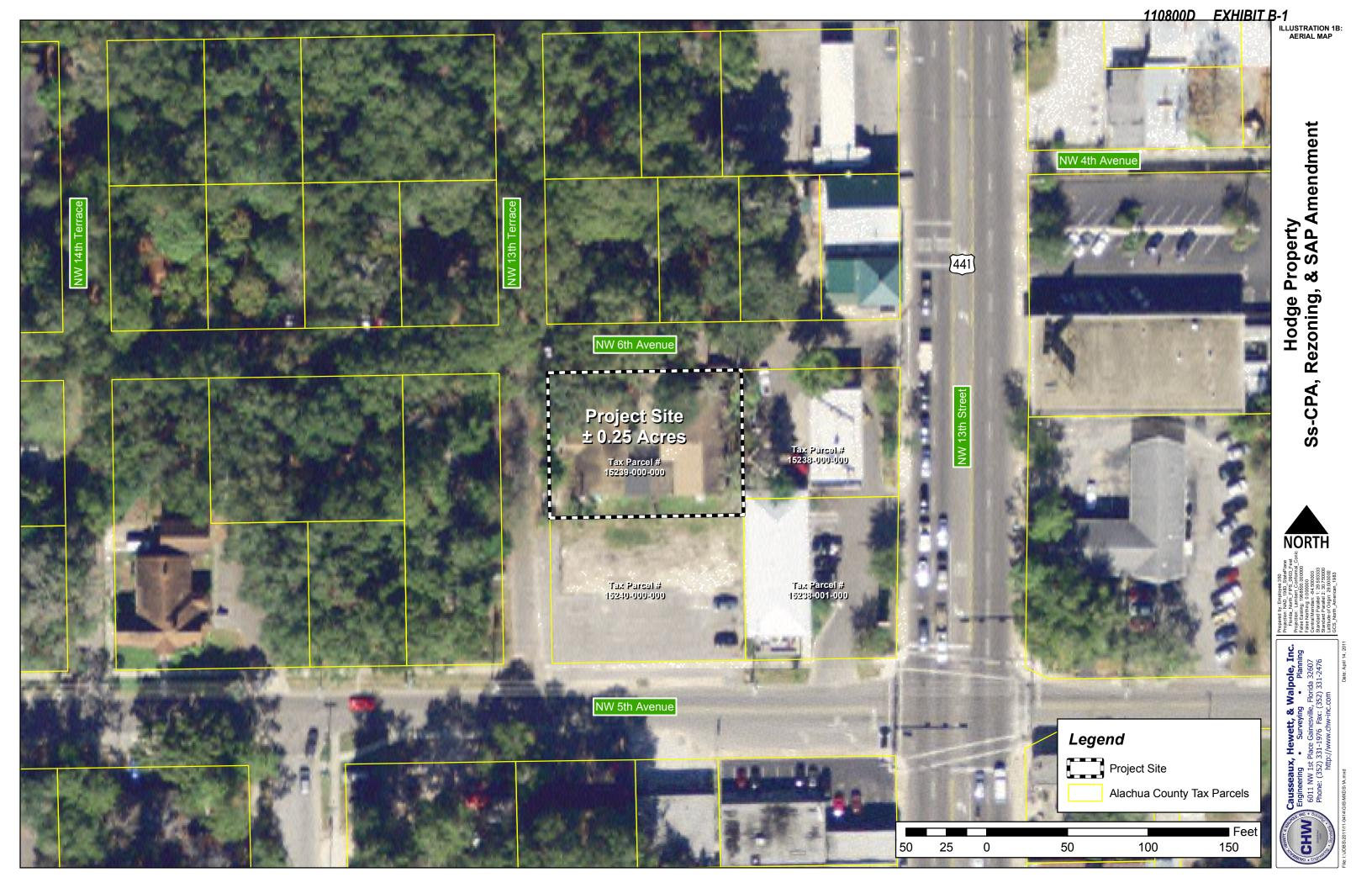
Response: The site is located within the City's urban core and is proximate to a major transit corridor. Additionally, the site is located within an area heavily used by bicyclists and pedestrians. The mixed-use nature of the proposed Ss-CPA allows tenants to work in close proximity to where they live, and provide additional commercial opportunities proximate to the College Park neighborhood.

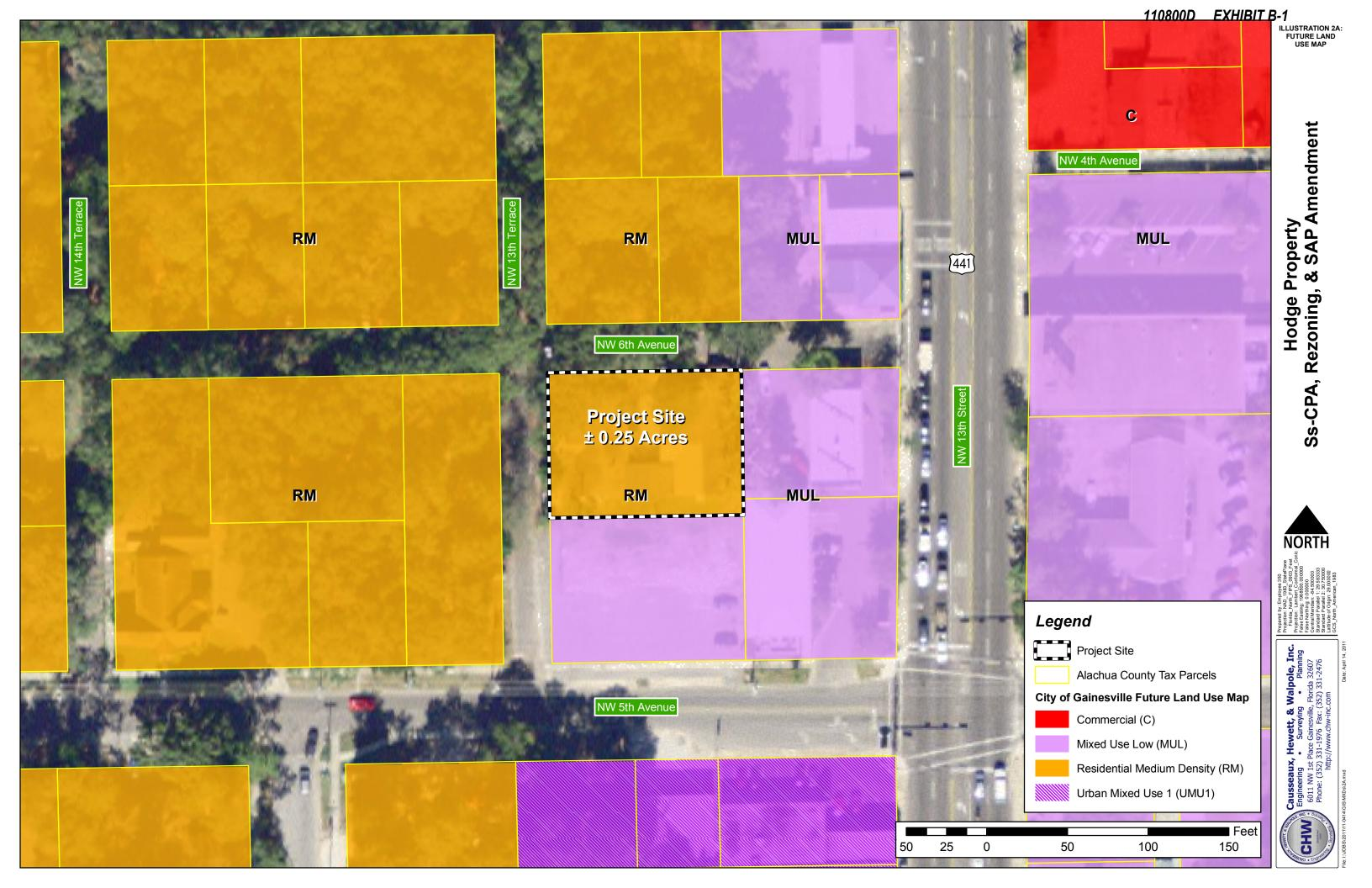
 Creates a balance of uses based upon demands of the residential population for the nonresidential needs of an area. (163.3177(6)(a)9.b(VII))

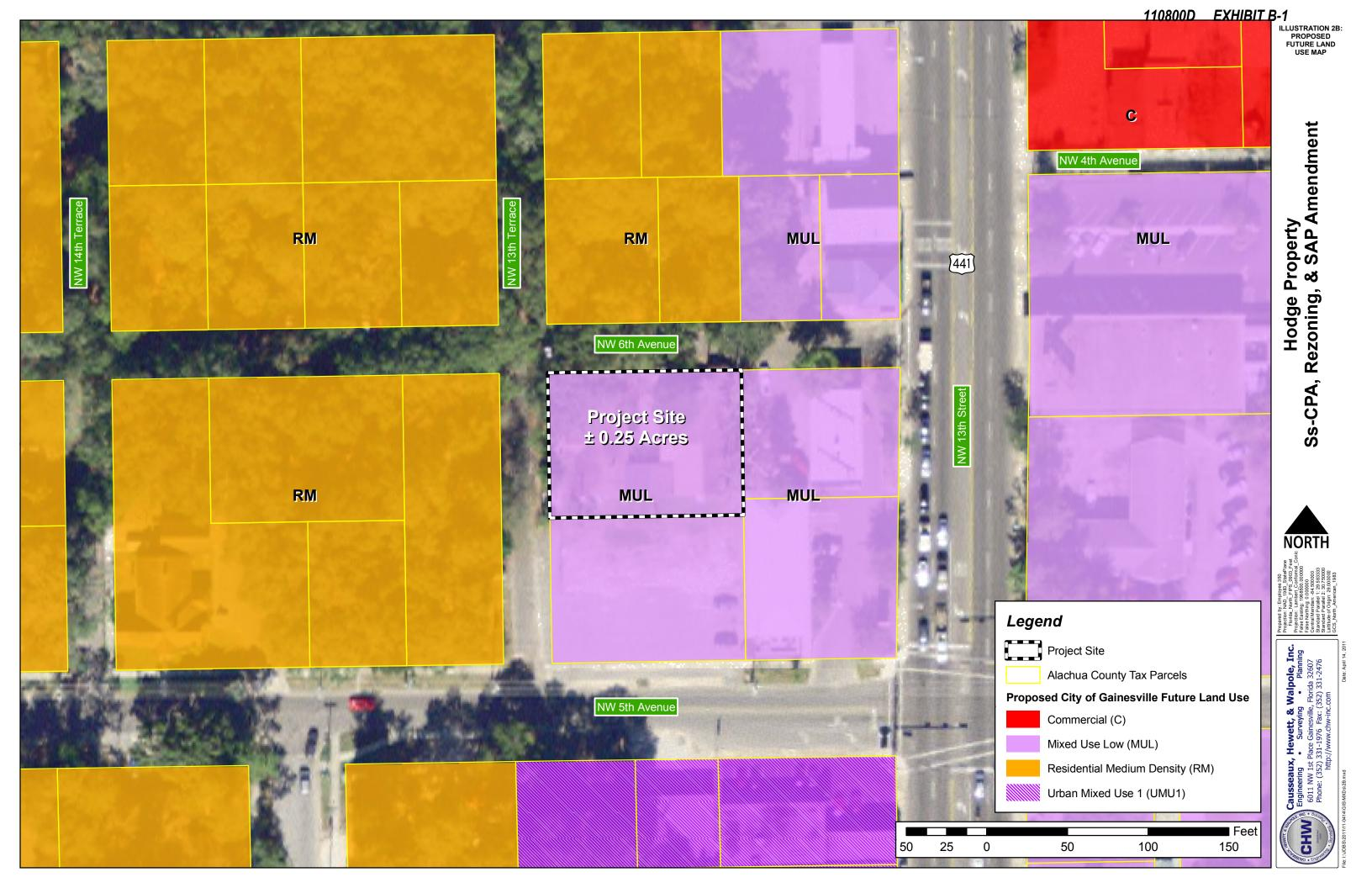
Response: This Ss-CPA provides nonresidential opportunities that are not currently permitted on-site while they are allowed on the remaining three quarters (¾) of the block. The modest additional nonresidential space will likely consist of retail and provide added employment and retail/service opportunities to College Park residents. Site redevelopment will encourage redevelopment of adjacent properties, which further promotes urban infill and redevelopment in the City's core.

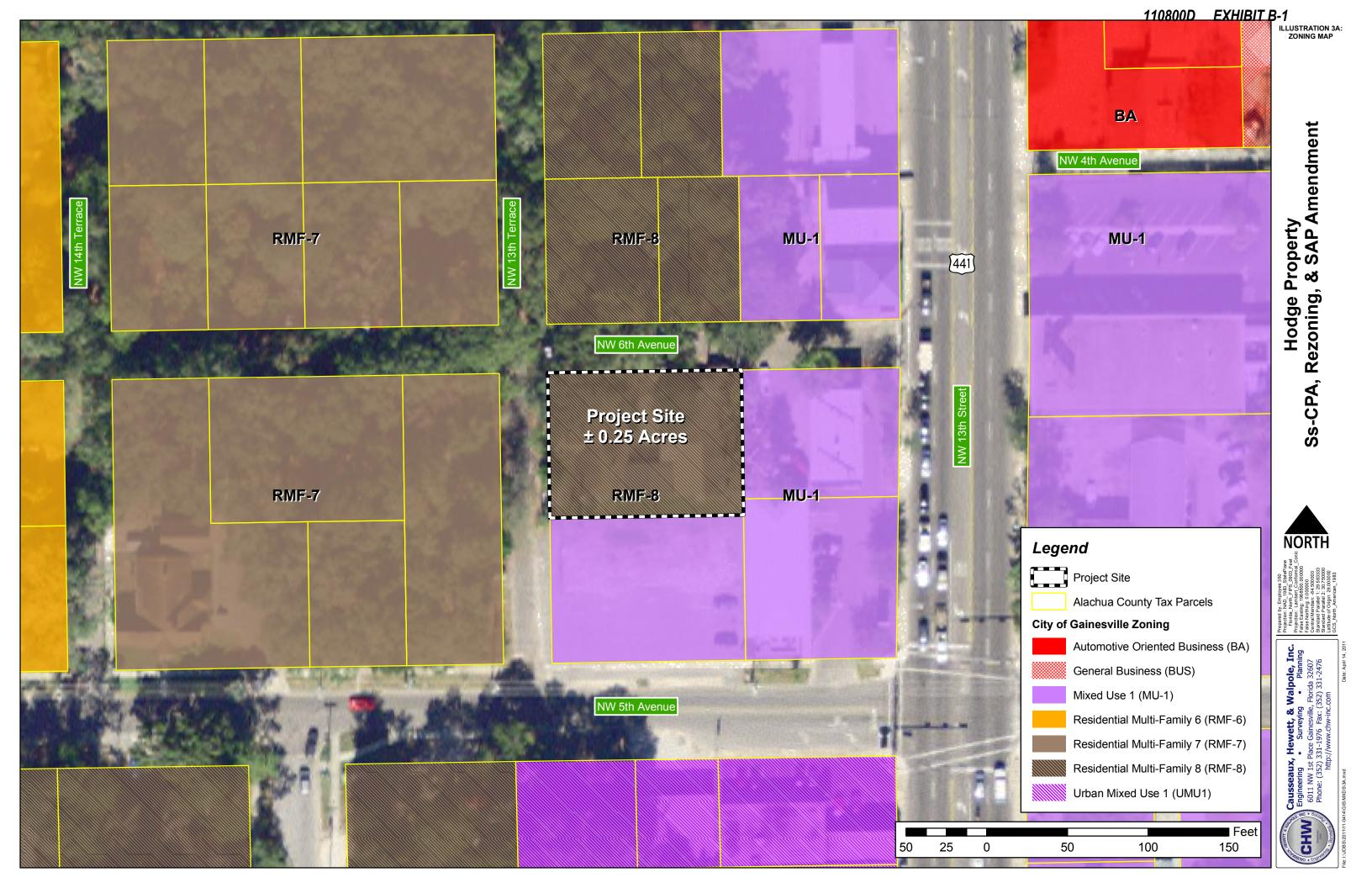
# Application Package Table of Contents

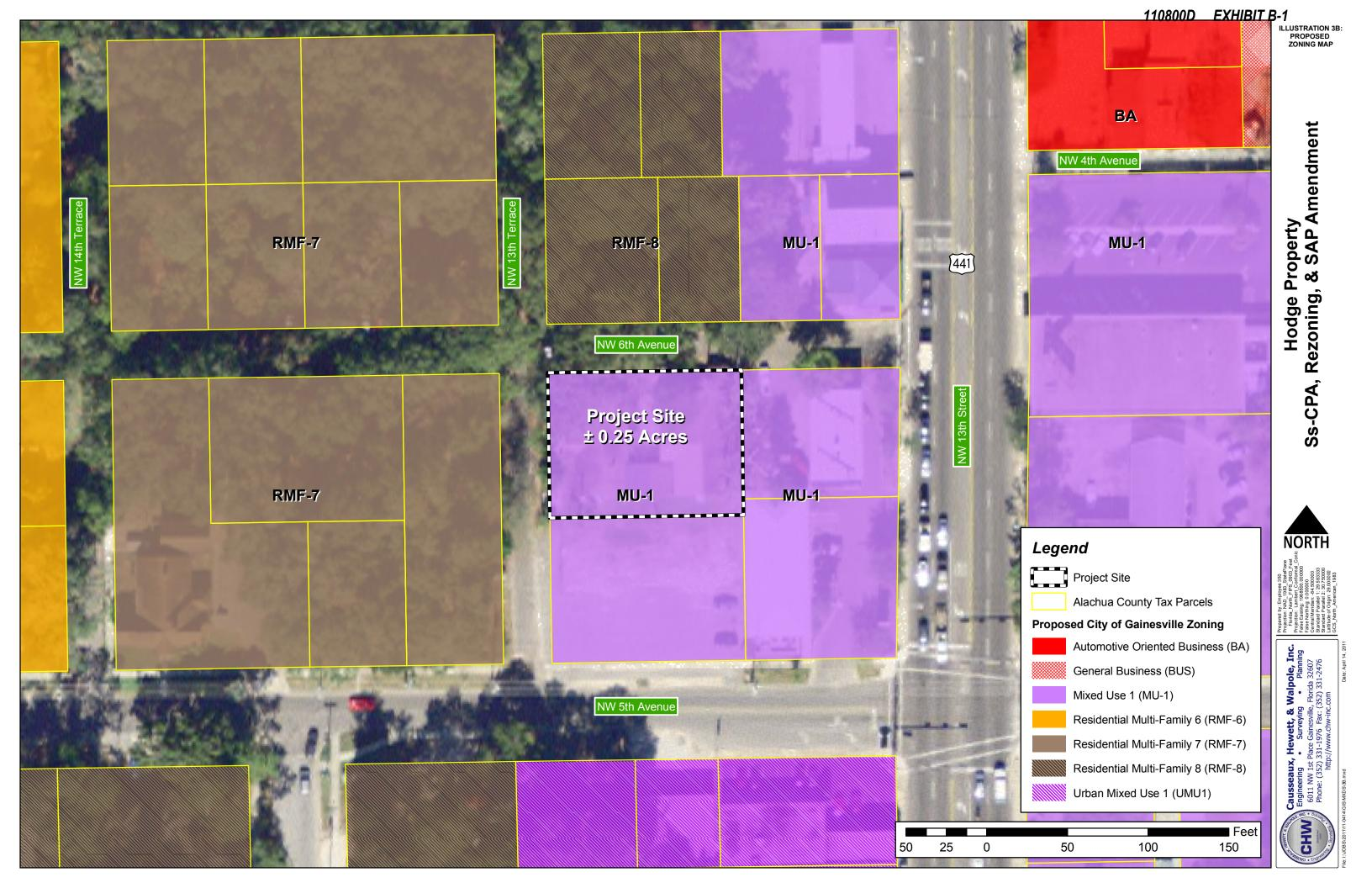
- 1. Cover Letter
- 2. Ss-CPA Application
- 3. Ownership Affidavit
- 4. Legal Description
- 5. Property Deed & Tax Records
- 6. Florida Department of State, Division of Corporations Information
- 7. Directions to Site
- 8. Neighborhood Workshop Materials
- 9. Justification Report
- 10. Map Set

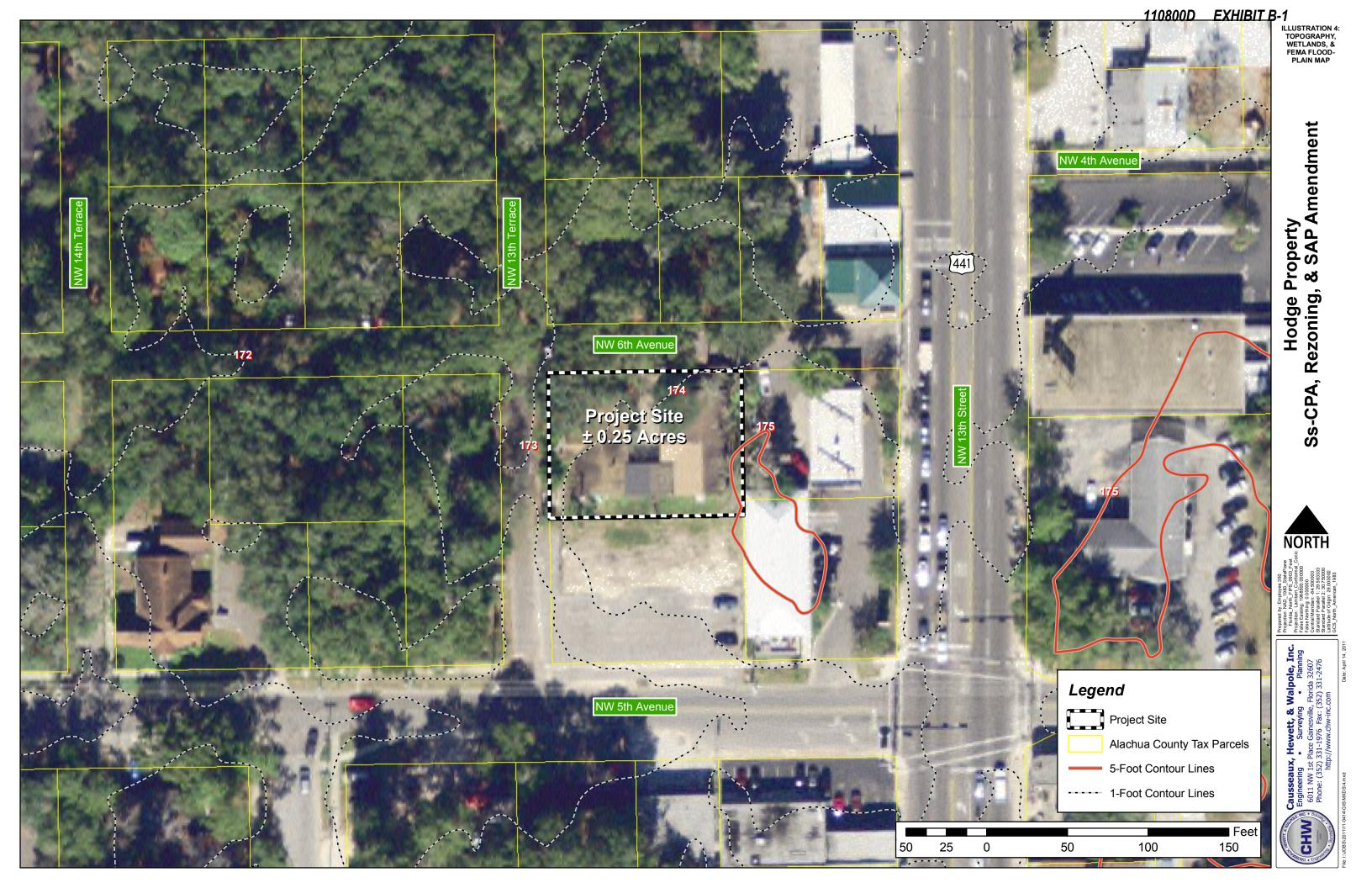


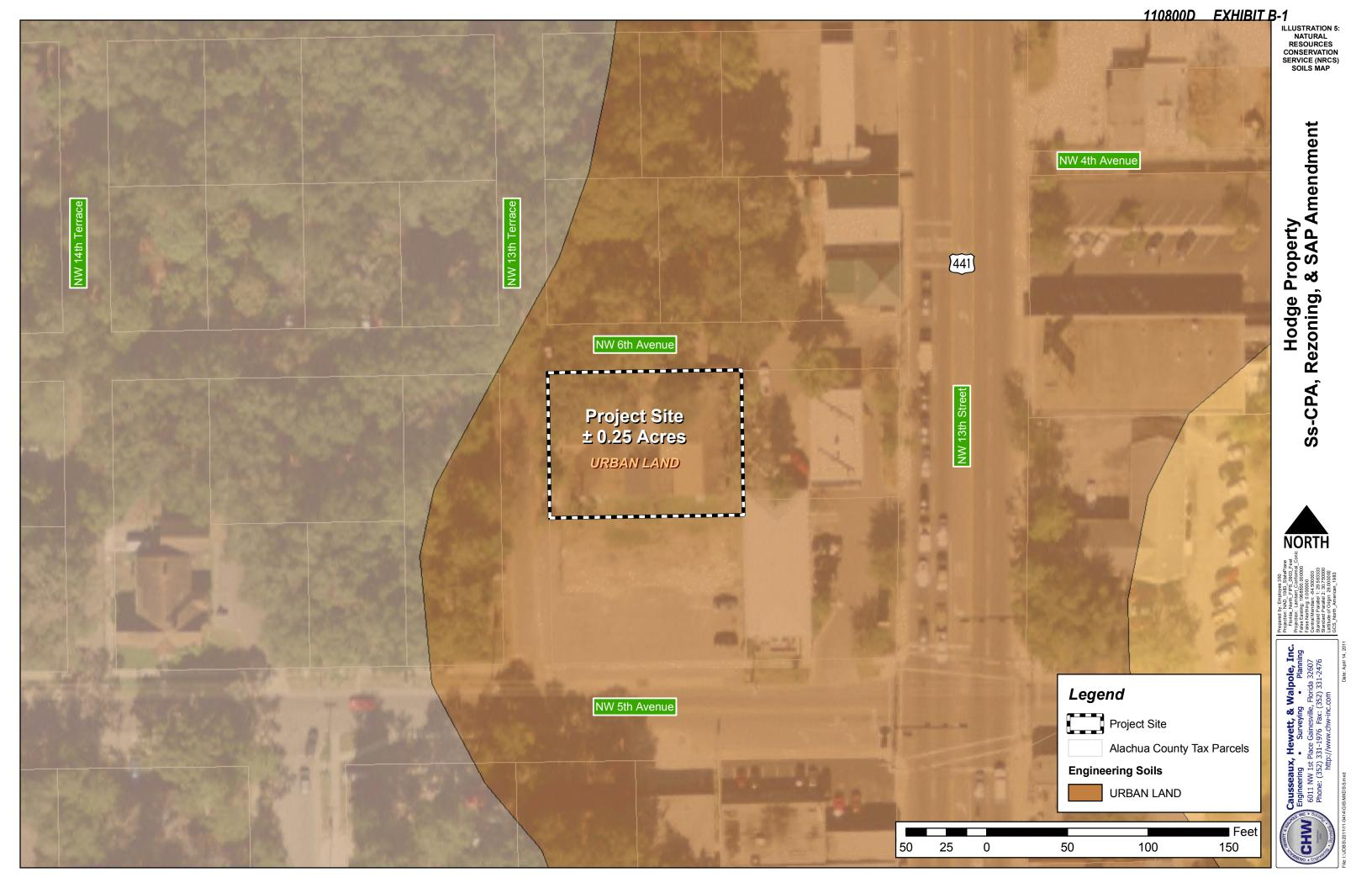
















# APPLICATION—CITY PLAN BOARD Planning & Development Services

OFFICE USE ONLY			
Petition No. <u>PB-12-12-20N</u>			
1 <sup>st</sup> Step Mtg Date:	EZ Fee: \$		
Tax Map No.	Receipt No.		
Tax Map No	K		
Account No. 001-670-6710-1124	(Enterprise Zone) [ ]		
Account No. 001-670-6710-1125	(Enterprise Zone Credit [ ]		

C	Owner(s) of Record (please print)
Name:	Hodge Investments, Ltd.
Address	: 1303 SE 59th Street
	Ocala, FL 34480
Phone: (	352) 376-2692 Fax:
(Additio	nal owners may be listed at end of applic.)

	gent(s), if different lewett, & Walpole, Inc.
Address: 6011 NW 1st	
Gainesville,	FL 32607
Phone: (352) 331-1976	Fax: (352) 331-2476

**Note:** It is recommended that anyone intending to file a petition for amendments to the future land use map or zoning map atlas, meet with the Department of Community Development prior to filing the petition in order to discuss the proposed amendment and petition process. Failure to answer all questions will result in the application being returned to the applicant.

	REQUEST			
Check applicable request(s) below:				
Future Land Use Map []	Zoning Map [ ]	Master Flood Control Map [ ]		
Present designation:	Present designation:	Other [X] Specify: College Park		
Requested designation:	Requested designation:	SAP Master Plan		

	INFORMATION ON PROPERTY
1. Street address:	515 NW 13th Terrace (Alachua County Property Appraiser Information)
2. Map no(s):	
3. Tax parcel no(s)	: 15239-000-000
4. Size of property	0.25 acre(s)

All requests for a land use or zoning change for property of less than 3 acres are encouraged to submit a market analysis or assessment, at a minimum, justifying the need for the use and the population to be served. All proposals for property of 3 acres or more must be accompanied by a market analysis report.

### Certified Cashier's Receipt:

JAN 12 2012 CAF 3394

Phone: 352-334-5022

- 5. Legal description (attach as separate document, using the following guidelines):
  - a. Submit on 8 ½ x 11 in. sheet of paper, separate from any other information.
  - b. May not be included as part of a Purchase Agreement, Contract for Sale, Lease Agreement, Transfer of Title, Warranty Deed, Notice of Ad Valorem Taxes, Print-outs from Property Appraiser's Office, etc.
  - c. Must correctly describe the property being submitted for the petition.
  - d. Must fully describe directions, distances and angles. Examples are: North 20 deg. West 340 feet (not abbreviated as N 20 deg. W 340'); Right-of-Way (not abbreviated as R/W); Plat Book (not abbreviated as PB); Official Records Book 1, page 32 (not abbreviated as OR 1/32); Section 1, Township 9 South, Range 20 East (not abbreviated as S1-T9S-R20E).
  - 6. INFORMATION CONCERNING ALL REQUESTS FOR LAND USE AND/OR ZONING CHANGES (NOTE: All development associated with rezonings and/or land use changes must meet adopted level of service standards and is subject to applicable concurrency requirements.)

nanges equirer	must meet adopted level of service standards and is subject to applicable concurrency nents.)		
A.	What are the existing surrounding land uses?		
	North		
	Residential Medium (RM) & Mixed-Use Low (MUL)		
	South		
	Mixed-Use Low (MUL) & Urban Mixed-Use 1 (UMU-1)		
	East		
	Mixed-Use Low (MUL)		
	West		
	Residential Medium (RM)		
В.	Are there other properties or vacant buildings within ½ mile of the site that have the proper land use and/or zoning for your intended use of this site?		
	NO YES X If yes, please explain why the other properties cannot accommodate the proposed use?		
	See Justification Report for explanation		



C.	C. If the request involves nonresidential development adjacent to existing or residential, what are the impacts of the proposed use of the property on the follow				
	Residential streets				
	See Justification Report				
	Noise and lighting				
	See Justification Report				
D.	Will the proposed use of the property be impacted by any creeks, lakes, wetland native vegetation, greenways, floodplains, or other environmental factors or b property adjacent to the subject property?				
	NO X YES (If yes, please explain below)				
E.	Does this request involve either or both of the following?				
	a. Property in a historic district or property containing historic structures?				
	NO X YES				
	b. Property with archaeological resources deemed significant by the State?				
	NO X YES				
F.	Which of the following best describes the type of development pattern your development will promote? (please explain the impact of the proposed change on the community):				
	Redevelopment X Urban Infill X				
	Activity Center Urban Fringe				
	Strip Commercial Traditional Neighborhood				



Explanation of how the proposed development will contribute to the community.

Please see Justification Report

G. What are the potential long-term economic benefits (wages, jobs & tax base)?Please see Justification Report

H. What impact will the proposed change have on level of service standards?

Roadways

Please see Justification Report for public facilities analysis

Recreation

Please see Justification Report for public facilities analysis

Water and Wastewater

Please see Justification Report for public facilities analysis

Solid Waste

Please see Justification Report for public facilities analysis

Mass Transit

Please see Justification Report for public facilities analysis

I. Is the location of the proposed site accessible by transit, bikeways or pedestrian facilities?

NO \_\_\_\_

YES X (please explain)

Please see the Justification Report for additional explanation



#### **CERTIFICATION**

The undersigned has read the above application and is familiar with the information submitted. It is agreed and understood that the undersigned will be held responsible for its accuracy. The undersigned hereby attests to the fact that the parcel number(s) and legal description(s) shown in questions 3 and 5 is/are the true and proper identification of the area for which the petition is being submitted. Signatures of all owners or their agent are required on this form. Signatures by other than the owner(s) will be accepted only with notarized proof of authorization by the owner(s).

Owner of Record	Owner of Record
Name:	Name:
Address:	Address:
Phone: Fax:	Phone: Fax:
Signature:	Phone: Fax: Signature:
Owner of Record Name:	Owner of Record
Address:	Name:
Address.	Address:
Phone: Fax:	Phone: Fax:
Signature:	Signature:
Ourse	Crary Signature  1 - (2 - 2012
Owne	$\frac{1}{2} - \frac{20}{2}$
Date	
STATE OF FLORDIA COUNTY OF <b>Alachua</b>	<u>.</u>
Sworn to and subscribed before me this 12th.	day of <u>January</u> 20 <u>12</u> by (Name)
Notary Public State of Florida Kelly Jones Bishop My Commission EE057502 Expires 02/04/2015 Signa	elly bus Bing 8 11 12 Am ture - Notary Public
Personally Known CR Produced Identification	_(Type)
TL—Applications—djw	PLANNING DIVISION

## **AFFIDAVIT**

Hodge Investments, Lt	d.					
Owner(s)			Application Number			
Causseaux, Hewett, &	Walpole, Inc.					
Appointed Agent(s)		***************************************				
15238-000-000, 15238 15240-000-000	-001-000, 15239-0	00-000, and	6	10	20	
Parcel Number(s)	Alterial and a second and the state of the s		Section	Township	Range	
Comprehensive Plan A Development Plan App		ing, Special Area	a Plan Map	Amendment,	and	
Type of Request		***************************************				
I (we), the property owner(s) o	f the subject property, be	ing duly sworn, depos	e and say the fo	llowing:		
1. That I am (we are) the	owner(s) and record title	holder(s) of the prope	erty described in	1 the attached legal	description;	
	2. That this property constitutes the property for which the above noted land use request is being made to the City of Gainesville City Commissioners;				the City of	
3. That I (we), the unders any agreement(s), and aforementioned land u	signed, have appointed, as other documents necessa se request;	nd do appoint, the abo ry to effectuate such a	ove noted perso greement(s) in t	n(s) as my (our) ag the process of purs	ent(s) to execute uing the	
4. That this affidavit has subject request;	been executed to induce t	the City of Gainesville	City Commissi	oners to consider a	and act on the	
5. That I (we), the unders	signed authority, hereby c	certify that the foregoin	ng statements ar	ce true and correct.		
Owner (Signature)	Hol	Owner (Si	onature)			
STATE OF FLORIDA	SWORN	AND SUBSCRIBED	,	ETHIS 124	L Day	
COUNTY OF ALACHUA	of Ja		) I Q		, DAT	
Notary Public State of Flor Kelly Jones Bishop My Commission EE05750 Expires 02/04/2015	BY Ke	meth Hod arecersonally ced_	RNOWN TO	ME OR HAS/H/ —— (N) AS IDENITIF		
(SEAL ABOVE)		·		6678	9 10 11 12 A	
Colley Sone	s Bishap	EE	05750	2 (3) RI		
Name of Notalty typed, print	ed or stamped	Commiss	ion Number	PLAN	NING DIVISION	

#### LEGAL DESCRIPTION

Section thirty five (35), Township nine (9) South, Range seventeen (17) East, Alachua County, Florida.

Also:

That part of the South Quarter (S1/4) of Section twenty six (26), lying East of State Road No. 235, all in Township nine (9) South, Range seventeen (17) East, Alachua County, Florida.

Less the following tract of land:

A tract of land situated in Section 35, Township 9 South, Range 17 East, Alachua County, Florida, said tract of land being more particularly described as follows: Commence at the Southwest corner of Section 35, Township 9 South, Range 17 East, and run North 02 degrees 59 minutes 20 seconds East, along the West line of said Section 35, 50.00 feet to the northerly right of way line of S.R. No. 26 and the point of beginning; thence continue North 02 degrees 59 minutes 20 seconds East, along the West line of said Section 35, 4005.51 feet; thence run South 86 degrees 20 minutes 01 seconds East, 2639.38 feet, thence run South 03 degrees 07 minutes 15 seconds West, 1343.61 feet; thence run South 86 degrees 30 minutes 47 seconds East, 2536.25 feet; thence run South 03 degrees 15 minutes 11 seconds West, 2623.45 feet to the northerly right of way line of said S.R. No. 26; thence run North 86 degrees 50 minutes 49 seconds West along the northerly right of way line of said S.R. No. 26, 5160.19 feet to the point of beginning; said tract of land containing 394.541 acres, more or less.

