# LEGISLATIVE # 110642B









#### **Planning and Development Services**

# Ordinance 110642 Text Changes to the UMU-2 Zoning District

May 17, 2012



### VILLE Overview

 Petition PB-11-89 TCH approved by City Commission 2/16/12

- Changes to UMU-2 zoning district
  - Changes/Corrections to existing UMU-2 district regulations
  - Changes to add regulations for the Urban Village



### **Commission Motion**

- Approve Petition PB-11-89 TCH and consider adding:
  - Definition of building frontage
  - Urban walkways dimensions to the Dimensions Table
  - Clarification about prohibiting driveways/surface parking between urban walkways and buildings



### **Building frontage**

- Added Building frontage definition
- Added Administrative Modification provision for meeting building frontage percentage



### Building frontage definition

- Length of building façade within a development that fronts on a required street or urban walkway
- Regulated as a % of the building façade that must meet the build-to line
- Measured at the ground floor level
- Minor insets up to 5 feet in depth for architectural interest/articulation meet build-to line requirements



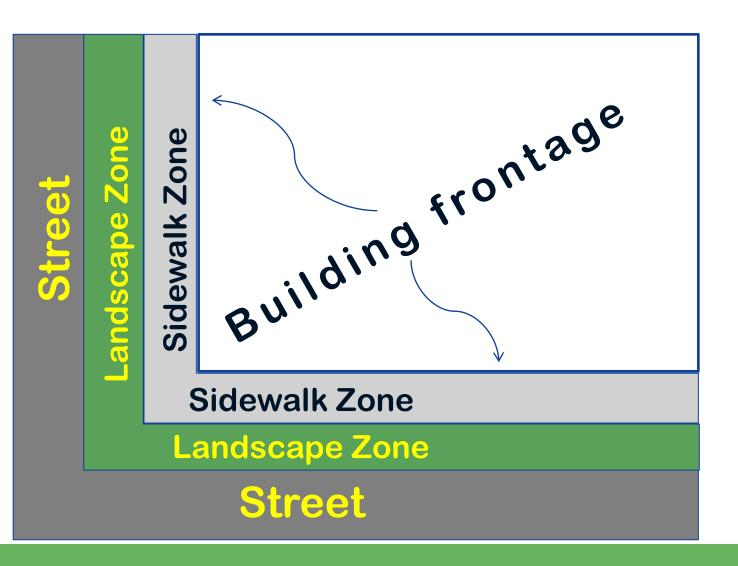
### **Building Frontage 70%**



**Build to Line – 100'** 




# Corner Lot Building Frontage







# Meets ground-floor requirement





### GAINE VILLE Minimal Inset Example every path starts with passion FLORIDA





# Administrative Modification: Building frontage

- Allowance for insets for pedestrian forecourts, courtyards, plazas, cafes or other public outdoor gathering areas
- Up to 20 feet in length; greater than 5 feet in depth and up to 10 feet in depth
- Insets for high quality heritage trees up to required area to protect the tree



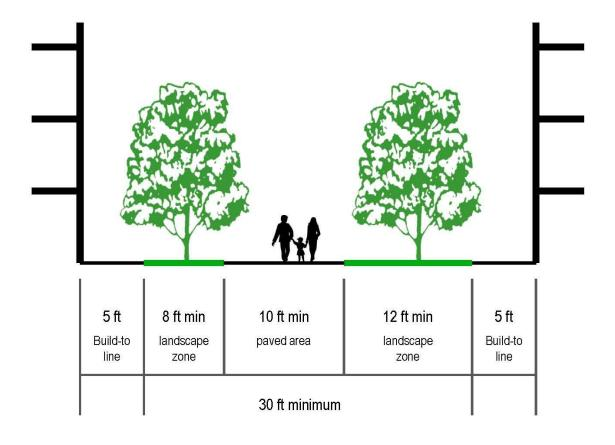
## Definition of pedestrian 110642B forecourt

• Inset along the building frontage façade for pedestrians (may be for building entry, seating area, landscape area, garden area, art or sculpture display, or fountains.



### GAINE VILLE Pedestrian Forecourt





urban walkway type: standard




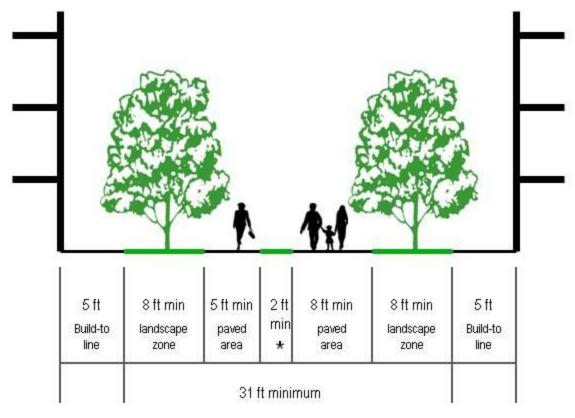
### GAINE VILLE Urban Walkway Standard 110642B CITY OF GAINE VILLE Levery poth Storts with possion FLORIDA





### GAINE VILLE Urban Walkway Standard 110642B CITY OF GAINE VILLE Levery poth Storts with possion FLORIDA





urban walkway type: boulevard style

\*Landscaping area and stormwater allowed in area



# Urban Walkway Boulevands Style





### (d)(2)f. amended

Clarification that for urban walkways:

- Driveways not allowed between an urban walkway and a building
- Surface parking not allowed between an urban walkway and a building



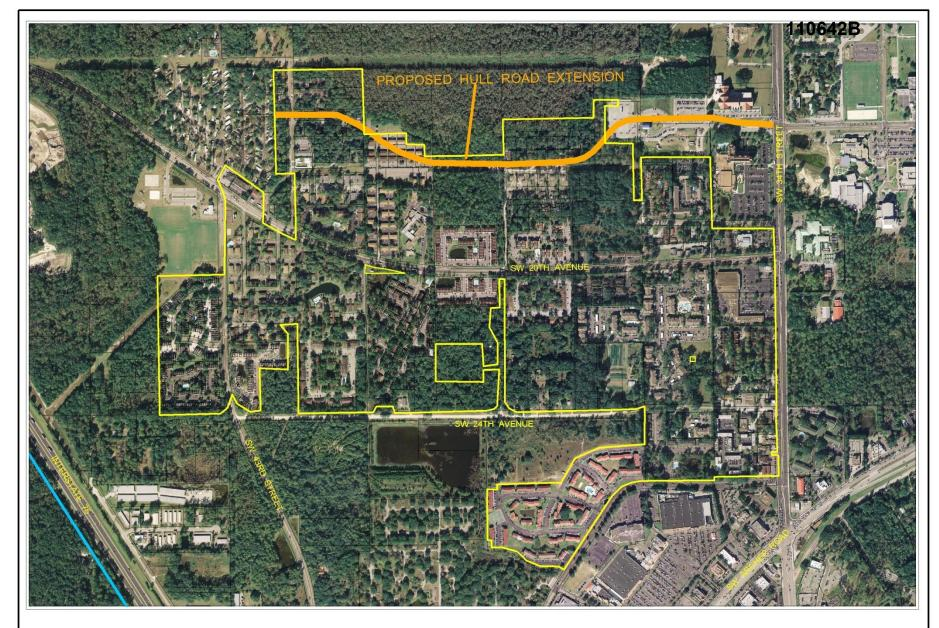
### **Other Changes**

- New definition of structured parking
- New definition of surface parking
- Formula for calculating bicycle parking changed because the original formula created excess bicycle parking



### Urban Village Example

 Staff created a prototype development to visualize the regulations in the Urban Village

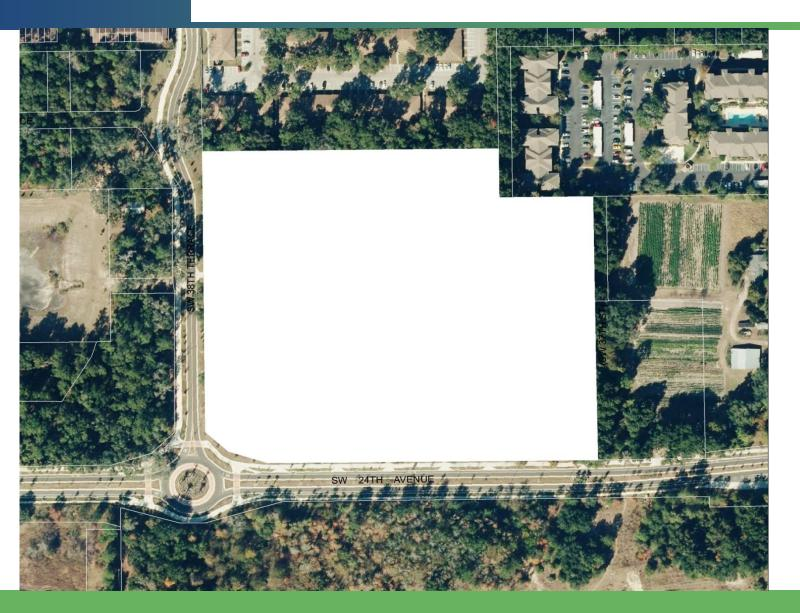




**District Boundary - Urban Village** 



### GAINE VILLE Sample site: 14.2 acres













### GAINE VILLE SW 38<sup>th</sup> Terr./SW 24<sup>th</sup> Ave.





### GAINE VILLE SW 38<sup>th</sup> Terrace View





### GAINE VILLE SW 38<sup>th</sup> Terr./new street





### GAINE VILLE New north Street frontage New north Street frontage





### GAINE VILLE New street/new street





#### GAINE VILLE New street east frontage 110642B





### GAINE VILLE SW 24<sup>th</sup> Ave./New street (E.)






### GAINE VILLE SW 24<sup>th</sup> Ave. frontage





### GAINE VILLE Urban Walkway: Standard 110642B CITY OF GAINE VILLE Levery poth Storts with possion FLORIDA







# Internal drive around parking garages






# Service Road for utilities representation service





### Transit stop with pullout 110642B





### Bio-swale for water quality





### GAINE VILLE Parking garage Parking garage





### Recommendation

### Approve Ordinance 110642