LEGISLATIVE # 120227G





Planning and Development Services

PB-12-61 CPA Update Conservation, Open Space & Groundwater Recharge Element

Sept. 6, 2012 City Commission Legislative No. 120227 Presentation by Dean Mimms, AICP



Background

- Updating of CON Element needed to comply w/2011 legislation (HB 7207)
- Other changes for consistency w/previous statutory chgs, clarity, succinctness, nonduplication w/other Elmts, and to reflect updated data & current programs
- Updated associated maps of FLUE map series, deleted General Soil Map (incorp'd by reference)







- Updated Con GOPs and FLUE maps for adoption
- Updated Data & Analysis (not for adoption)





 Updated text re: wetlands (1.1.1 b.), water quality (2.2.5), water quality & quantity (Obj 2.3 and policies), water shortage emergencies, groundwater recharge, protection of significant plants, animals, habitats in City-owned parks/open space (2.4.7), and coord'g w/agencies to conserve significant nat'l communities (2.4.8)



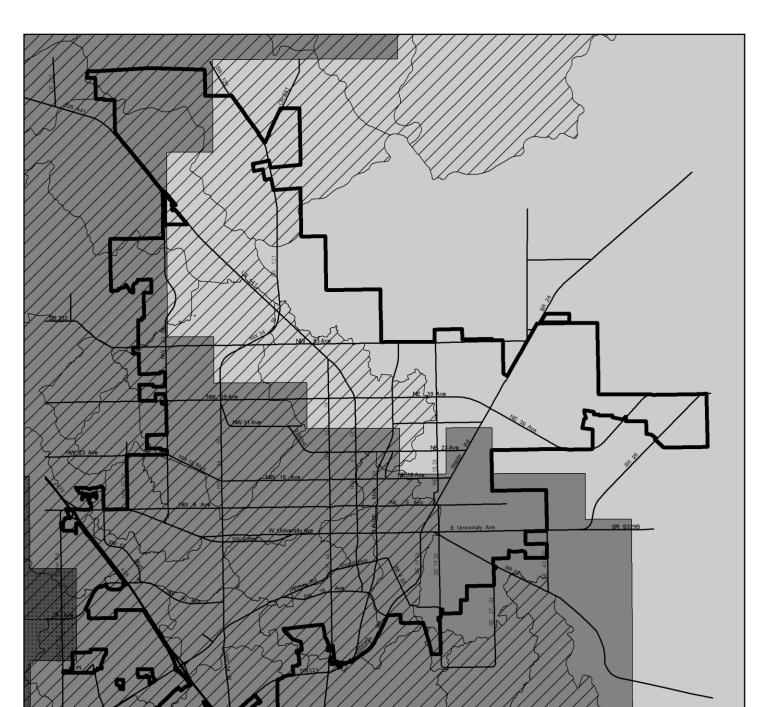
Highlights

- Updated policies re: air quality (Obj. 2.5)
- Added text re: energy conservation (Obj. 2.6, Policy 2.6.1)
- Updated text re: tree regulations Obj.
 3.1, Policies 3.1.4, 3.1.7), added
 "Florida-friendly landscaping" to 3.1.2





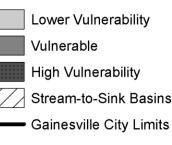
- New policies re: Payne's Prairie Sheet Flow Restoration (4.1.1), and Cabot/Koppers Superfund Site (4.1.5)
- New Policy 1.2.2 registry of City properties for conservation, recreation, or cultural purposes



ENVIRONMENTALLY SIGNIFICANT LAND & RESOURCES

Floridan Aquifer High Rech Area

Legend



Note: High aquifer recharge areas a stream-to-sink basins where the Flor aquifer system is Vulnerable or has Vulnerability.

Source:

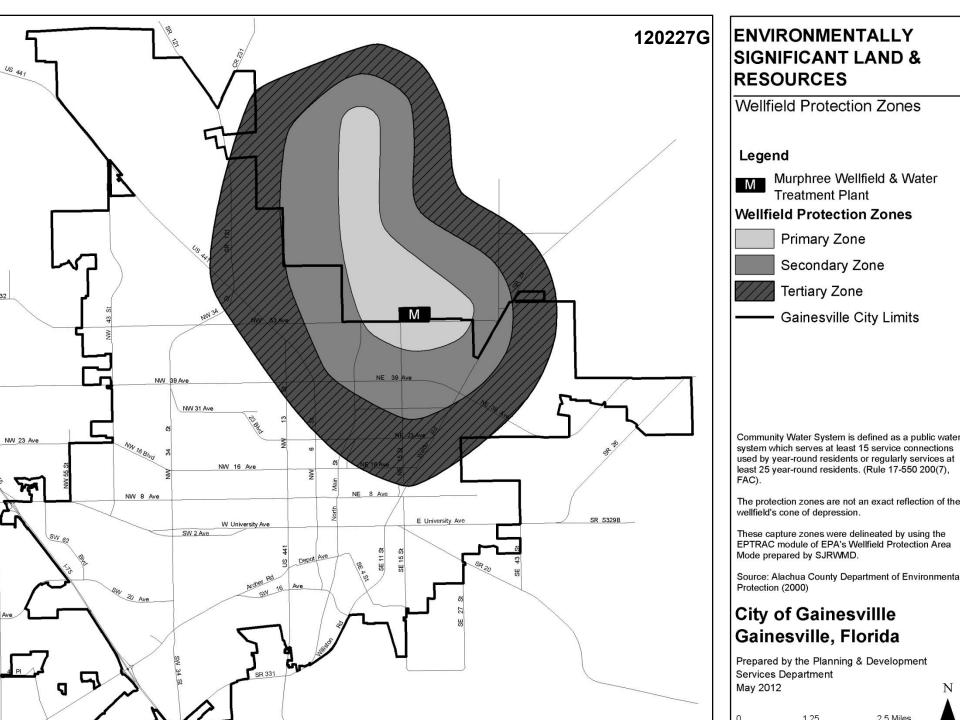
Base Layer used to produce the Stream-to-Sin Layer (FDEP, 1998)

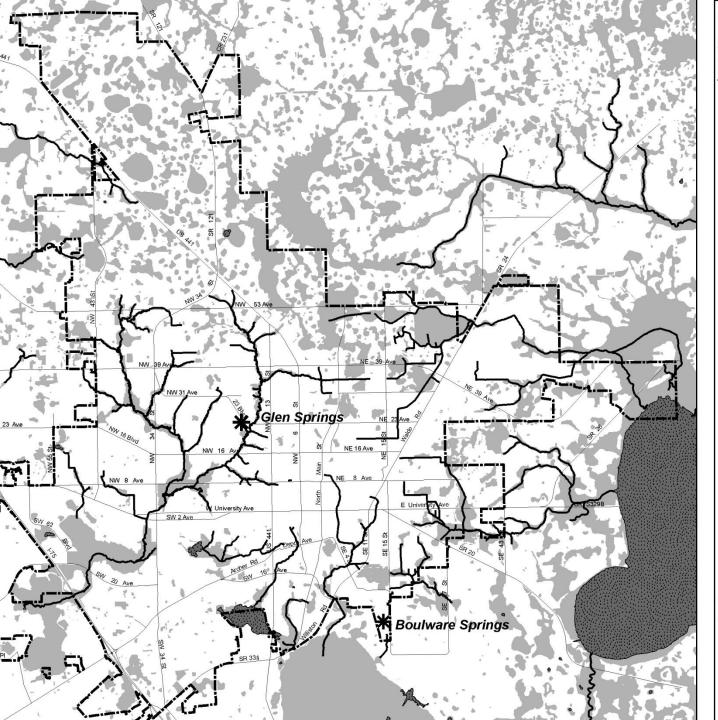
Generalization of Alachua County (Floridan) Ac Vulnerability Assessment Results (Advanced G Inc., 2008)

This map and the spatial data it contains are for reference use only. For more information, conta City of Gainesville.

City of Gainesvillle Gainesville, Florida

Prepared by the Planning & Development Services Department






ENVIRONMENTALLY SIGNIFICANT LAND & RESOURCES Surface Waters & Wetlands

120227G

Legend



Original Source Data: Wetlands & Lakes: SJRWMD digital files (sjlu95.shp, wetlands= LU6000-6999 and lakes=LU5200 Alachua County, Composite Wetlands shapefile

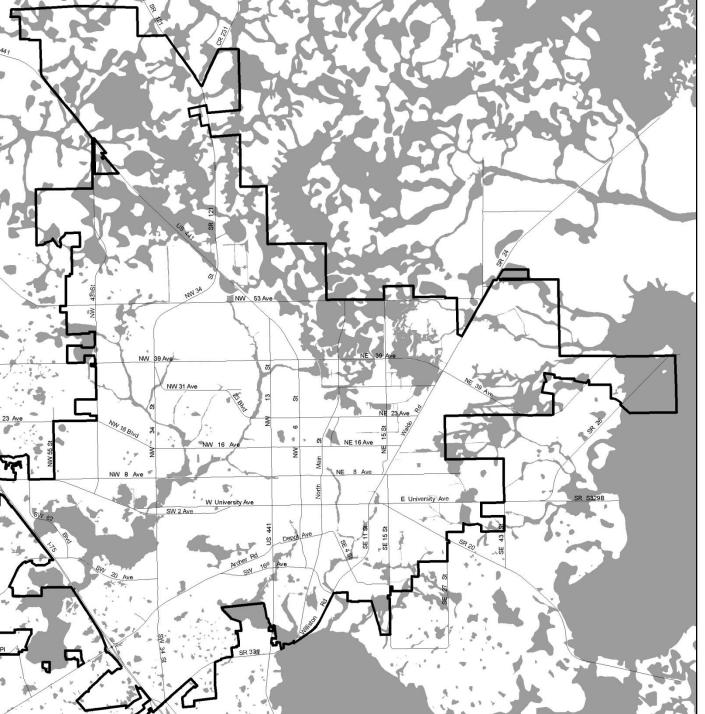
0

City of Gainesville Gainesville, Florida

Prepared by the Planning & Development Services Department May 2012

1.5	3 Miles

N



FUTURE LAND USE ELEMENT 100-year Flood Plain 120227G Legend 100-year Flood Plain Gainesville City Limits

Source: Federal Emergency Management Administration (FEMA) Flood Insurance Rate Maps (FIRMs), 2004. 100-year Flood Plain based on FEMA categories A and AE.

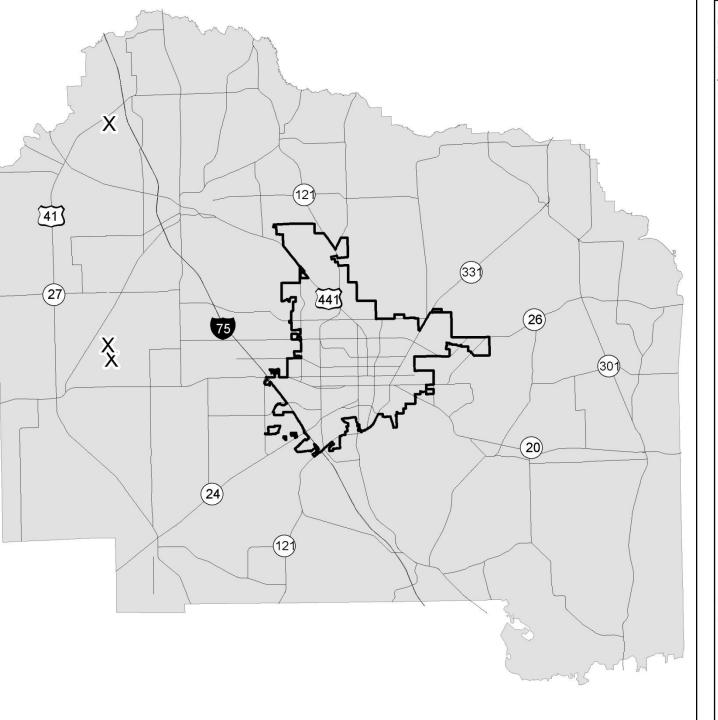
This map is for general reference use only. For more information, please contact the City of Gainesville.

City of Gainesville Gainesville, Florida

Prepared by the Planning & Development Services Department May 2012

1.5

3 Miles



CONSERVATION, OPEN SPACE, & GROUNDWATER RECHARGE ELEMENT

Active Mine Sites

120227G

Legend

X Limestone Mine Site

Gainesville City Limits

Alachua County

Note: There are no active mine sites inside the City of Gainesville City Limits. Source: Florida Department of Environmental Protection (FDEP) shapefile, 2006

City of Gainesville Gainesville, Florida

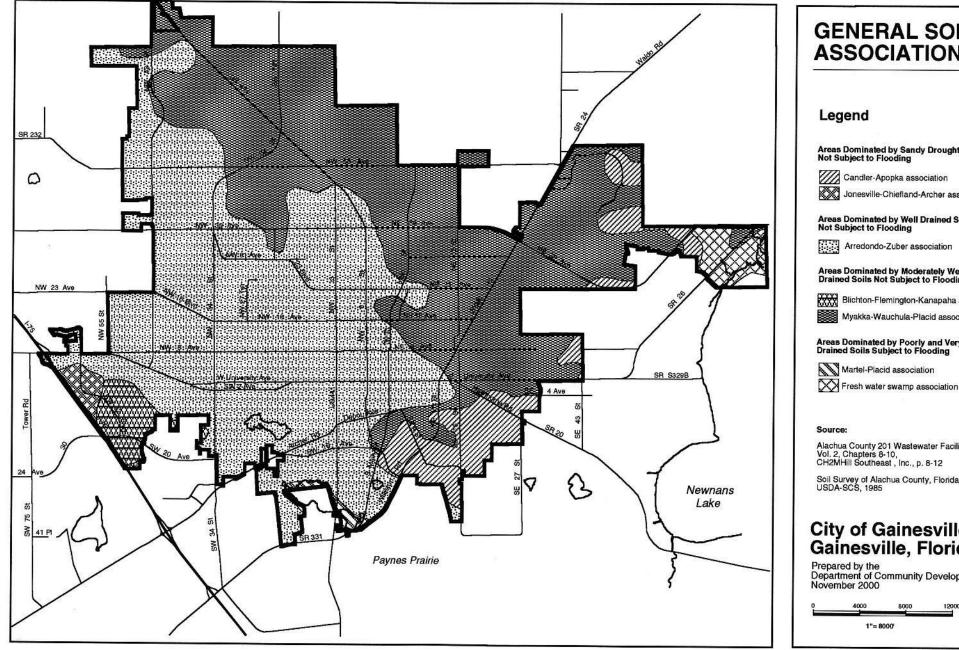
0

Prepared by the Planning & Development Services Department May 2012

3	6 Miles	

T TOPOSEU TOT DETETION

120227G





Recommendation

120227G

City Plan Board to City Commission: Approve Petition PB-12-61 CPA Plan Board voted 5:0

Staff to City Commission: Approve Petition PB-12-61 CPA

Staff to City Plan Board: Approve Petition PB-12-61 CPA