LEGISLATIVE # 120304A

ORDINANCE	NO. 120304	

1	
2	
3	

An ordinance amending the Zoning Map Atlas of the City of Gainesville, Florida, by rezoning approximately 44 acres of property generally located north of SW 18th Place, west of SW 38th Terrace, east of SW 40th Terrace, and south of SW 9th Place, as more specifically described in this ordinance, from the Alachua County zoning categories of Agriculture (A) and Multiple family, high density (R-3) to the City of Gainesville zoning categories of Conservation (CON) and Urban mixed-use district 2 (UMU-2); providing directions to the City Manager; providing a severability clause; providing a repealing clause; and providing an effective date.

WHEREAS, notice was given as required by law that the Zoning Map Atlas of the City of Gainesville, Florida, be amended by rezoning certain property from the Alachua County zoning categories of Agriculture (A) and Multiple family, high density (R-3) to the City of Gainesville zoning categories of Conservation (CON) and Urban mixed-use district 2 (UMU-2); and

WHEREAS, notice was given as required by law and a public hearing was held by the
City Plan Board on August 23, 2012; and

WHEREAS, pursuant to law, an advertisement no less than two columns wide by 10 inches long was placed in a newspaper of general circulation and provided the public with at least seven (7) days advance notice of the first public hearing to be held in the City Hall Auditorium, First Floor, City Hall, City of Gainesville; and

WHEREAS, a second advertisement no less than two columns wide by 10 inches long was placed in the aforesaid newspaper and provided the public with at least five (5) days advance notice of the second public hearing; and

DRA	FT	11/1	/1	2

1	WHEREAS, the public hearings were held pursuant to the notices described above at
2	which hearings the parties in interest and all others had an opportunity to be and were, in fact,
3	heard; and
4	WHEREAS, the City Commission finds that the rezoning of the property described
5	herein will be consistent with the City of Gainesville Comprehensive Plan when City of
6	Gainesville Ordinance No. 120303 becomes effective as provided therein.
7	NOW, THEREFORE, BE IT ORDAINED BY THE CITY COMMISSION OF THE
8	CITY OF GAINESVILLE, FLORIDA:
9	Section 1. The Zoning Map Atlas of the City of Gainesville is amended by rezoning the
10	following property from the Alachua County zoning categories of Agriculture (A) and Multiple
11	family, high density (R-3) to the City of Gainesville zoning categories of Conservation (CON)
12	and Urban mixed-use district 2 (UMU-2):
13 14 15 16 17 18	The existing Alachua County zoning categories on the property are depicted on the map attached as Exhibit "A" and made a part hereof as if set forth in full. The new City of Gainesville zoning categories on the property are depicted on the map attached as Exhibit "B" and made a part hereof as if set forth in full. (Note: The line dividing the CON zoning from the UMU-2 zoning is a westerly extension of the northern right-of-way of SW 16 th Avenue.)
20	Section 2. The City Manager is authorized and directed to make the necessary changes to
21	the Zoning Map to comply with this ordinance.
22	Section 3. If any word, phrase, clause, paragraph, section or provision of this ordinance
23	or the application hereof to any person or circumstance is held invalid or unconstitutional, such
24	finding shall not affect the other provisions or applications of this ordinance that can be given
25	effect without the invalid or unconstitutional provision or application, and to this end the
26	provisions of this ordinance are declared severable.
27	Section 4. All ordinances, or parts of ordinances, in conflict herewith are to the extent of

DRAFT 11/1/12

1	such conflict hereby repealed.					
2	Section 5. This ordinance shall	become effective immediately upon	on final adoption			
3	however, the rezoning shall not become effective until the amendment to the City of Gainesville					
4	Comprehensive Plan adopted by Ordinance No. 120303 becomes effective as provided therein.					
5						
6						
7	PASSED AND ADOPTED this	day of	, 2012			
8						
9						
10						
11		CRAIG LOWE				
12		MAYOR				
13						
14						
15	ATTEST:	APPROVED AS TO FORM ANI	LEGALITY:			
16						
17	_	_				
18	Ву:	By:	T-1-1-1-1-1-1-1-1-1-1-1-1-1-1-1-1-1-1-1			
19	KURT LANNON	NICOLLE M. SHALLEY				
20	CLERK OF THE COMMISSION	CITY ATTORNEY				
21						
22 23	This ordinance passed on first reading this	day of	, 2012.			
24	This oranidate passed on this redding this _		,			
25	This ordinance passed on second reading the	is day of	, 2012.			

City of Gainesville Zoning Districts

UMU-2 Urban Mixed Use 2 (UMU-2: 10 to

100 units/acre; & up to 25 additional

du/acre by special use permit)

CON Conservation ED Education

Exhibit "A"

to Ordinance

No.

120304

MU2 12-30 units/acre mixed use medium

intensity

RMF5 12 units/acre single-family/multiple

family residential

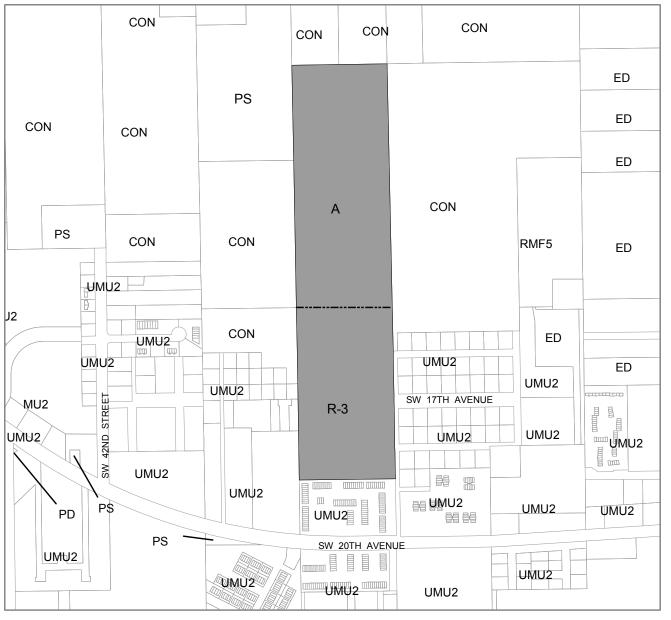
PS Public services and operations

Alachua County Zoning Districts

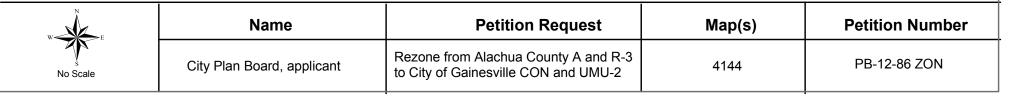
A Agriculture
PD Planned Development
R-3 14-24 units/acre Multiple
family residential

Division line between two zoning districts





EXISTING ZONING



City of Gainesville Zoning Districts

UMU-2 Urban Mixed Use 2 (UMU-2: 10 to

100 units/acre; & up to 25 additional

du/acre by special use permit)

CON Conservation ED Education

MU2 12-30 units/acre mixed use medium

intensity

RMF5 12 units/acre single-family/multiple

family residential

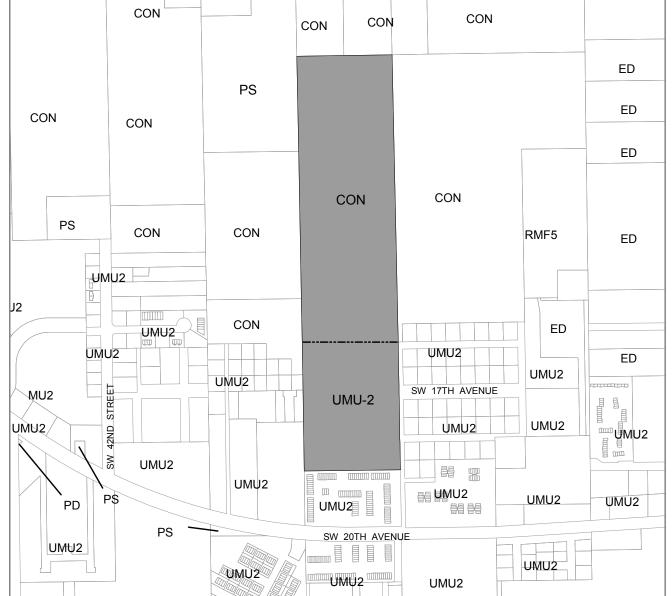
PS Public services and operations

Alachua County Zoning Districts

PD Planned Development

____ Division line between two zoning districts





PROPOSED ZONING

