#### **PROPOSED CHANGES**

- INCREASE BUILDING S.F. 665,000 S.F. TO 950,000 S.F.
- INCREASE GARAGE S.F. 350,000 S.F. TO 380,000 S.F.
- INCREASE RESIDENTIAL UNITS 490 TO 500
- SPECIFY MAX. HOTEL ROOMS 250
- INCREASE USABLE OPEN SPACE FROM 31% TO 44% OF SITE
  - INCREASE BUILDING STORIES FROM 8' TO 10' AND BUILDING HEIGHT FROM 95' TO 110'
  - INCREASE GARAGE STORIES FROM 9' TO 10' AND GARAGE HEIGHT FROM 95' TO 110'
- **REMOVE REMEDIATION LANGUAGE**




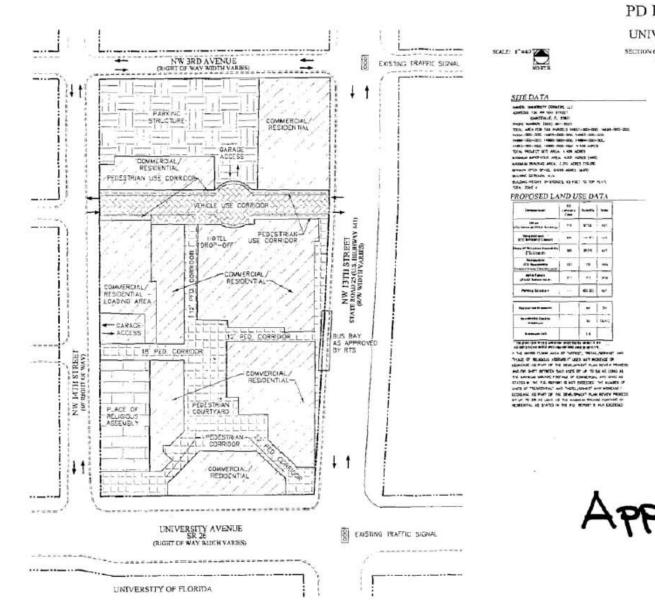
#### UNIVERSITY CORNERS

- FIRST APPROVED IN 2005
- MODIFIED IN 2007

# BUILDING ELEVATIONS APPROVED IN 2005







PD LAYOUT PLAN 1014 UNIVERSITY CORNERS

A TRACT OF LAND LYING IN SECTION 6, YOWNSHIP 10 SOUTH, RANGE 20 EAST ALACHUA COUNTY, FLORIDA

#### SIDEWALK WIDTH REQUIREMENTS

W UN STREET VI UN DELT ANNUE UT NE DELANCE 7 AN ME NEED 7 AN ME THEFT 7

A NAME AND A REAL OF A REAL OF A REAL AND A

CONSTRUCTION SCHEDULE

DER SANTHUTTIN AN MER CONFLICT OPATRUCTON OCL JON

LEGEND

CT- CONVERSE ACTIONS

WORDER WHELE LEE COMPONE

THERE PROPAGE ONE PAR NO PERSON OR DREEDE

PLANE OF AD-MALE ADDRESS

Parent STOCIAL

The strategy is a second second

- PEPRER AND GETTIE INVILLING PARTNER

APPROVED

# AMENDED IN 2007



# **University United Methodist Church**

# **Building Perspective**





Kimley-Horn and Associates, In



# **GATOR WESLEY**



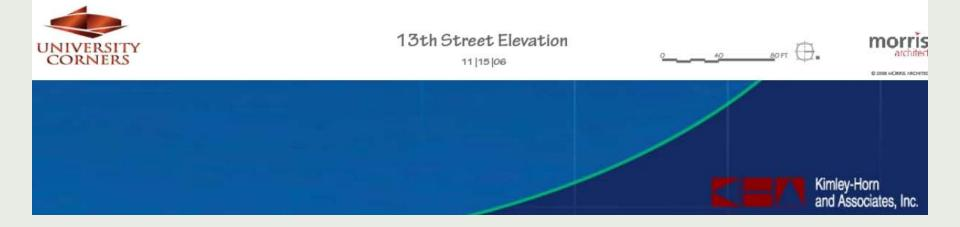
University Avenue Elevation

11 |15 |06



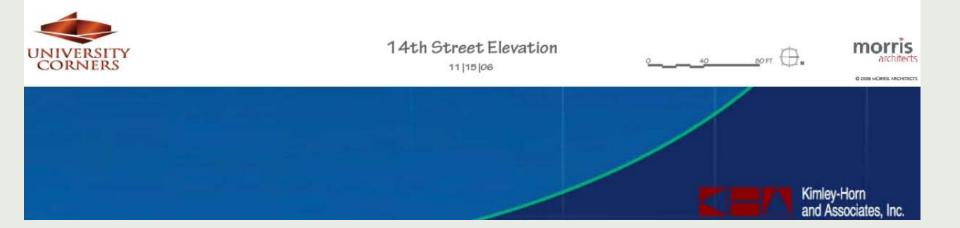
















2nd Avenue North Elevation



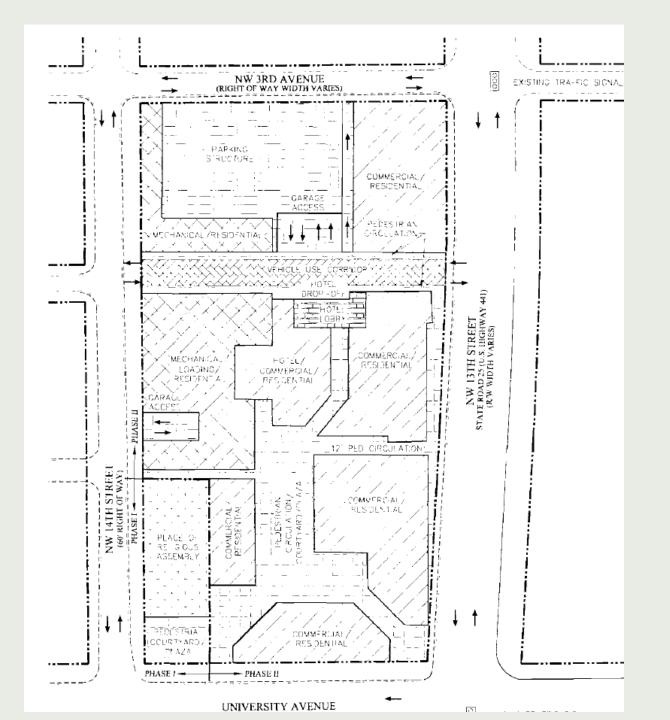




Northwest 3rd Avenue Elevation

11 |15 |06





**KEY ISSUES:** 

- •BUILDING HEIGHT
- •14<sup>TH</sup> STREET FIRST FLOOR FAÇADE
- •Pedestrian Space



**KEY ISSUES:** 

•BUILDING HEIGHT

# •14<sup>TH</sup> Street First Floor Façade •Pedestrian Space

 $\square$ Û Π  $(\square)$ Π



# BUILDING HEIGHT COMPARISON @ 13<sup>TH</sup> STREET

**KEY ISSUES:** 

•Building Height

# •14<sup>TH</sup> STREET FIRST FLOOR FAÇADE

•Pedestrian Space



# 14<sup>TH</sup> STREET FAÇADE ALREADY APPROVED





14th Street Elevation

11 |15 |06

40 80 FT



O 2008 MORRE ARCHITECTS

#### 14<sup>TH</sup> STREET FAÇADE REVIEWED BY CITY PLAN BOARD



# 14th STREET ELEVATION

NORTH

#### 14<sup>TH</sup> STREET FAÇADE REVISED



# 14th STREET ELEVATION

0' 5' 10' 20' 30' 40' 50

NORTH


#### 14<sup>TH</sup> STREET FAÇADE REVIEWED BY CITY PLAN BOARD



#### 14<sup>TH</sup> STREET FAÇADE REVISED

North Contraction				
		T uu H	пп н пп н п	
		и и н	пп н пп н п	
	i i 🕺	Г п пп 🚻		
	- And			
		1 1 n n II		
		The second		

#### 14<sup>TH</sup> STREET FAÇADE REVIEWED BY CITY PLAN BOARD



# **14th STREET ELEVATION**

SOUTH

0' 5' 10' 20' 30' 40' 50'

### 14<sup>TH</sup> STREET FAÇADE REVISED



# 14th STREET ELEVATION

SOUTH


# 14<sup>TH</sup> STREET FAÇADE REVIEWED BY CITY PLAN BOARD








# **GATOR WESLEY**



**KEY ISSUES:** 

- •BUILDING HEIGHT
- •14<sup>TH</sup> STREET FIRST FLOOR FAÇADE
- •PEDESTRIAN SPACE





University & 13th Street Corner Streetscape



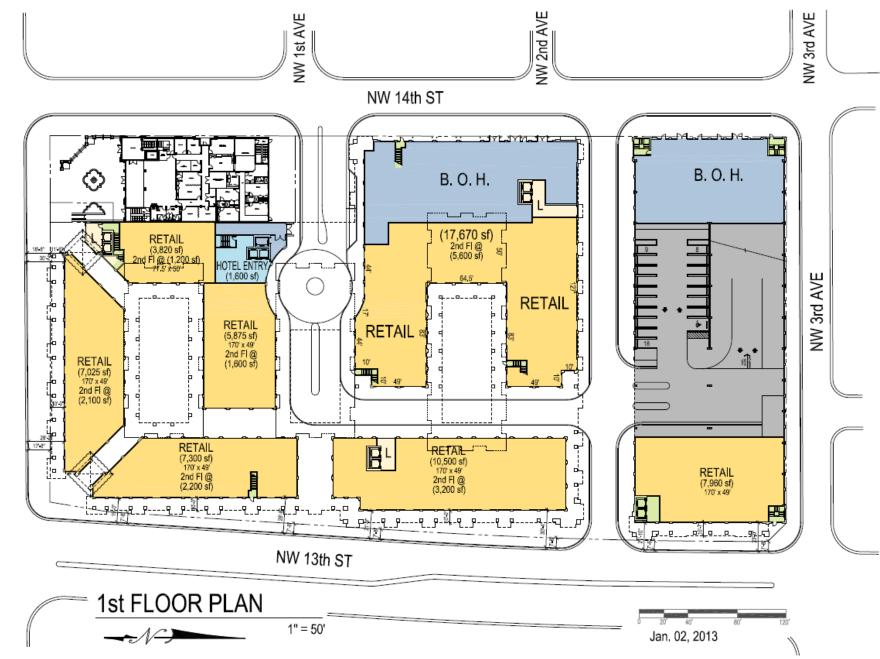
13th Street Streetscape



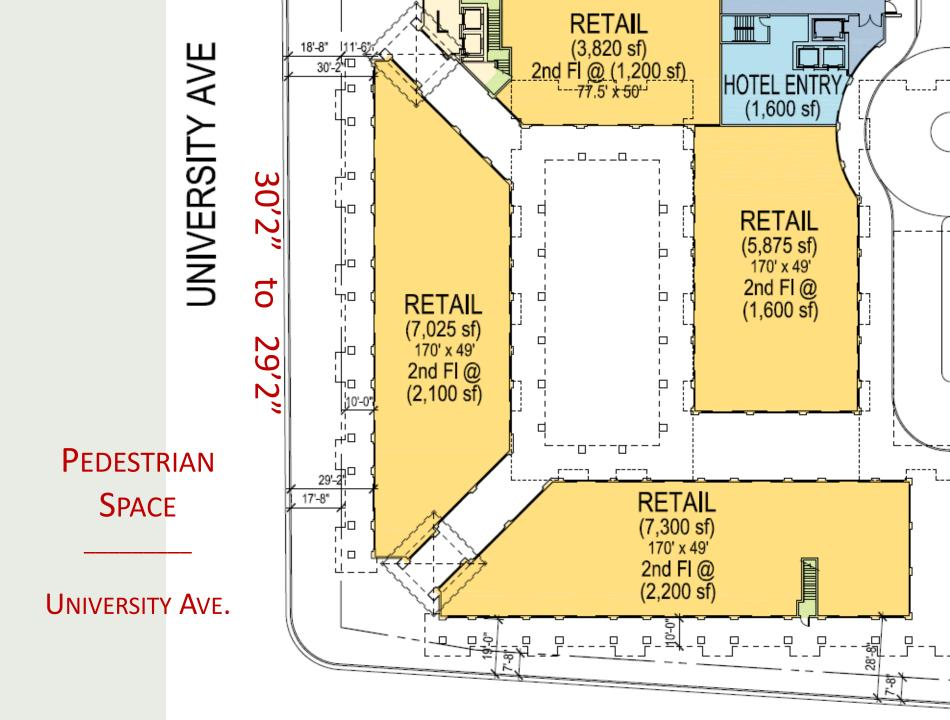
13th Street & University Avenue Aerial View



13th Street Aerial View



UNIVERSITY AVE





University Retail Arcade Streetscape

# PEDESTRIAN SPACE

