Appendix C Small-scale Comprehensive Plan Amendment Application

SW 5th Avenue & SW 7th Terrace

Small-scale Comprehensive Plan Amendment Application Package

Prepared for Submittal to:The City of Gainesville, Florida

Prepared on Behalf of:
Heritage Investments Group of Gainesville, LLC

Prepared by:

Causseaux, Hewett, & Walpole, Inc. Engineering · Surveying · Planning · CEI 132 NW 76th Drive, Gainesville, FL 32607 Phone: (352) 331-1976 Fax: (352) 331-2476 http://www.chw-inc.com

December 17, 2012

PN 12-0365

Application Package Table of Contents

- 1. Cover Letter
- 2. CPA Application
- 3. Owner Affidavit
- 4. Legal Description
- 5. Tax Records and Warranty Deeds
- 6. Neighborhood Workshop Materials
- 7. Justification Report
- 8. Map Set

Application Package Table of Contents

1. Cover Letter

- 2. CPA Application
- 3. Owner Affidavit
- 4. Legal Description
- 5. Tax Records and Warranty Deeds
- 6. Neighborhood Workshop Materials
- 7. Justification Report
- 8. Map Set



Focused on Excellence Delivered with Integrity December 17, 2012

Mr. Erik Bredfeldt, AICP, Ph.D., Planning and Development Director City of Gainesville Planning & Development Services 306 Northeast 6th Street Gainesville, FL 32601

Re: SW 5th Avenue & SW 7th Terrace – Small-scale Comprehensive Plan Amendment (SsCPA)

Dear Mr. Bredfeldt:

On behalf of the property owners, Causseaux, Hewett, & Walpole, Inc. (CHW) submits this SsCPA application to change Alachua County tax parcels 13431-000-000 and 13432-000-000 (±0.62 acres) from Residential High Density (RH) to Urban Mixed Use – 2 (UMU-2) on the City's Future Land Use Map (FLUM).

This application is submitted in conjunction with a Rezoning application to amend the City's Zoning Atlas.

We submit the following items for your review and approval:

- The required City of Gainesville Small-scale Comprehensive Plan Amendment application;
- An affidavit authorizing CHW as agent with property records and tax roll documents;
- A check in the amount of \$787.50 for application fees;
- Neighborhood Workshop materials:
- A legal description for the subject properties;
- Fourteen (14) copies of the SsCPA Justification Report.

We trust this submittal will be sufficient for your review and subsequent approval by the City Plan Board and City Commission. If you have any questions or need additional information, please call me directly.

Sincerely,

Causseaux, Hewett, & Walpole, Inc.

Gerry R. Dedenbach, AICP, LEED® AP

Director of Planning & GIS Services

I:\JOBS\2012\12-0365\Application\SsCPA\LTR_12-0365_SsCPA_121217.doc

132 NW 76th Drive Gainesville, Florida 32607

Phone: (352) 331-1976 Fax: (352) 331-2476 www.chw-inc.com

Application Package Table of Contents

- 1. Cover Letter
- 2. CPA Application
- 3. Owner Affidavit
- 4. Legal Description
- 5. Tax Records and Warranty Deeds
- 6. Neighborhood Workshop Materials
- 7. Justification Report
- 8. Map Set



APPLICATION—CITY PLAN BOARD Planning & Development Services

OFFICE USE ONLY					
Petition No	Fee: \$				
1 st Step Mtg Date:	EZ Fee: \$				
Tax Map No Receipt No					
Account No. 001-670-6710-3401 []					
Account No. 001-670-6710-1124 (Enterprise Zone) []					
Account No. 001-670-6710-1125 (F	Enterprise Zone Credit []				

	Owner(s) of Record (please print)				
Name:	leritage Investments Group of Gainesville, LLC				
Address	: 321 SW 13th Street				
Gainesville, FL 32601					
Phone:	352-376-6223 Fax: 352-376-6269				
(Additional owners may be listed at end of applic.)					

A	pplicant(s)/Agent(s), if different
Name:	Causseaux, Hewett, & Walpole, Inc.
Address:	132 NW 76th Drive
	Gainesville, FL 32607
Phone:	352-331-1976 Fax: 352-331-2476

Note: It is recommended that anyone intending to file a petition for amendments to the future land use map or zoning map atlas, meet with the Department of Community Development prior to filing the petition in order to discuss the proposed amendment and petition process. Failure to answer all questions will result in the application being returned to the applicant.

application being returned to the applicant.							
REQUEST							
Check applicable request(s) below:	Check applicable request(s) below:						
Future Land Use Map [X]	Master Flood Control Map []						
Present designation: RH	Present designation:	Other [] Specify:					
Requested designation: UMU-2	Requested designation:						

INFORMATION ON PROPERTY
1. Street address: 717/721 SW 5th Avenue, Gainesville, FL 32601
2. Map no(s):
3. Tax parcel no(s): 13431-000-000 and 13432-000-000
4. Size of property: 0.62 acre(s)
All requests for a land use or zoning change for property of less than 3 acres are encouraged to submit a market
analysis or assessment, at a minimum, justifying the need for the use and the population to be served. All
proposals for property of 3 acres or more must be accompanied by a market analysis report.

Certified Cashier's Receipt:

Phone: 352-334-5022

- 5. Legal description (attach as separate document, using the following guidelines):
 - a. Submit on 8 ½ x 11 in. sheet of paper, separate from any other information.
 - b. May not be included as part of a Purchase Agreement, Contract for Sale, Lease Agreement, Transfer of Title, Warranty Deed, Notice of Ad Valorem Taxes, Print-outs from Property Appraiser's Office, etc.
 - c. Must correctly describe the property being submitted for the petition.
 - d. Must fully describe directions, distances and angles. Examples are: North 20 deg. West 340 feet (not abbreviated as N 20 deg. W 340'); Right-of-Way (not abbreviated as R/W); Plat Book (not abbreviated as PB); Official Records Book 1, page 32 (not abbreviated as OR 1/32); Section 1, Township 9 South, Range 20 East (not abbreviated as S1-T9S-R20E).
 - INFORMATION CONCERNING ALL REQUESTS FOR LAND USE AND/OR **ZONING CHANGES** (NOTE: All development associated with rezonings and/or land use changes must meet adopted level of service standards and is subject to applicable concurrency

requirem	ents.)	
A.	What a	are the existing surrounding land uses?
	North	Urban Mixed Use - 2 (UMU-2)
	South	Residential High Density (RH)
	East	Residential High Density (RH)
	West	Residential High Density (RH)
B.		ere other properties or vacant buildings within ½ mile of the site that have the land use and/or zoning for your intended use of this site? YES X If yes, please explain why the other properties cannot accommodate the proposed use?
	Our	client does not own those properties

C.	If the request involves nonresidential development adjacent to existing or future residential, what are the impacts of the proposed use of the property on the following:
	Residential streets
	See Justification Report.
	Noise and lighting
	See Justification Report.
D.	Will the proposed use of the property be impacted by any creeks, lakes, wetlands, native vegetation, greenways, floodplains, or other environmental factors or by property adjacent to the subject property?
	NO X YES (If yes, please explain below)
E.	Does this request involve either or both of the following?
	 a. Property in a historic district or property containing historic structures? NO X YES
	b. Property with archaeological resources deemed significant by the State?
	NO X YES
F.	Which of the following best describes the type of development pattern your development will promote? (please explain the impact of the proposed change on the community):
	Redevelopment X Urban Infill X
	Activity Center Urban Fringe
	Strip Commercial Traditional Neighborhood

Explanation of how the proposed development will contribute to the community.

G.	What are the potential long-term economic benefits (wages, jobs & tax base)?
	The amendment will facilitate the redevelopment of a vacant
	building to a more appropriate use that will potentially support local
	housing and/or business needs. The long-term economic benefits
	could include additional jobs, housing, and an increased tax base.

H. What impact will the proposed change have on level of service standards?

Roadways

See Justification Report.

Recreation

See Justification Report.

Water and Wastewater See Justification Report.

Solid Waste

See Justification Report.

Mass Transit

See Justification Report.

I. Is the location of the proposed site accessible by transit, bikeways or pedestrian facilities?

NO ____ YES X (please explain)

The site is located on SW 5th Avenue, which is a walkable neighborhood proximate to downtown. A sidewalk is located on the north side of SW 5th Avenue. SW 6th Street, located one (1) block east of the site, has sidewalks and a 10-foot, multi-modal path. RTS routes #10 and #46 run along SW 4th Avenue, which is located one (1) block north.

CERTIFICATION

TL—Applications—djw

The undersigned has read the above application and is familiar with the information submitted. It is agreed and understood that the undersigned will be held responsible for its accuracy. The undersigned hereby attests to the fact that the parcel number(s) and legal description(s) shown in questions 3 and 5 is/are the true and proper identification of the area for which the petition is being submitted. Signatures of all owners or their agent are required on this form. Signatures by other than the owner(s) will be accepted only with notarized proof of authorization by the owner(s).

Owner of Record	Owner of Record
Name:	Name:
Address:	Address:
Phone: Fax:	Phone: Fax:
Signature:	Signature:
Owner of Record	Owner of Record
Name:	Name:
Address:	Address:
Phone: Fax:	Phone: Fax:
Signature:	Signature:
To meet with staff to discuss the proposal, ple	ease call (352) 334-5022 or 334-5023 for an appointment. Owner/Agent Signature
	12-17-2012
STATE OF FLORDIA COUNTY OF Alachua	Date
Sworn to and subscribed before me this 17 Gern Deach	day of <u>December</u> 2012, by (Name)
	Signature – Notary Public WENDY L. MERCER NOTARY PUBLIC
Personally Known V OR Produced Identif	ication (Type) STATE OF FLORIDA

Application Package Table of Contents

- 1. Cover Letter
- 2. CPA Application
- 3. Owner Affidavit
- 4. Legal Description
- 5. Tax Records and Warranty Deeds
- 6. Neighborhood Workshop Materials
- 7. Justification Report
- 8. Map Set

AFFIDAVIT

Heritage Investments Grou	p of Gainesville, LLC			
Owner(s)		App	lication Number	
Causseaux, Hewett, & Wal	pole, Inc.			
Appointed Agent(s)				
13431-000-000 and 13432-	-000-000	05	108	20E
Parcel Number(s)		Section	Township	Range
Constitution of Community	- Dien Americanis D	(0)		
Small-scale Comprehensive Type of Request	e Plan Amendment, R	ezoning, and Site Pi	an	
**				
I (we), the property owner(s) of the s	subject property, being duly sv	worn, depose and say the fo	llowing:	
1. That I am (we are) the owner	r(s) and record title holder(s)	of the property described ir	the attached legal	l description;
2. That this property constitute Gainesville City Commission	es the property for which the eners;	above noted land use reques	st is being made to	the City of
 That I (we), the undersigned any agreement(s), and other aforementioned land use req 	, have appointed, and do appo documents necessary to effec uest;	oint, the above noted person tuate such agreement(s) in t	n(s) as my (our) ag he process of purs	ent(s) to execute uing the
4. That this affidavit has been e subject request;	executed to induce the City of	Gainesville City Commission	oners to consider a	and act on the
5. That I (we), the undersigned	authority, hereby certify that	the foregoing statements ar	e true and correct.	
1235				
Owner (Signature)		Owner (Signature)	: 4	
STATE OF FLORIDA COUNTY OF ALACHUA	SWORN AND SUE	SCRIBED BEFORE ME	THIS 265	DAY
DOUNT OF ALACHDA	OF Wovemb	up ,2012		
	BY futin	Volet fai		
	WHO IS/ARE PER	SONALLY KNOWN TO	ME OR HAS/HA	4VE
	PRODUCED			
	(TY	PE OF IDENTIFICATION	N) AS IDENITIFI	ICATION.
SEAL ABOVE AND PETER MC * MY COMMISSION EXPIRES: Septem Bonded Thru Budget I	# DD 992963 ber 18, 2014			
Name of Notary typed, printed or	stamped	Commission Number		

Application Package Table of Contents

- 1. Cover Letter
- 2. CPA Application
- 3. Owner Affidavit

4. Legal Description

- 5. Tax Records and Warranty Deeds
- 6. Neighborhood Workshop Materials
- 7. Justification Report
- 8. Map Set

Legal Description

Parcel 1:

Commence 50 feet West of the Northeast corner of Lot 106 of O. A. PORTER'S ADDITION, run thence West 47 ½ feet; thence South 100 feet; thence East 47 ½ feet; thence North 100 feet to the Point of Beginning. Same lying and being in Lot 106 of O. A. PORTER'S ADDITION TO GAINESVILLE as per Plat Book "A", page 43, also per Plat Book "A", page 54, of the Public Records of Alachua County, Florida.

Parcel 2:

Begin at the Southwest corner of the intersection of SW 5th Avenue and SW 7th Terrace in Gainesville, Florida (being the Northeast corner of Lot 106 of O. A. PORTER'S ADDITION TO GAINESVILLE, FLORIDA, as recorded in Plat Book "A", page 54 of the Public Records of Alachua County, Florida), and run West along the South right of way line of said SW 5th Avenue (being the North line of said Lot 106), a distance of 50.00 feet; thence run South, parallel to the East line of said Lot 106, a distance of 150.00 feet; thence run West parallel with said South right of way line of SW 5th Avenue a distance of 95.00 feet to the West line of said Lot 106, thence run South, along said West line, a distance of 78.00 feet to the Southwest corner of said Lot 106; thence run East along the South line of said Lot 106, a distance of 145.00 feet to the Southeast corner of said Lot 106, thence run North, along the West right of way line of SW 7th Terrace (being the aforementioned East line of Lot 106) a distance of 228.00 feet to the Point of Beginning.

Parcel Identification Number: 13431-000-000 & 13432-000-000

Application Package Table of Contents

- 1. Cover Letter
- 2. CPA Application
- 3. Owner Affidavit
- 4. Legal Description
- 5. Tax Records and Warranty Deeds
- 6. Neighborhood Workshop Materials
- 7. Justification Report
- 8. Map Set

Tax Collector Home Search Reports Shopping Cart

2011 Roll Details — Real Estate Account At 721 SW 5TH AVE

Paid

 Real Estate Account #13431 000 000
 Parcel details
 Latest bill

 2012
 2011
 2010
 2009
 2002

Paid

Paid

Paid

Owner: HERITAGE INVESTMENT GROUP OF

G

Paid

321 SW 13TH ST GAINESVILLE, FL 32601 Situs: 721 SW 5TH AVE

Account number: 13431 000 000

Alternate Key: 99577 Millage code: 3600 Millage rate: 24.0023

Assessed value: 30,800 School assessed value: 30,800

Location is not guaranteed to be accurate.

Property Appraiser

- GIS

Full bill history

2011 annual bill

Ad valorem: Non-ad valorem: Total tax:

> Paid 2011-11-29 \$726.77 Receipt #2011-1013956

View

\$17.78

Legal description

PORTERS ADD PB A-54 W 47 1/2 FT OF E 97 1/2 FT OF N 100 FT OF LOT 106 OR 3832/2215

* + Location

Book, page, item: --

Geo number: 05-10-20-

13431000000

Range: 20 Township: 10 Section: 05

Property Search Results

The data displayed is the most current data available to the Property Appraiser.

Search Date: 9/28/2012 at 8:57:00 AM

- Data updated: 09/28/12



Printer Friendly Page

Parcel: 13431- GIS Map (best viewed with IE)

Taxpayer: HERITAGE INVESTMENT

GROUP OF

GAINESVILLE LLC

Mailing: 321 SW 13TH ST

GAINESVILLE, FL 32601

Location: 721 SW 5TH AVE

Gainesville

Sec-Twn-Rng: 5-10-20 Use: Vacant

Tax

Jurisdiction: Gainesville 3600

Area: RH1 ZONED HUB

Subdivision: GAINESVILLE PORTERS

ADDN

Legal: PORTERS ADD PB A-54 W 47 1/2 FT OF E 97 1/2 FT OF N 100 FT OF LOT 106 OR 3832/2215

	Preliminary TRIM Values for 2012								
Land	Building	Misc	Market	Deferred	Assessed	Exempt	Taxable	Proposed Taxes	
30800	$\bar{0}$	0	30800	0	30800	0	30800	747.49	
			School B	Board Values	30800	0	30800		

Assessment History

** Exempt Amount and Taxable Value History reflect County Amounts. School Board and City Amounts may differ. **

Year	<u>Use</u>	Land	MktLand	Building	Misc	Market	Deferred	Assessed	Exempt**	Taxable**	Taxes
2011	Vacant	30800	30800	0	0	30800	0	30800	0	30800	757.05
2010	Vacant	30800	30800	0	0	30800	0	30800	0	30800	752.56
2009	Vacant	36000	36000	0	0	36000	0	36000	0	36000	886.08
2008	Vacant	36000	36000	0	0	36000	0	36000	36000	0	23.66
2007	Vacant	36000	36000	0	0	36000	0	36000	36000	0	22.46
2006	Vacant	33400	33400	0	0	33400	0	33400	33400	0	19.28
2005	Vacant	15400	15400	0	0	15400	0	15400	15400	0	16.66
2004	Vacant	12800	12800	0	0	12800	0	12800	12800	0	15.44
2003	SINGLE FAMILY	12800	12800	15500	0	28300	0	28300	0	28300	755.13
2002	SINGLE FAMILY	14000	14000	12500	0	26500	0	26500	0	26500	714.49

4	•	^	0	^	^	
1	2	u	X	u	n	_

2001	SINGLE FAMILY	4900	4900	12000	0	16900	0	16900	0	16900	458.52
2000	SINGLE FAMILY	4900	4900	11300	0	16200	0	16200	0	16200	446.23
1999	SINGLE FAMILY	4900	4900	10300	0	15200	0	15200	0	15200	422.99
1998	SINGLE FAMILY	4900	4900	9900	0	14800	0	14800	0	14800	425.44
1997	SINGLE FAMILY	4900	4900	9400	0	14300	0	14300	0	14300	418.54
1996	SINGLE FAMILY	4900	4900	8600	0	13500	0	13500	0	13500	387.76
1995	SINGLE FAMILY	4900	4900	8400	0	13300	0	13300	0	13300	382.34

Land

<u>Use</u>	Zoning	Acres
SFR	Res High Dens 8-43 ut/ac	0.11
	Current	Land Value: 30800

Sale

Official Public Records information is provided by the Alachua County Clerk's Office. Clicking on these links will direct you to their web site displaying the document details for this specific transaction.

<u>Date</u>	Price	Vacant	Qualified	OR Book	OR Page	<u>Instrument</u>	OR Link (Clerk)
09/29/2008	520000	No	No	3832	2215	Mult Sale	Official Public Record
10/09/2003	100	No	No	2787	0109	Special Warranty Deed	Official Public Record
10/09/2003	100	No	No	2787	0111	Special Warranty Deed	Official Public Record
05/13/2003	100	No	No	2671	0985	Special Warranty Deed	Official Public Record
05/05/2003	45800	No	No	2661	0861	Special Warranty Deed	Official Public Record
04/09/2003	15000	No	No	2642	0847	Quitclaim Deed	Official Public Record
04/09/2002	100	No	No	2434	1869	Mult Sale	Official Public Record
01/25/1978	100	No	No	1114	1013	Quitclaim Deed	Official Public Record

Link to TaxCollector Record

The information that is supplied by the Alachua County Property Appraiser's office is public information data and must be accepted and used with the understanding that the data was collected primarily for the use and purpose of creating a Property Tax Roll per Florida Statute. The Alachua County Property Appraiser's Office will not be held liable as to the validity, correctness, accuracy, completeness, and / or reliability of this data. The Alachua County Property Appraiser's Office furthermore assumes no liability whatsoever associated with the use or misuse of this public information data.

Alachua County Property Appraiser • 12 SE 1st Street • Gainesville, FL 32601 • 352-374-5230 (FAX) 352-374-5278

Tax Collector Home Search Reports **Shopping Cart**

2011 Roll Details — Real Estate Account At 717 SW 5TH AVE

Real Estate Account #13432 000 000

Parcel details

Latest bill

Full bill history

2012

Paid

2011 Paid

2010 2009

Paid

Paid

2002 Paid

Get Bills by Email

Owner: HERITAGE INVESTMENT GROUP OF

321 SW 13TH ST

GAINESVILLE, FL 32601 Situs: 717 SW 5TH AVE

Account number: 13432 000 000

Alternate Key: 99578 Millage code: 3600 Millage rate: 24.0023

Assessed value: 156,900 School assessed value: 156,900

Location is not guaranteed to be accurate.

Property Appraiser

- GIS

2011 annual bill

Ad valorem: Non-ad valorem:

Total tax:

Paid 2011-11-29 \$3,944.50 Receipt #2011-1013956

View Legal description

\$342.89

PORTERS ADD PB A-54 N 150 FT OF E 50 FT OF LOT 106 & S 78 FT OF LOT 106 ALSO R/W ADJ ON E OR 3832/2215

Location

Book, page, item: --

Geo number: 05-10-20-

13432000000

Range: 20 Township: 10 Section: 05

Property Search Results

The data displayed is the most current data available to the Property Appraiser.

Search Date: 9/28/2012 at 8:57:21 AM -

Data updated: 09/28/12



Printer Friendly Page

Parcel: 13432- GIS Map (best viewed with IE)

Taxpayer: HERITAGE INVESTMENT

GROUP OF

GAINESVILLE LLC

Mailing: 321 SW 13TH ST

GAINESVILLE, FL 32601

Location: 717 SW 5TH AVE

Gainesville

Sec-Twn-Rng: 5-10-20

Use: CHURCHES

Tax

Jurisdiction: Gainesville 3600
Area: RH1 ZONED HUB

Subdivision: GAINESVILLE PORTERS

ADDN

Legal: PORTERS ADD PB A-54 N 150 FT OF E 50 FT OF LOT 106 & S 78 FT OF LOT 106 ALSO R/W ADJ ON E OR 3832/2215

Preliminary TRIM Values for 2012									
Land	Building	Misc	Market	Deferred	Assessed	Exempt	Taxable	Proposed Taxes	
80400	38200	5800	124400	0	124400	0	124400	2947.94	
	School Board Values 124400 0 124400								

Assessment History

** Exempt Amount and Taxable Value History reflect County Amounts. School Board and City Amounts may differ.

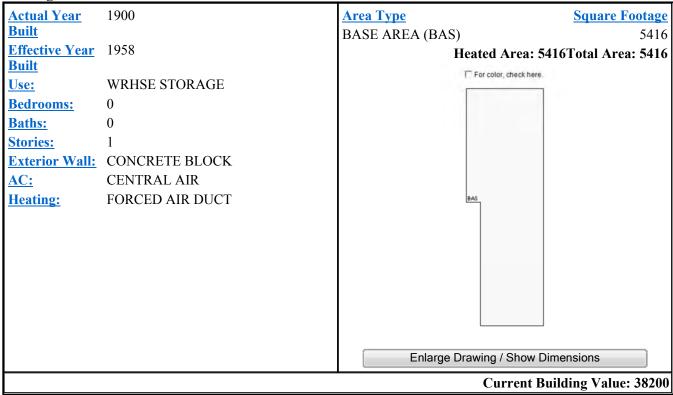
Year	<u>Use</u>	Land	MktLand	Building	Misc	Market	Deferred	Assessed	Exempt**	Taxable**	Taxes
2011	CHURCHES	80400	80400	70500	6000	156900	0	156900	0	156900	3765.96
2010	CHURCHES	80400	80400	70500	6200	157100	0	157100	0	157100	3751.11
2009	CHURCHES	93800	93800	70500	6500	170800	0	170800	0	170800	4081.55
2008	CHURCHES	93800	93800	70500	6700	171000	0	171000	171000	0	0
2007	CHURCHES	93800	93800	65300	5600	164700	0	164700	164700	0	0
2006	CHURCHES	87100	87100	56800	5600	149500	0	149500	149500	0	0
2005	CHURCHES	40200	40200	0	42700	82900	0	82900	82900	0	0
2004	CHURCHES	33500	33500	0	42700	76200	0	76200	76200	0	0
2003	CHURCHES	27800	27800	0	42700	70500	0	70500	70500	0	0
2002	CHURCHES	27700	27700	0	42700	70400	0	70400	70400	0	0
2001	CHURCHES	6300	6300	0	42700	49000	0	49000	49000	0	0
2000	CHURCHES	6300	6300	0	42700	49000	0	49000	49000	0	0
1999	CHURCHES	6300	6300	0	42700	49000	0	49000	49000	0	0
1998	CHURCHES	6300	6300	0	42700	49000	0	49000	49000	0	0

1997	CHURCHES	6300	6300	0 4270	0 49000	0	49000	49000	0	0
1996	CHURCHES	6300	6300	0 4270	0 49000	0	49000	49000	0	0
1995	CHURCHES	6300	6300	0 4270	0 49000	0	49000	49000	0	0

Land

<u>Use</u>	Zoning	Acre
CHURCH	Res High Dens 8-43 ut/ac	0.5
		Current Land Value: 8040

Building



Miscellaneous

17115CCTIMITCO US	
Description	Units
DRIVE/WALK	316
FENCE CB	620
PAVING 1	3345
PAVING 2	3107
	Current Miscellaneous Value: 5800

Sale

Official Public Records information is provided by the Alachua County Clerk's Office. Clicking on these links will direct you to their web site displaying the document details for this specific transaction.

<u>Date</u>	Price	Vacant	Qualified	OR Book	OR Page	<u>Instrument</u>	OR Link (Clerk)
09/29/2008	520000	No	No	3832	2215	Mult Sale	Official Public Record
03/31/2004	100	No	No	2883	0851	Mult Sale	Official Public Record

Link to TaxCollector Record

ReDisplay

Don't Show Building Drawing

See Help about Building Drawings

The information that is supplied by the Alachua County Property Appraiser's office is public information data and must be accepted and used with the understanding that the data was collected primarily for the use and purpose of creating a Property Tax Roll per Florida Statute. The Alachua County Property Appraiser's Office will not be held liable as to the validity, correctness, accuracy, completeness, and / or reliability of this data. The Alachua County Property Appraiser's Office furthermore assumes no liability whatsoever associated with the use or misuse of this public information data.

Alachua County Property Appraiser • 12 SE 1st Street • Gainesville, FL 32601 • 352-374-5230 (FAX) 352-374-5278

Prepared by and return to:


Philip A. DeLaney
Attorney at Law
Scruggs & Carmichael, P.A.
4041 N.W. 37th Place, Suite B
Gainesville, FL 32606

PAD: **08-1736**

Sales price - \$520,000.00 Recording Fee - \$18.50 RECORDED IN OFFICIAL RECORDS INSTRUMENT # 2458509 2 PGS

Sep 30, 2008 04:14 PM BOOK 3832 PAGE 2215 J. K. "BUDDY" IRBY Clerk Of Circuit Court Alachua County, Florida CLERK10 Receipt # 387016

Doc Stamp-Deed: \$3,640.00



2458509

2 PGS

[Space Above This Line For Recording Data]___

Warranty Deed

This Warranty Deed made this 29th day of September, 2008 between

Compassionate Outreach Ministries, Inc., a Florida non-profit corporation, whose post office address(es) is(are): PO Box 143116, Gainesville, FL 32614-3116, grantor, and

Heritage Investment Group of Gainesville, LLC, a Florida limited liability company, Document #L04000089315,

whose post office address(es) is(are): 321 S.W. 13th Street, Gainesville, FL 32601, grantee:
(Whenever used herein the terms "grantor" and "grantee" include all the parties to this instrument and the heirs, legal representatives, and assigns of individuals, and the successors and assigns of corporations, trusts and trustees)

WITNESSETH, that said grantor, for and in consideration of the sum of TEN AND NO/100 DOLLARS (\$10.00) and other good and valuable considerations to said grantor in hand paid by said grantee, the receipt whereof is hereby acknowledged, has granted, bargained, and sold to the said grantee, and grantee's heirs and assigns forever, the following described land, situate, lying and being in **Alachua County Florida** to-wit:

Parcel 1:

Commence 50 feet West of the Northeast corner of Lot 106 of O. A. PORTER'S ADDITION, run thence West 47 1/2 feet; thence South 100 feet; thence East 47 1/2 feet; thence North 100 feet to the Point of Beginning. Same lying and being in Lot 106 of O. A. PORTER'S ADDITION TO GAINESVILLE as per Plat Book "A", page 43, also per Plat Book "A", page 54, of the Public Records of Alachua County, Florida.

Parcel 2:

Begin at the Southwest corner of the intersection of SW 5th Avenue and SW 7th Terrace in Gainesville, Florida (being the Northeast corner of Lot 106 of O. A. PORTER'S ADDITION TO GAINESVILLE, FLORIDA, as recorded in Plat Book "A", page 54 of the Public Records of Alachua County, Florida), and run West along the South right of way line of said SW 5th Avenue (being the North line of said Lot 106), a distance of 50.00 feet; thence run South, parallel to the East line of said Lot 106, a distance of 150.00 feet; thence run West parallel with said South right of way line of SW 5th Avenue a distance of 95.00 feet to the West line of said Lot 106, thence run South, along said West line, a distance of 78.00 feet to the Southwest corner of said Lot 106; thence run East along the South line of said Lot 106, a distance of 145.00 feet to the Southeast corner of said Lot 106, thence run North, along the West right of way line of SW 7th Terrace (being the aforementioned East line of Lot 106) a distance of 228.00 feet to the Point of Beginning.

TOGETHER WITH all of the adjacent vacated right of way of SW 7th Terrace (both East ½ and West ½ of the vacated right-of-way) per Ordinance No. 030622, recorded April 1, 2004, in O. R. Book 2883, page 851, of the Public Records of Alachua County, Florida.

Parcel Identification Number: 13431-000-000 & 13432-000-000

Subject to taxes for 2008 and subsequent years; covenants, conditions, restrictions, easements, reservations and limitations of record, if any.

Warranty Deed Page 2

TOGETHER with all the tenements, hereditaments and appurtenances thereto belonging or in anywise appertaining.

TO HAVE AND TO HOLD, the same in fee simple forever.

AND the grantor hereby covenants with said grantee that the grantor is lawfully seized of said land in fee simple; that the grantor has good right and lawful authority to sell and convey said land; that the grantor hereby fully warrants the title to said land and will defend the same against the lawful claims of all persons whomsoever; and that said land is free of all encumbrances, except taxes accruing subsequent to December 31, 2007.

IN WITNESS WHEREOF, grantor has hereunto set grantor's hand and seal the day and year first above written.

Witness Wanne: Witness Name:

Compassionate Outreach Ministries, Inc., a Florida nonprofit corporation

Lillian Jane Dénnison, Secretary

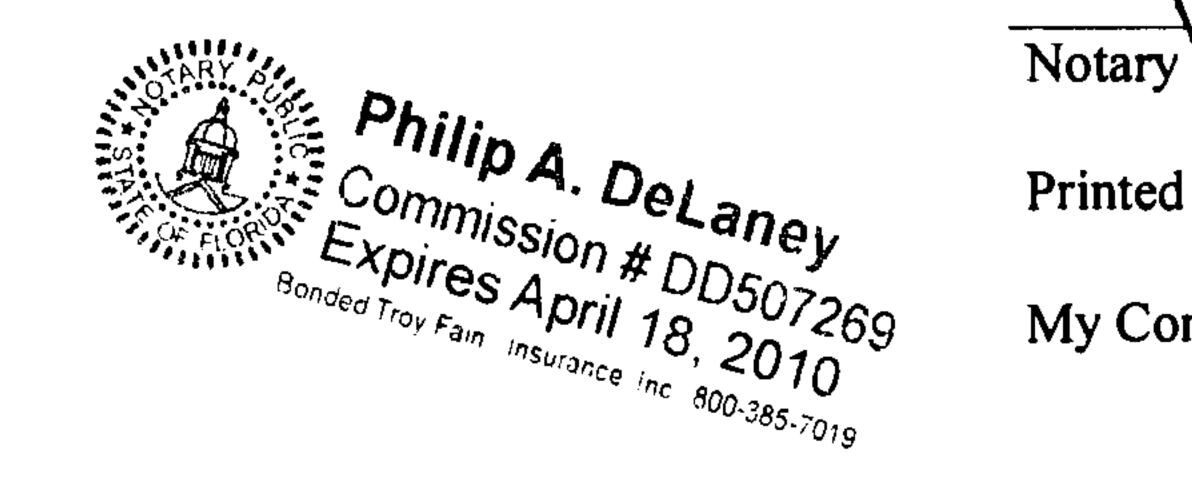
Larry J. Dennison, President

(Corporate Seal).

State of Florida County of Alachua

The foregoing instrument was acknowledged before me this 29th day of September, 2008 by Lillian Jane Dennison, Secretary and Larry J. Dennison, President of Compassionate Outreach Ministries, Ind., a Florida non-profit corporation, on behalf of the corporation. They [] are personally known to me or [X] have produced a driver's license as identification.

[Notary Seal]



Notary Public

Printed Name:

My Commission Expires:

Application Package Table of Contents

- 1. Cover Letter
- 2. CPA Application
- 3. Owner Affidavit
- 4. Legal Description
- 5. Tax Records and Warranty Deeds
- 6. Neighborhood Workshop Materials
- 7. Justification Report
- 8. Map Set

	120806E
Mailed Memorandum	



MEMORANDUM

TO: Neighbors of the 700 Block of SW 5th Avenue PN 12-0365

FROM: Craig Brashier, AICP

DATE: Wednesday, November 14, 2012

RE: Neighborhood Workshop Public Notice

Causseaux, Hewett, and Walpole, Inc. will hold a neighborhood workshop to discuss a proposed Small-scale Comprehensive Plan Amendment and Rezoning for a site located on Alachua County Tax Parcels 13431-000-000 and 13432-000-000. The proposed changes will amend the Future Land Use category from Residential High-Density (RH) to Urban Mixed-Use 2 (UMU-2) and the Zoning district from Residential High-Density (RH-1) to Urban Mixed-Use 2 (UMU-2).

Date: Thursday, November 29, 2012

Time: 6:00 p.m.

Place: The Alachua County Library Headquarters, Foundation Room

401 East University Avenue

Gainesville, FL 32601

Contact: Craig Brashier, AICP

(352) 331-1976

This is not a public hearing. The purpose of the workshop is to inform neighboring property owners of the proposal's nature and to seek comments. We look forward to seeing you at the workshop.

I:\JOBS\2012\12-0365\Workshop\Mailout_121114.docx

	120806E
Mailing Labels	

Neighborhood Workshop Notice

5th Avenue ROBERTA PARKS 616 NW 8 ST

GAINESVILLE, FL 32602

Neighborhood Workshop Notice

CITY OF GAINESVILLE ATTN: MIKE HOGE PO BOX 490 MS 11 GAINESVILLE, FL 32627

GAINESVILLE, FL 32653

Neighborhood Workshop Notice

Neighborhood Workshop Notice

Azalea Trails MARIE SMALL 1265 SE 12 AVE

GAINESVILLE, FL 32601

Neighborhood Workshop Notice Neighborhood Workshop Notice Black Acres

Capri

Ashton

JOHN DOLES 4539 NW 37 TER

DAVID L. SMOCK

5858 NW 45 DR

GAINESVILLE, FL 32605

Neighborhood Workshop Notice

Carol Estates South BECKY RUNNESTRAND 1816 NE 16 TER GAINESVILLE, FL 32609 Cedar Grove II

HELEN HARRIS 1237 NE 21 ST

ANNE MURRAY

GAINESVILLE, FL 32607

224 NW 28 TER

GAINESVILLE, FL 32641

Neighborhood Workshop Notice

Creekwood

Duval

HELEN SCONYERS 2056 NW 55 BLVD. GAINESVILLE, FL 32653

Neighborhood Workshop Notice

Debra Heights SARAH POLL PO BOX 14198 GAINESVILLE, FL 32604 Neighborhood Workshop Notice

Neighborhood Workshop Notice

Duckpond RANDY WELLS 820 NE 5 AVE GAINESVILLE, FL 32601

GILBERT S MEANS, SR 2153 SE HAWTHORNE RD #111

GAINESVILLE, FL 32641

Neighborhood Workshop Notice

Neighborhood Workshop Notice

Edgewood Hills BONNIE O'BRIAN 2329 NW 30 AVE GAINESVILLE, FL 32605 Neighborhood Workshop Notice

Elizabeth PL/Northwest 23rd ST GALE FORD 715 NW 23 ST GAINESVILLE, FL 32607

Neighborhood Workshop Notice

Forest Ridge JUANITA CASAGRANDE 1911 NW 22 DRIVE GAINESVILLE, FL 32605

Neighborhood Workshop Notice

Gateway Park HAROLD SAIVE 1716 NW 10 TER GAINESVILLE, FL 32609 Neighborhood Workshop Notice

Golfview CHRIS MONAHAN 222 SW 27 ST GAINESVILLE, FL 32607 Neighborhood Workshop Notice Greater Northeast Community, The MIRIAM CINTRON

915 NE 7 AVE GAINESVILLE, FL 32601

Neighborhood Workshop Notice

Grove Street MARIA HUFF-EDWARDS 1102 NW 4 ST GAINESVILLE, FL 32601

Neighborhood Workshop Notice

Hazel Heights ALLAN MOYNIHAN PO BOX 357412 GAINESVILLE, FL 32635 Neighborhood Workshop Notice

Hibiscus Park CAROL BISHOP 2616 NW 2 AVE GAINESVILLE, FL 32607

Neighborhood Workshop Notice

Hidden Lake GEORGE KASNIC 2116 NW 74 PL GAINESVILLE, FL 32653 Neighborhood Workshop Notice

Highland Court Manor DAVID SOUTHWORTH 3142 NE 13 ST GAINESVILLE, FL 32609 Neighborhood Workshop Notice

Ironwood NANCY TESTA 4207 NE 17 TER GAINESVILLE, FL 32609

Neighborhood Workshop Notice

Kensington Park MAXINE HINGE 5040 NW 50 TER GAINESVILLE, FL 32606 Neighborhood Workshop Notice

Kingswood Court JOHN ORTON 5350 NW 8 AVE GAINESVILLE, FL 32605 Neighborhood Workshop Notice

Kirkwood JANE BURMAN-HOLTON

701 SW 23 PL GAINESVILLE, FL 32601

Neighborhood Workshop Notice

Lamplighter LARRY NICHOLSON (PROP MGR) 5200 NE 50 DR GAINESVILLE, FL 32609

Neighborhood Workshop Notice

Landmark Woods JACK OSGARD 4332 NW 12 PL

GAINESVILLE, FL 32605

Neighborhood Workshop Notice

Las Pampas PETER JANOSZ 3418 NW 37 AVE GAINESVILLE, FL 32605

Neighborhood Workshop Notice Libby Heights MARTIN McKELLAR 3442 NW 13 AVE

GAINESVILLE, FL 32605

Neighborhood Workshop Notice

Mason Manor JOANNA LEATHERS 2550 NW 13 AVE GAINESVILLE, FL 32605

Neighborhood Workshop Notice

Northwood SUSAN W. WILLIAMS PO BOX 357492 GAINESVILLE, FL 32653

Neighborhood Workshop Notice

Oakview DEBRA BRUNER 914 NW 14 AVE GAINESVILLE, FL 32601

Neighborhood Workshop Notice

Pine Park DELORES BUFFINGTON 721 NW 20 AVE GAINESVILLE, FL 32609

Neighborhood Workshop Notice

Porters Community GIGI SIMMONS 712 SW 5 ST GAINESVILLE, FL 32601

Neighborhood Workshop Notice

Raintree RONALD BERN 1301 NW 23 TER GAINESVILLE, FL 32605

Neighborhood Workshop Notice

Royal Gardens DOUGLAS BURTON 2720 NW 27 PL GAINESVILLE, FL 32605

Neighborhood Workshop Notice

Southeast Evergreen Trails MAUREEN RESCHLY 1208 SE 22 AVE GAINESVILLE, FL 32641

Neighborhood Workshop Notice

Stephen Foster Neighborhood Association ROBERT PEARCE 714 NW 36 AVE GAINESVILLE, FL 32609

Neighborhood Workshop Notice

Lincoln Estates DORIS EDWARDS 1040 SE 20 ST GAINESVILLE, FL 32601

Neighborhood Workshop Notice

Mill Pond HAROLD HANEL 309 NW 48 BLVD GAINESVILLE, FL 32607

Neighborhood Workshop Notice

Northeast Neighbors SHARON BAUER 1011 NE 1 AVE GAINESVILLE, FL 32601

Neighborhood Workshop Notice

Phoenix APRIL JONES 3214-B SW 26 TER GAINESVILLE, FL 32608

Neighborhood Workshop Notice

Pineridge BERNADINE TUCKER 9 TURKEY CREEK ALACHUA, FL 32615

Neighborhood Workshop Notice

Rainbows East JOE THOMAS 5014 NW 24 TER GAINESVILLE, FL 32605

Neighborhood Workshop Notice

Ridgeview ROB GARREN 1805 NW 34 PL GAINESVILLE, FL 32605

Neighborhood Workshop Notice

Shadow Lawn Estates CONNIE SPITZNAGEL 3521 NW 35 PL GAINESVILLE, FL 32605

Neighborhood Workshop Notice

Springhill/Mount Olive VIVIAN FILER 1636 SE 14 AVE GAINESVILLE, FL 32641

Neighborhood Workshop Notice

Suburban Heights DIANN DIMITRI 5015 NW 19 PLACE GAINESVILLE, FL 32605 Neighborhood Workshop Notice

Madison Park CHARLES FLOYD 1911 N.W. 36 DR GAINESVILLE, FL 32605

Neighborhood Workshop Notice

North Lincoln Heights ANDREW LOVETTE SR. 430 SE 14 ST GAINESVILLE, FL 32601

Neighborhood Workshop Notice

Northwest Estates VERN HOWE 3710 NW 17 LN GAINESVILLE, FL 32605

Neighborhood Workshop Notice

Appletree JUDITH MORROW 3616 NW 54 LANE GAINESVILLE, FL 32653

Neighborhood Workshop Notice

Pleasant Street LARRY HAMILTON 212 NW 3 AVE GAINESVILLE, FL 32601

Neighborhood Workshop Notice

Rainbows End SYLVIA MAGGIO 4612 NW 21 DR GAINESVILLE, FL 32605

Neighborhood Workshop Notice

Ridgewood KERRI CHANCEY 1310 NW 30 ST GAINESVILLE, FL 32605

Neighborhood Workshop Notice

South Black Acres DEANNA MONAHAN 14 SW 32 ST GAINESVILLE, FL 32607

Neighborhood Workshop Notice

Springtree KATHY MEISS 2705 NW 47 PL GAINESVILLE, FL 32605

Neighborhood Workshop Notice

Sugarfoot Community/Anglewood HEATHER REILLY 426 SW 40 TERRACE GAINESVILLE, FL 32607

Neighborhood Workshop Notice

Sugarhill CYNTHIA COOPER 1441 SE 2 TER GAINESVILLE, FL 32601

Neighborhood Workshop Notice

University Park JIMMY HARSBARGER 402 NW 24 ST GAINESVILLE, FL 32604

Neighborhood Workshop Notice

Woodland Terrace JERRY D. ROSE 3415 NW 1 CT GAINESVILLE, FL 32607

Neighborhood Workshop Notice

Ashton ASHTON HOMEOWNERS ASSOC 5200 NW 43 ST STE 102 GAINESVILLE, FL 32606

Neighborhood Workshop Notice

Eagle Eyes BEATRICE ELLIS 316 NE 14 ST GAINESVILLE, FL 32641

Neighborhood Workshop Notice

Porters INA HINES 320 SW 5 AVE GAINESVILLE, FL 32601

Neighborhood Workshop Notice

University Park MEL LUCAS 620 E UNIVERSITY AVE GAINESVILLE, FL 32601

Neighborhood Workshop Notice

LARRY SCHNELL 2048 NW 7 LN GAINESVILLE, FL 32603

Neighborhood Workshop Notice

BOBBIE DUNNELL 3118 NE 11 TER GAINESVILLE, FL 32609

Neighborhood Workshop Notice

STEWART WELLS 6744 NW 36 DR GAINESVILLE, FL 32653 Neighborhood Workshop Notice

Sutters Landing
PETER REBMAN
3656 NW 68 LN
GAINESVILLE, FL 32653

Neighborhood Workshop Notice

University Village BRUCE DELANEY 75 SW 23 Way GAINESVILLE, FL 32607

Neighborhood Workshop Notice

Stephen Foster Neighborhood Assoc, Inc SANDRA WATTS KENNEDY 514 NW 31 LANE GAINESVILLE, FL 32609

Neighborhood Workshop Notice

Duckpond STEVE NADEAU 2821 NW 23 DR GAINESVILLE, FL 32605

Neighborhood Workshop Notice

Front Porch Florida, Duval JUANITA MILES HAMILTON 2419 NE 8 AVE GAINESVILLE. FL 32641

Neighborhood Workshop Notice

School Board VICK McGRATH 3700 NE 53 AVE GAINESVILLE, FL 32609

Neighborhood Workshop Notice

Millennium Bank DANNY GILLILAND 4340 NEWBERRY RD GAINESVILLE, FL 32607

Neighborhood Workshop Notice

MAC McEACHERN 1020 SW 11 TER GAINESVILLE, FL 32601

Neighborhood Workshop Notice

JAMES WOODLAND 225 SE 14 PL GAINESVILLE, FL 32601

Neighborhood Workshop Notice

BELLINGTON'S CUSTOM SERVICE % BRAXTON LINTON 1907 SE HAWTHORNE RD GAINESVILLE, FL 32641 120806E

Neighborhood Workshop Notice
Turkey Creek Forest Owners Assn
ATTN: RITA SMITH
8620 NW 13 ST, #210 CLUBHOUSE OFFICE
GAINESVILLE. FL 32653

Neighborhood Workshop Notice

Forest Ridge/Henderson Heights JUANITA CASAGRANDE 1911 NW 22 DRIVE GAINESVILLE, FL 32605-3953

Neighborhood Workshop Notice

Appletree
CHRIS GARCIA
5451 NW 35 DR
GAINESVILLE, FL 32653

Neighborhood Workshop Notice

Duckpond MELANIE BARR 216 NE 5 ST GAINESVILLE, FL 32601

Neighborhood Workshop Notice

Porters RUBY WILLIAMS 237 SW 6 ST GAINESVILLE, FL 32601

Neighborhood Workshop Notice

University of Florida LINDA DIXON PO BOX 115050 GAINESVILLE, FL 32611

Neighborhood Workshop Notice

Florida Bank LAUDE ARNALDI PO BOX 5549 GAINESVILLE, FL 32627

Neighborhood Workshop Notice

Stephen Foster Neighborhood Assoc, Inc MARIA PARSONS 439 NW 37 AVENUE GAINESVILLE, FL 32609

Neighborhood Workshop Notice

Bivens North Association PENNY WHEAT 2530 SW 14 DR GAINESVILLE, FL 32608

Neighborhood Workshop Notice

KAREN BILLINGS 2123 NW 72 PL GAINESVILLE, FL 32653 Neighborhood Workshop Notice 120806E

Neighborhood Workshop Notice Pinebreeze` JUDITH MEDER 3460 NW 46 PL GAINESVILLE, FL 32605 Neighborhood Workshop Notice

13488-000-000 SW 5th Ave Rezoning ALACHUA COUNTY 12 SE 1ST ST GAINESVILLE. FL 32601

Neighborhood Workshop Notice

TALLAHASSEE, FL 32399

Neighborhood Workshop Notice

13332-000-000 SW 5th Ave Rezoning AUDREY P COULOUMBIS 5905 COUNTY RD 352 KEYSTONE HEIGHTS, FL 32656

Neighborhood Workshop Notice

13431-000-000 **** SW 5th Ave Rezoning HERITAGE INV GROUP OF GAINESVILLE 321 SW 13TH ST GAINESVILLE, FL 32601

Neighborhood Workshop Notice

13167-001-000 SW 5th Ave Rezoning PARK CENTRAL HOLDINGS 321 SW 13TH ST GAINESVILLE, FL 32601

Neighborhood Workshop Notice

13337-000-000 SW 5th Ave Rezoning SHANDS TEACHING HOSPITAL 720 SW 2ND AVE STE 360A GAINESVILLE, FL 32601

Neighborhood Workshop Notice

13161-003-000 SW 5th Ave Rezoning ROBERT R TUCKER 3524 NW 63RD PL GAINESVILLE, FL 32653 Neighborhood Workshop Notice

13393-000-000 SW 5th Ave Rezoning BOBBY LEE ALDAY 13010 SW 89TH AVE ARCHER, FL 32618

Neighborhood Workshop Notice

13331-000-000 SW 5th Ave Rezoning BUCHANAN PROPERTIES LLC 13710 NW 56TH AVE GAINESVILLE. FL 32653

Neighborhood Workshop Notice

13498-000-000 SW 5th Ave Rezoning GERTNER JR & LOHRBAUER 121 NW 116TH WAY GAINESVILLE, FL 32607

Neighborhood Workshop Notice

13170-000-000 SW 5th Ave Rezoning LOCASCIO & LOCASCIO TRUSTEE 406 NW 32ND ST GAINESVILLE, FL 32607

Neighborhood Workshop Notice

13434-000-000 SW 5th Ave Rezoning JAMES PARNON PO BOX 12077 GAINESVILLE, FL 32604

Neighborhood Workshop Notice

13393-001-000 SW 5th Ave Rezoning SPAUSE INVESTMENTS LLC % SPAUSE INVESTMENTS LLC PO BOX 357575 GAINESVILLE, FL 32635 120806E

Neighborhood Workshop Notice
13161-001-000 SW 5th Ave Rezoning
AULTON & AULTON
1438 NE 105TH ST
MIAMI. FL 33138

Neighborhood Workshop Notice

13409-000-000 SW 5th Ave Rezoning CITY OF GAINESVILLE % SAM BRIDGES: LAND RIGHTS COORD PO BOX 490 MS 58 GAINESVILLE. FL 32627

Neighborhood Workshop Notice

13394-000-000 SW 5th Ave Rezoning DERRICK COURTNEY GILLIS SR 667 W DAYTON CIR FT LAUDERDALE, FL 33312

Neighborhood Workshop Notice

13161-004-000 SW 5th Ave Rezoning C J MILLER 6600 SW 13TH ST GAINESVILLE, FL 32608

Neighborhood Workshop Notice

13428-000-000 SW 5th Ave Rezoning ROYAL GAINESVILLE LTD II 1605 S STATE ST STE 112 CHAMPAIGN, IL 61820

Neighborhood Workshop Notice

13394-001-000 SW 5th Ave Rezoning NATHANIEL B THOMAS PO BOX 284 ADEL, GA 31620

	120806E
Scanned Mailing Envelope	



Neighborhood Workshop Notice KAREN BILLINGS 2123 NW 72 PL GAINESVILLE, FL 32653

Causseaux, Hewett, & Walpole, Inc 132 NW 76th Drive Gainesville, FL 32607

	120806E
Newspaper Advertisement	
idewspaper Advertisement	

TEACHERS:

Awards are 'well deserved'

Continued from 1B

Continued from IB
dealerships, said the goal
is to aupport teachers.
"They are one of our
most valuable assets," he
said of control of the said
Alachus Courty School
Board, and the honor
teacher received was
well-deserved.
"They don't get enough
thank yous and recognition," she said.
Emma Lipsky, who
teaches thrid grade at
Stephen Foster Elementary, and if was a special
honor because of the kind
words she received from

words she received from her students. "The students are why I'm here," she said.

Contact Joey Flechas at 338-3166 or joey.flechas@

Teachers appreciated

Here is the list of Gatoriand Jealerships Teacher Appre-ciation Award winners: Alachus Elementary: Kate Endelizon, fourth/fifth combo class teacher. Archer Elementary: Cherith Davenport, gifted Teacher.

Bishop Middle: Cyndi Dunphy, reading and language arts

Buchholz High: Marilyn
Booher, chamietre

Booher, chemistry
Chiles Elementary:
Laura Vansickie, third grade
Duval Elementary:
Brunilda Lopez, third grade
Eastside High School:

Ann Nicrois

J.J. Finley Elementary:
Emily Monda Poe, fourth
grade teacher
Fort Clarke Middle:
Dikassa Dixon

Dikassa Dixon Stephen Foster Elemen-tary: Emma Upsky, 3rd grade magnet teacher Galnesville High School: Kelly Corbett, sci-ence teacher

Glen Springs Elemen-tary: Coralyn Carey, fourth Hawthorne Jr./Sr. High: Elizabeth Treese, math, tech-nology and journalism Hidden Oak Elemen-

tary: Jennifer Colon, second

grade High Springs Elemen-tary: Jackie Michael Horizon: John Montmar-

quette Idyiwild Elementary: Sandy Tysowsky, ithird grade Irby Elementary: Lorena Sanchez, second grade A. Quinn Jones Center: Susan Burchfield Kanapaha Middle: Amy

Storch
Lake Forest Elemen-tary: Amanda Hooghuis Sidney Lanier Center: Cassandra Anderson Lincoln Middle: Johanna Forks arkanged math

Focks, advanced math Littlewood Elementary: Denise VanValey Meadlowbrook Elemen-tary: Dawn Moore, second

grade Mebane Middle: Aman-da Rose, first-year teacher, 7tfv8th grade reading Metcaffe Elementary:

Sunny Heo Newberry Elementary: Julie Williams Newberry High: Dulcy

Norton Elementary:

Norton Elementary: Lindy Freeland, first-year kindergarten Oak View Middle: Barbara Brock Rawilings Elementary; Nate Shenk Santa Fe High School: Nate Bisco, band director Shelf Elementary; Lynn Emmerich Talbut Elementary

Emmerich Talbot Elementary: Kasia Malinowski TernWilliger Elementary: Evelyn Jackson Waldo Elementary: Diane Fuller

Westwood Middle: Cur-tis Ericson, seventh grade

science Wiles Elementary: Cheryl Ferguson Williams Elementary:

PARKER: She was praised for being ready to listen

Continued from 1B

Continued from IB
she said in an interview earlier in
the day. "We are five people
privileged to decide for all the
citizens."
In late 2007, Parker joined the
commission without opposition
to finish a year left on an unexpired term. The next year, she
won election to a full flour-year
term. City commissioner is one in
the long list of roles she has held
in life. Some others include
widowed, single mother, corrections officer, caretaker to her
mother and on their family membern and an involved cirizen.
"I have always bean is takecharge person," she said.
Some BÜ years ago, Parker's
handand, a Cdumbus, Ohio,
police officer, died in a flash flood

while fishing. At the time, the had a young child and was seven months' pregnant. With \$50 in the criminal justice and jail system to he bank, she got work in the criminal justice and jail system to support the Family and rose to the rank of sergeant before retiring in 1979.

A few years later, she moved to Gamesville and then Archer, where she reconnected with and took care of the mother who had left her family when Parker was only 7. Her mother passed away and then, in 2002, her last living brother died. It was then that former City Commissioner Roberta Lopez stopped by Parker's house while campaign door to door. They forged a rarker's house while campaign ing door to door. They forged a friendship and Lopez encour-aged Parker to get involved in city government and attend

commission meetings.

Parker became a regular at City
Hall and decided that more Hall and decided that more residents in southwestern Alachua County should do the same. To draw them in, she started an "honors table" program in 2003 to commemorate the contributions of the city's

the contributions of the city's everyday people and everyday people. Area business owner Crist Crewford was one of the people Parker decided to honor. She ended up being a real good friend," Crawford said. "You could always tell her what was on your mind and she could relate. She down to earth."

Just as Lopez talked Parker into standing meetings, it was Lopez who talked her into filling the yearney on the commission in late 2007, Lopez said Parker

turned out to be an "excellent" commissioner — ready to lister to the citizens while always

120806E

voicing her own opinion on issues.

Mayor Frunk Ogborn recalled that Patters' hard work in helping to accure grant funding for the renovation of the city's community center included delivering grant documents to Tallahassee in person.

Ogborn described Parker as a "woman who has given freely of

Cegborn described Fader as a Cegborn described Fader as given freely of her time, her windom and her energy with no expectation of anything in return. Parker would not call Tuesday a retirement but a "change of position." She said she plans to remain involved in city government and continues attending commission meetings.

DIABETES: Childhood obesity a factor

Continued from IB

Enough exercise," said

Kathryn A. Farler, the
program manager for
diabetee education and
nstration therapy at
UF&Shands. The pancreas
produces insulin, a
hormone, to regulate the
body's blood-sugar level.
"Your pancreas has only
so much insulin that it
will produce. If you take
in too many calories, the
body wears out it;"
sulin produce to the
body bears out it;"
sulin to a baseball pitcher's
capacity to pitch over a
lifetime. The pitcher has
to take periodic breakin
just like the pancreas.
Parker said.

But peeple who have
But peeple who have

rarker said.
But people who have
grown up "super-sizing"
are now being diagnosed
with diabetes, "We're

are now being diagnosed with diabetes. "We're beginning to see the recently of childhood obesity? Parties and "Thatiant na endocrine problem". At the accreening, Parties problem. At the accreening, Parties diaphyed blood vials filled with augar to show how much augar is in a 12-ounce acoda. While the tactic has worked to diacourage people from certain dietary choices, Parker puts more emphasis on exercise for diabetes prevention:

"Feople who exercise use their insulin very

"People who exercise use their insulin very efficiently," Parker said. "Exercise is the elixir. You don't have to run a marathon. Just get up ar move a little more than

move a little more than you did yeaterday."
Jenna Bilodeau, 19, a UF pre-med student, stopped by to get acreemed because she was diagnosed six months ago with hypoglycemia, a condition in which blood-sugar levels are too low. Bilodeau's blood

Diabetes Awareness Week events

11 a.m.-2 n.m.: Screening at Shands UF Atrium, 1600 Archer Road. 11 a.m.-4 p.m.: At Student Health Care Center, 280 Fletcher Drive Fietcher Drive 5:30 p.m.: World Diabetes Day lighting of UF Century Tower

11 a.m.-2 p.m.; Screening at UF&Shands Family Medi-cine at Main Street Clinic, 1707 N. Main St.

cine at Main Street Clinic, 1707 N. Main 95: PRIMAY

9 a.m.-noori: Research and Patient Care presentation,
PRIPE Complex, Room G-103, 1225 Center Drive.
8 a.m.-2 pm. and Saturday 9 a.m.-noori: Raccar driver
Ryan Reed, who has Type I diables, will meet fand
Show people his Ford Fasion simulator show car Circle
between Health Profession/Murriag/Pharmacy Complex
and the Biomedical Sciences Building.

sugar was normal Tuesday. "I just ate a Snickers, so that probably helps," Bilodeau said, adding that Bilodeau said, adding that diabetes runs in her family, so she pays even more attention to what she eats. "Teat a lot of couscous, veggies, apples and peanut butter."

While Type 2 diabetes is four the most range a.

While Type 2 diabetes is for the most part a preventable condition with lifestyle modification. Type 1 runs in families and is harder to prevent. Schatz said that if you have a relative with Type 1 diabetes, you have a 15-fold increase of getting it, compared to the second of the s

ers are at the foretroin of trying to understand risk assessment and preven-tion of Type 1 disbetes and will present some of their recent findings Friday morning at the Health Frofessions/ Nursing/Pharmacy

Complex.
UF will host three more screening events this week. Parker said she hopes to top the number of people—250—who got screened last year. She said it's particularly important to get the people who normally walk away.
"It's only a drop of blood and five seconds," also said, adding that people also can take a celf-assessment card and consult their doctor if

consult their doctor if they are at high risk of diabetes. To make diabetes awareness week more

To make diabetes awareness week more fun, organizers are hosting a hule hoop competition at 5 p.m. today. "The symbol of diabetes awareness is a circle, and that's a hule hoop." Parker and. "It's ercise, and people n

exercise."
Organizers also will
light UF's Century Tower
blue at dusk. City Hall, all fire stations and some area churches also will turn on a blue light to commemorate the day.

Obituary Information

All oblituaries are paid notice and are placed by the funeral home or crematorium handling the arrangements as a service to the family.

For more information: 337-0304 or 374-5017 obits@gvillesun.com fax: (352) 338-3131



PUBLIC NOTICE

A Neighborhood Workshop will be held to discuss a A Neignbormood workstop will be lead to discuss a proposed Small-scale Comprehensive Plan Amendment and Rezoning for a site located on Alachua Comp. Tax Purcels 13431-000-000 and 13343-000-000. The proposed changes will anend the Future Land Use category from Residential High-Density (RH) to Urban Mixed-Use 2 (UMU-2) and ning district from Residential High-Density (RH-1) to Urban Mixed-Use 2 (UMU-2)

This is not a public hearing. The workshop's purpose is to inform neighboring property owners of the proposal's nature and to seek their comments.

The workshop is Thursday, November 29, 2012, at 6:00 p.m. at the Alachua County Library Headquarters, Foundation Room, 401 East University Avenue, Gamesville, FL 32601.

Craig Brashier, AICP Phone Number: (352) 331-1976



HEARING BEFORE CITY PLAN BOARD DECEMBER 3, 2012

The Plan Board of the City of Gainesville, FL will discuss the following Item at a Public Hearing scheduled on Monday, December 3, 2012 starting at 6:30 P.M. or as soon thereaf ter as may be heard, in the City Hall Building, 1st floor City Commission Auditorium, located at 200 E. University Avenue, Gainesville, FL FOR INFORMATION CALL, 352-334-5022



Petition No. PB-12-134 CPA

City Plan Board. Amend the City of Gainesville Comprehensive Plan Future Land Use Element to change the permitted uses in the Industrial and Public Facilities land use categories.

"If any person decides to appeal a decision of this body with respect to any matter considered at the above-refer-enced meeting or hearing, his/she will need a record of the proceeding, and for such purposes, it may be necessary to ensure that a verbatim record of the proceedings is ord includes the testimony and evider pon which the appeal is to be based".

PERSONS NEEDING SPECIAL ACCOMMODATION SHOULD CONTACT THE EQUIAL DEPORTUNITY DEPARTMENT AT 392-334-5951 (TTD 392 334-2089) AT LEAST 48 HOURS PRIOR TO THE MEETING DATE.

COUNTY: Opts out of septic inspection

Continued from 1B

using interest revenue from the CHOICES fund

uning interest revenue from the CHOICES fund was dismissed by county staff after interin County Manager Richard Drummond called it sconomically unvisible. Cue Tran, a 28 year- old University of Florido from the Flathful program coordinator, and she was escited to see local government support an important public health effort. This such a unique opportunity" she said. "And everyone sees the value in it." The commission also world unanimously Tuesday to op our of a support of the seed of the see

evaluations every five years.

It is one of 19 Florida counties with first magninule operings that have been asked to decide whether to not out of the program by Jan. 1, 2013. High Springs is one of three municipalities also given this choice.

Alsohia County has three first magnitude springs, which pump 65

million gallons of fresh water per day: the Santa Fe Rise, Hornsby and Treehouse springs. As of October, 11 of the

other 18 counties had decided against the plan, decided against the plan which was hid out in House Bill 1263, a Department of Health reorganization measure that passed the state Legislature in April. The bill repealed a Florida-wide inapection program passed in 2010 that mandated reviews o all septic systems by

that mandated reviews of all septic systems by qualified contractors every five years. If Alachus County had implemented the program, eligible homeowners with septic tanks would have had to pay for the twice-a-decade inspections and a concedion a numeric out. inspections and a coinciding pumping out of their systems.

coinciding pumping out of their systems. Theaday's regular commission meeting was the last for Commissioners Paula DeLaney and Winston Bradley, who will be replaced by incoming board members Robert "Hutchinson and otate Rep. Charles S. "Chuck" Chestnut IV when they are sworn into office on

New 20.

Both received engraved gifts for their service, sitcluding the traditional gift of a gave for DeLaney as the outgoing chair. Bradley, who was appointed to the board in February as former Commissioner Rodney Long's replacement, asid it was a challenging but rewarding experience.

itwins a challenging but reverse a challenging but rewarding experience.

"If I have any regrets, my greatest regret in really that we were not able to give the employees a raise, and I'm hoping the new commission will be able to do that," Bradley raid.

Def.aney, who wan elected to the board in 2004 and before that served on the Gamesville City Commission and as mayor, thanked county stuff across all departments for their support.


attiff across all depart-ments for their support.
"Serving in local government has truly been the most exciting and educational experi-ence of my life, and I am very proud to have had this opportunity," she said.

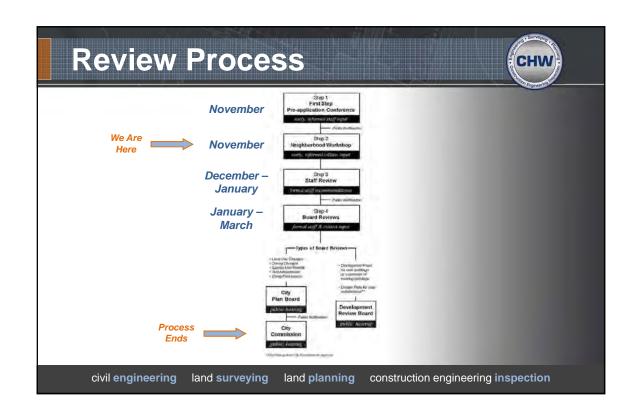
Contact Morgan Watkins at 338-3104 or morgan. watkins@gvillesun.com.

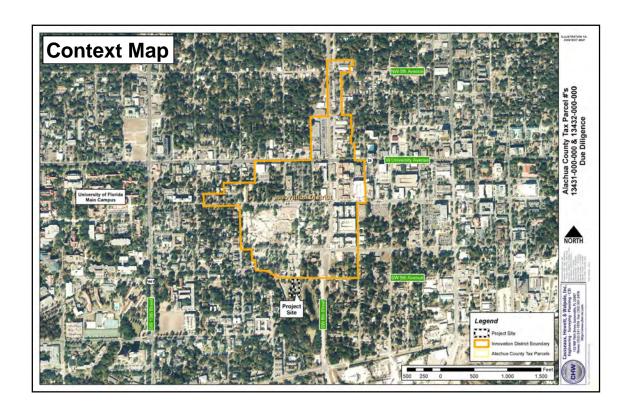
	120806E
Workshop Presentation	



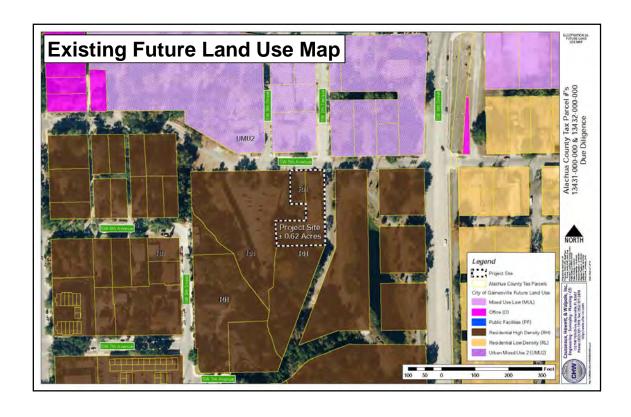
The purpose of the neighborhood workshop: • The City of Gainesville requires Small-scale Comprehensive Plan Amendment (SsCPA) and Rezoning applicants to host a neighborhood workshop • The workshop's purpose is to inform neighbors of the proposed development's nature and to get feedback early in the development process • This workshop provides the applicant with an opportunity to mitigate concerns prior to the application's submission civil engineering land surveying land planning construction engineering inspection

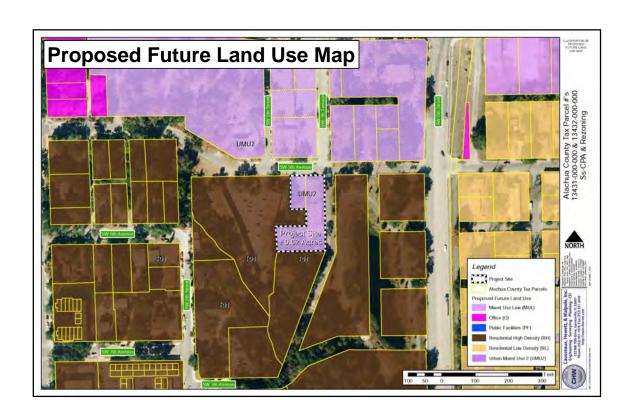






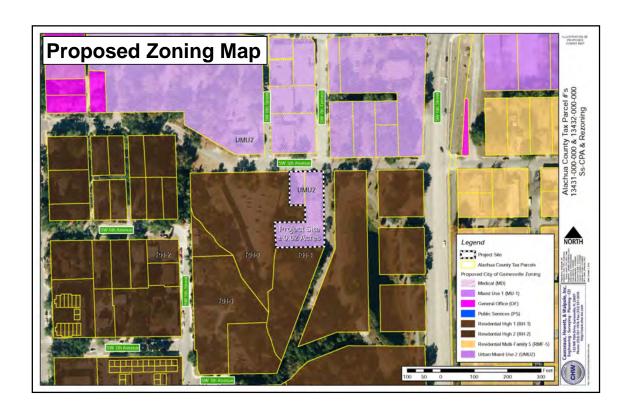






120806E





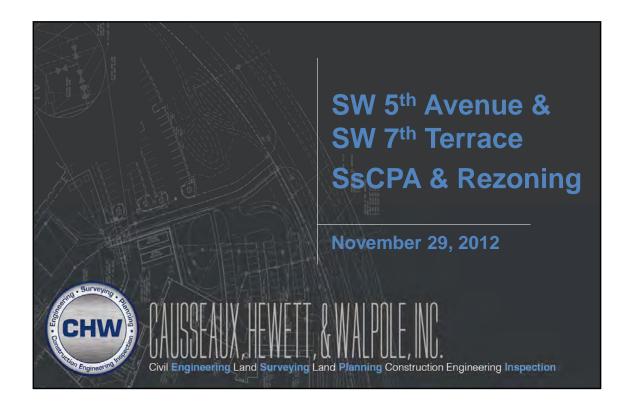
Justification



- Redevelop a vacant, boarded-up structure
- Positive example of infill development
- Supports the Innovation District's intended development pattern
- Promotes mixed-use development patterns
- Enhance the aesthetics of the neighborhood
- Generate additional tax revenue

civil engineering land surveying

land planning construction engineering inspection



	120806E
	1
Sign-in Sheet	
	1
	1

SIGN-IN SHEET

NEIGHBORHOOD WORKSHOP

Date: November 29, 2012

6:00

Time: 5:30 pm

Place: The Alachua County Library Headquarters, Foundation Room

401 East University Avenue

Gainesville, FL 32601

RE: SW 5th Avenue - Small-scale Comprehensive Plan Amendment and

Rezoning Applications

No.	Print Name	Street Address	Signature
1	Peter McNiece	Trimark Properties 3215W 1312 ST	Peter M. Vm
	John Flamon	Trimark Properties	X
3	Rob Edmunds	II	Alem)
4	HOMARO MCLEAN	CKINNES VIGNOLA MCLEAN	Millio.L.
5			
6			
7			
8			
9			

	120806E
Workshop Minutes	
WOIRSHOP Milliates	

SW 5TH AVENUE & SW 7TH STREET NEIGHBORHOOD WORKSHOP MINUTES NOVEMBER 29, 2012 at 6:00 P.M. THE ALACHUA COUNTY LIBRARY HEADQUARTERS, FOUNDATION ROOM

Recorded and transcribed by Causseaux, Hewett, & Walpole, Inc. staff.

Causseaux, Hewett, & Walpole, Inc. - Craig Brashier (CB)

Ryan Thompson (ŔT)

Property Owner Representatives – John Fleming (JF)

Peter McNiece (PM) Rob Edmunds (RE)

Skinner Vignola McLean, Inc. – Howard McLean (HM)

There were no attendees other than the project's property owner representatives and their architect, Skinner Vignola McLean, Inc. Craig Brashier was prepared to give an informational PowerPoint presentation, which contained the required neighborhood workshop elements, to attendees and allow them to ask questions regarding the proposed Small-scale Comprehensive Plan Amendment and Rezoning request. Since there were no attendees, the presentation was not given. CHW staff and the client stayed for a half an hour to ensure no attendees were running late. The meeting concluded at 6:30 p.m.

I:\JOBS\2012\12-0365\Workshop\Mtg. Minutes_12-0365_NHWS_121129.doc

120806E

Application Package Table of Contents

- 1. Cover Letter
- 2. CPA Application
- 3. Owner Affidavit
- 4. Legal Description
- 5. Tax Records and Warranty Deeds
- 6. Neighborhood Workshop Materials
- 7. Justification Report
- 8. Map Set

SW 5th Avenue & SW 7th Terrace

Small-scale Comprehensive Plan Amendment Justification Report

Prepared for Submittal to: The City of Gainesville, Florida

Prepared on Behalf of:
Heritage Investments Group of Gainesville, LLC

Prepared by:

Causseaux, Hewett, & Walpole, Inc. Engineering · Surveying · Planning · CEI 132 NW 76th Drive, Gainesville, FL 32607 Phone: (352) 331-1976 Fax: (352) 331-2476 http://www.chw-inc.com

December 17, 2012

PN 12-0365

Table of Contents

Executive Summary	1
Statement of Proposed Change	2
Impact Analysis	5
Consistency with City of Gainesville Comprehensive Plan	10
Urban Sprawl Analysis	15
List of Tables	
Table 1: Surrounding Future Land Use and Zoning Designations	2
Table 2: Projected Trip Generation	7
Table 3: Projected Potable Water Capacity	8
Table 4: Projected Sanitary Sewer Capacity	8
Table 5 Projected Solid Waste Capacity	8
Table 6: Projected Public School Student Generation	8
Table 7: Projected Public School Capacity	9
List of Illustrations	
Figure 1: Aerial Map	2
Figure 2: Existing Future Land Use Map	3
Figure 3: Existing Zoning Map	3
Figure 4: Proposed Future Land Use Map	4
Figure 5: Topography, Wetlands, & FEMA Floodplain Map	5
Figure 6: Natural Resources Conservation Service (NRCS) Soils Map	

Executive Summary

Causseaux, Hewett, & Walpole, 120806E

Engineering • Surveying • Planning

To: Mr. Erik Bredfeldt, AICP, Ph.D., Planning and Development Director #12-0365

From: Gerry Dedenbach, AICP, LEED® AP, Director of Planning and GIS Services

Date: December 17, 2012

Re: SW 5th Avenue & SW 7th Terrace

Small-scale Comprehensive Plan Amendment (SsCPA) Application

Jurisdiction:	Intent of Development:
City of Gainesville	Multi-Family Residential and/or Mixed-
	Use Development
Description of Location:	
717/721 SW 5 th Avenue, Gainesville, FL 32601	
Parcel Numbers:	Acres:
13431-000-000 and 13432-000-000	± 0.62 acres

Current Future Land Use Classifications:

Residential High Density (RH) (±0.62 acres)

The Residential High Density (RH) category shall allow single-family and multi-family development at densities from 8 to 100 dwelling units per acre. This Future Land Use classification identifies those areas within the City that, due to topography, soil conditions, surrounding land uses and development patterns, are appropriate for high-intensity multi-family development, traditional neighborhood development, and secondary retail and office uses scaled to serve the immediate neighborhood.

Proposed Future Land Use Classification:

Urban Mixed-Use 2 (UMU-2) (±0.62 acres)

The *Urban Mixed-Use 2 (UMU-2)* category allows a mixture of residential, retail and office/research uses. The Urban Mixed districts are distinguished from other mixed-use districts in that they are specifically established to support biotechnology research in close proximity to the University of Florida. An essential component of the district is orientation of structures to the street and pedestrian character of the area. Retail and office uses located within this district should be scaled to fit into the character of the area. Residential density shall be limited to 100 units per acre with provisions to add up to 25 additional units per acre by special use permit. All new development must be a minimum of 2 stories in height. Building height shall be limited to 6 stories and up to 8 stories by special use permit. Land development regulations shall set the appropriate densities; the distribution of uses; design criteria; landscaping, pedestrian, and vehicular access.

Existing Maximum Density / Intensity

Residential High Density (RH):

 $(\pm 0.62 \text{ acres } \times 100 \text{ dwelling units (du)}) = 62 \text{ du}$

Proposed Density/Intensity

Urban Mixed-Use 2 (UMU-2):

Residential: $(\pm 0.62 \text{ acres } \times 100 \text{ dwelling units } (du)) = 62 \text{ du}$

Nonresidential: $(\pm 0.62 \text{ acres } \times 100\% \text{ maximum lot coverage}) = 27,007 \text{ square feet}$

Net Change

This SsCPA application does not increase or decrease the site's allowable number of dwelling units. However, the SsCPA will allow for ±27,000 square feet of nonresidential space.

STATEMENT OF PROPOSED CHANGE

This Small-scale Comprehensive Plan Amendment (SsCPA) application requests to change the existing Future Land Use (FLU) classification on a ±0.62-acre site (Alachua County Tax Parcels 13431-000-000 and 13432-000-000) from Residential High Density (RH) to Urban Mixed-Use 2 (UMU-2). The site is located on the south side of SW 5th Avenue, one (1) block west of SW 6th Street. The site currently contains two (2) vacant buildings and associated parking lot.

The requested SsCPA is companion to a zoning change that requests the Urban Mixed-Use 2 (UMU-2) zoning category. The proposed amendments satisfy the logical nexus test because contiguous parcels to the north are also designated the requested UMU-2 FLU classification and zoning category.



Figure 1: Aerial Map

The project site fronts SW 5th Avenue to the north. The site's eastern boundary is adjacent to SW 7th Terrace, which is a vacated right-of-way, and a park. Immediately to the south is an undeveloped lot, and St. Croix apartment complex abuts the property to the west. Surrounding FLU and zoning designations are summarized in *Table 1*.

Table 1: Surrounding Future Land Use and Zoning Designations

Direction	Future Land Use Designation	Zoning Designation
North	Urban Mixed Use – 2	Urban Mixed Use – 2
East	Residential High Density	Residential High – 1
South	Residential High Density	Residential High – 1
West	Residential High Density	Residential High – 1

Figures 2 and 3 depict the existing FLU Map (FLUM) and Official Zoning Atlas.



Figure 2: Existing Future Land Use Map



Figure 3: Existing Zoning Map



Figure 4: Proposed Future Land Use Map

The current Residential High Density (RH) FLU classification only allows for a limited, single use, residential. The Urban Mixed-Use 2 (UMU-2) FLU classification allows for a mixture of commercial, office, and residential uses that are supportive of the University of Florida, Santa Fe College, and neighboring residences and businesses by allowing greater diversity in the uses permitted on the property. The site's proximity to downtown, the Innovation District, and the University of Florida's main campus make for an ideal location for the requested UMU-2 FLU classification.

The proposed SsCPA is compatible with adjacent residential and mixed-use designated parcels that consist of multi-family residential and office/commercial uses. As illustrated in *Figure 4*, parcels immediately to the north are currently designated UMU-2 FLU classification.

The proposed SsCPA creates a cohesive FLU designation across SW 5th Avenue, extending the UMU-2 FLU design standards to the south. Primary design standard benefits include shallower building setbacks, defined build-to lines, established sidewalk and landscape zones, and improved glazing and building articulation standards that are not required in the RH district. Therefore, this SsCPA's approval will benefit the surrounding neighborhood.

4

IMPACT ANALYSIS

IMPACT ON RESIDENTIAL STREETS

The requested UMU-2 FLU classification does not permit any additional dwelling units. However, the requested FLU classification does permit ±27,000 square feet (sf) of nonresidential space. This increase in intensity is not expected to impact the residential streets that are located to the site's west. Specific impacts to the adjacent roadways are outlined in *Table 2*.

Anyone travelling the local streets adjacent to the project site for daily or weekly needs is already on the roadway network. Pedestrian access to and from numerous houses and apartments is possible, as well as, access to multi-modal pathways and mass transit and can reduce overall Vehicle Miles Traveled (VMT) based on redevelopment opportunity.

IMPACT ON NOISE AND LIGHTING

All surrounding uses are located within a mixed-use urban environment. The maximum potential ±27,000 sf of nonresidential space is not anticipated to have significant noise and lighting impacts on adjacent residential properties. City of Gainesville ordinances ensure landscaping and carefully placed security lighting that promote safety and compatibility among a variety of uses.

ENVIRONMENTAL FEATURES

The project is located in the City of Gainesville's urban core. As illustrated in *Figure 5*, there are no wetland or floodplain areas within the project site.

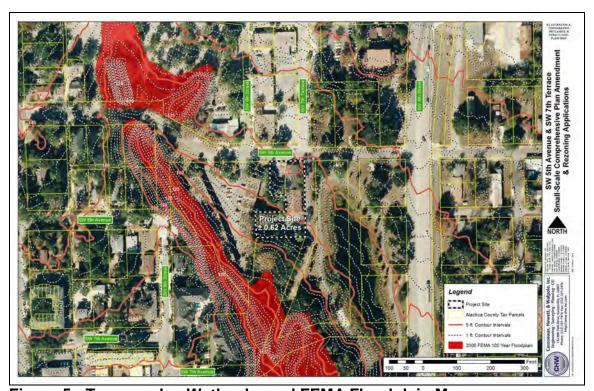


Figure 5: Topography, Wetlands, and FEMA Floodplain Map

According to the National Resources Conservation Service (NRCS), the on-site soil types are Urban Land and Blighton-Urban Land Complex (*Figure 6*). These soils are suitable for urban-type development.

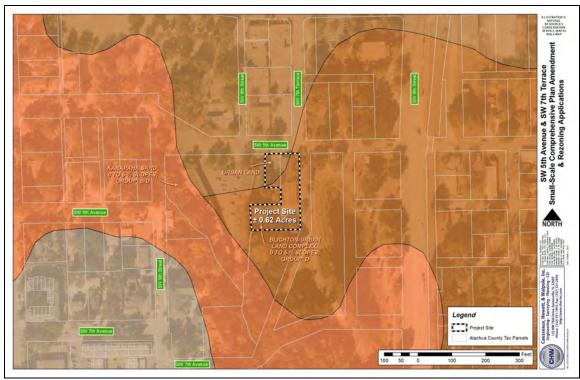


Figure 6: Natural Resources Conservation Service (NRCS) Soils Map

Three small trees are located along the existing vacant building's eastern façade while the site's majority of trees are located in the property's southwestern corner. These trees may be preserved where practicable to buffer adjacent uses. Trees that are not able to be saved will be replaced in accordance with City of Gainesville Land Development Code (LDC).

HISTORIC AND ARCHEOLOGICAL RESOURCES

According to the Florida Division of Historical Resources (DHR), no archeological resources are located on the property.

COMMUNITY CONTRIBUTIONS

The proposed SsCPA is consistent with the City of Gainesville Comprehensive Plan and LDC. The site's potential redevelopment will revitalize an underutilized site, increase employment opportunities in the area, and promote a live-work environment. The approval of this SsCPA application also provides an opportunity to redevelop the site consistent with UMU-2 design standards that promote a more defined urban-scale development by bringing buildings to the street and providing landscape and sidewalk zones. The UMU-2 design standards will also create consistency with the adjacent Innovation District and support the expansion of this development pattern and supporting uses.

POTENTIAL LONG-TERM ECONOMIC BENEFITS

The property's potential redevelopment replaces two (2) vacant, dilapidated buildings. This SsCPA serves as a catalyst for much needed redevelopment in the surrounding area. The UMU-2 FLU classification and zoning category promote mixed-use development, consistent with the City's long-term vision. Redevelopment of this site will also increase the tax base by replacing a use that was previously tax exempt.

LEVEL OF SERVICE STANDARDS

Level of Service (LOS) standards were calculated based on the density and intensity increases that may result from the proposed SsCPA. Therefore, ±27,000 sf of nonresidential space were used for the LOS calculations, as this is the increase in potential development associated with this SsCPA request.

The site is located within the City's TCEA Zone A, which was established to encourage redevelopment and infill near the University Context Area and the urban core. Developers within TCEA Zone A are responsible for providing transportation improvements that are required due to safety and/or operational conditions. Development or redevelopment within TCEA Zone A may be required to provide the following:

- a. Sidewalk connections to existing and planned public sidewalk;
- b. Cross-access connections/easements or joint driveways;
- c. Deeding of land or conveyance of required easements along the property frontage to the City, as needed, for the construction of public sidewalks, bus turn-out facilities and/or bus shelters;
- d. Closure of existing excessive, duplicative, or unsafe curb cuts or narrowing of overly wide curb cuts at the development site; and
- e. Provide safe and convenient on-site pedestrian circulation.

The proposed redevelopment allows employees and patrons to have walking access to the Regional Transit System's numerous bus routes with the Rosa Parks RTS Downtown Station located only six (6) blocks to the east along SW 5th Avenue. With respect to mass transit, specific LOS standards are not established within the City of Gainesville Comprehensive Plan. However, desired densities along major corridors have been expressed.

LEVEL OF SERVICE

The following tables summarize the public facilities capacity analysis for the SsCPA. As can be seen by the calculations, this proposed SsCPA does not degrade existing public facilities below accepted LOS standards.

Table 2: Projected Trip Generation

Category ¹ Units ²		AADT		A.M. Peak Hour		P.M. Peak Hour	
Category ¹	Units	Rate	Trips	Rate	Trips	Rate	Trips
General Office Building (ITE 710)	27	11.01	297	1.55	42	1.49	40
Total		-	297	-	42	-	40

^{1.} Source: ITE Trip Generation Manual, 8th Edition

Table 3: Projected Potable Water Capacity

System Category	Gallons Per Day
Murphy Water Treatment Plant Current Capacity ¹	30,000,000
Current Use ¹	23,400,000
Available Capacity	6,600,000
Projected Demand from SsCPA [27,007 sf x 0.15 gal per sf]	4,051
Residual Capacity After Proposed SsCPA	6,595,949

^{1.} Source: Gainesville Regional Utilities, Water and Wastewater Systems Division. Date: January 11, 2012

Conclusion: As calculated in *Table 3*, potable water capacity exists to adequately serve the proposed amendment. This application will not negatively impact the adopted Level of Service (LOS).

Table 4: Projected Sanitary Sewer Capacity

System Category	Gallons of Effluent Per Day
Main Street Water Reclamation Facility Current	
Capacity ¹	7,500,000
Current Average Demand ¹	6,080,000
Available Capacity	1,420,000
Projected Demand from SsCPA	
[27,007 sf x 0.15 gal per sf]	4,051
Residual Capacity After Proposed SsCPA	1,415,949

^{1.} Source: Gainesville Regional Utilities Water and Wastewater Systems Division. Date: January 11, 2012

Conclusion: As calculated in *Table 4*, sanitary sewer capacity exists to adequately serve the proposed amendment. This application will not negatively impact the adopted LOS.

Table 5: Projected Solid Waste Capacity

System Category	Tons of Solid Waste Per Year
Projected Impact from SsCPA [((5.5 lbs./1,000 sf/day x 27,007 sf) x 365) / 2000]	27.1
Alachua County Solid Waste Facility Capacity ¹	>10 years

^{1.} Source: Alachua County Comprehensive Plan

Conclusion: As calculated in *Table 5*, solid waste facility capacity exists to adequately serve the proposed amendment. This application will not negatively impact the adopted LOS.

^{2.} Unit = 1,000 square feet

Table 6: Projected Public School Student Generation

	Units ¹	Elementary	Middle	High
Generation Rates ²				
Single Family Units	-	0.159	0.080	0.112
Multi-family Units	-	0.042	0.016	0.019
Calculations				
Single Family Units	0	0	0	0
Multi-family Units	0	0	0	0
Total	0	0	0	0

Table 7: Projected Public School Capacities

School ¹	Adjusted Permanent Program Capacity ²	11/15/12 Enrollment School Year ²	Estimated Students Created by SsCPA at Build-out ³	Actual Available Capacity
Finley Elementary	503	548	0	108.9%
Kanapaha Middle	1,080	968	0	89.6%
Gainesville High	1,935	1,815	0	93.8%

Source: City of Gainesville Planning Division, School Concurrency Service Area (SCSA) Maps

Conclusion: As calculated in Tables 6 and 7, there are no additional single-family or multi-family dwelling units associated with this proposed amendment. This application will not negatively impact the adopted LOS.

Unit = number of dwelling units
 Source: School Board of Alachua County: 2009-2010 Five Year District Facilities Plan

Source: School Board of Alachua County: School Capacity vs. Enrollment. Dated: November 15, 2012
 Source: Table 6: Projected Public School Impact

CONSISTENCY WITH CITY OF GAINESVILLE COMPREHENSIVE PLAN

FUTURE LAND USE ELEMENT

The proposed SsCPA site is currently designated Residential High Density (RH) FLU classification. The requested FLU classification change to Urban Mixed-Use 2 (UMU-2) is consistent with the accompanying rezoning request for the Urban Mixed-Use 2 (UMU-2) zoning district category. The UMU-2 designations permit a mixture of residential and nonresidential uses designed to promote both pedestrian and transit use in the City of Gainesville's urban core.

Future Land Use Element (FLUE) Policy 4.1.1

Urban Mixed-Use 2 (UMU-2: up to 100 units per acre)

This category allows a mixture of residential, retail and office/research uses. The Urban Mixed districts are distinguished from other mixed-use districts in that they are specifically established to support biotechnology research in close proximity to the University of Florida. An essential component of the district is orientation of structures to the street and pedestrian character of the area. Retail and office uses located within this district should be scaled to fit into the character of the area. Residential density shall be limited to 100 units per acre with provisions to add up to 25 additional units per acre by special use permit. All new development must be a minimum of 2 stories in height. Building height shall be limited to 6 stories and up to 8 stories by special use permit. Land development regulations shall set the appropriate densities: the distribution of uses: design criteria; landscaping. pedestrian, and vehicular access. Land development regulations shall specify the criteria for the siting of public and private schools. places of religious assembly and community facilities within this category.

Response: The site is located proximate (three (3) City blocks) to the University of Florida and downtown, allowing an opportunity to support both biotechnical research and downtown businesses alike. The site's redevelopment will ensure a pedestrian-friendly environment, consisting of sidewalks and modest build-to-lines. The site's redevelopment encourages similar efforts in the Innovation District immediately across SW 5th Avenue and helps support additional area residences and businesses.

FLUE Policy 1.1.3

Neighborhoods should contain a diversity of housing types to enable citizens from a wide range of economic levels and age groups to live within its boundaries.

Response: The proposed amendment will continue to allow multi-family housing, which adds to the housing type diversity in the area. The area

120806E

currently has a mixture of single-family, duplex, and multi-family housing types that are available in a variety of price points.

FLUE Goal 2

Redevelop areas within the City, as needed, in a manner that promotes quality of life, transportation choice, a healthy economy, and discourages sprawl.

Response: The proposed SsCPA promotes the redevelopment of an underutilized site within the City of Gainesville's urban core. The site is in close proximity to several RTS transit lines, including the Rosa Parks RTS Downtown Station, and within walking distance to the Santa Fe College (SFC) downtown campus and the University of Florida (UF) main campus. As an urban infill redevelopment project, the proposal encourages economic development within the area by increasing employment and supporting additional businesses, and further discourages urban sprawl towards and beyond Interstate-75. This SsCPA will provide the opportunity to redevelop two (2) vacant buildings into a vibrant multi-family or mixed use structure, providing improved quality of life for downtown businesses and residents.

TRANSPORTATION MOBILITY ELEMENT

Transportation Mobility Element Overall Goal

Establish a transportation system that enhances compact development, redevelopment, quality of life, that is sensitive to the cultural and environmental amenities of Gainesville, and implements the vision of the "Year 2020 Livable Community" Reinvestment Plan" (Gainesville 2020 Transportation Plan) within the City of Gainesville. The transportation system shall provide equal attention to pedestrian, bicycle, auto, and public transit needs. The system should provide vehicular, public transit and non-motorized access to activity centers, community facilities, and neighborhood commercial areas. Safety and efficiency shall be enhanced by limitations and care in the locations of driveways, provision of sidewalk connections within developments and an overall effort to enhance pedestrian mobility throughout the community by improvement and provision of safe crossings. complete sidewalk and trail systems and sidewalks of adequate widths to encourage pedestrian activity. Basic transportation should be provided for transportation-disadvantaged residents to employment, education facilities, and basic services.

Response: The proposed SsCPA meets the Overall Goal of the Comprehensive Plan Transportation Mobility Element by encouraging multi-modal transportation, creating compact multi-use development proximate to transit facilities, and improving connections between uses.

The site currently has one (1) access point along SW 5th Avenue. Alignment of the existing driveway may be moved to either align with the northern property's driveway or SW 7th Terrace, as SW 7th Terrace south of SW 5th Avenue has been vacated. Transportation enhancements, which include sidewalks, may be made in accordance with the Transportation Mobility Element to improve overall pedestrian and vehicular mobility.

POTABLE WATER & WASTEWATER MANAGEMENT ELEMENT
Potable Water &Wastewater Management Element Objective 1.4

The use of existing water and wastewater facilities shall be maximized by adopting the following policies:

Response: Redevelopment resulting from the proposed SsCPA application will connect to the City of Gainesville's utilities system. As shown in *Section 3: Impact Analysis*, redevelopment of the property is not shown to exceed the City of Gainesville Potable Water or Sanitary Sewer systems' capacities. This analysis takes into account planned infrastructure enhancements outlined in the Comprehensive Plan Capital Improvements Element, which include expansions to the potable water plant and wastewater treatment plant capacities.

SOLID WASTE ELEMENT

Solid Waste Element Objective 1.1

By 2001, reduce by 50% the amount of solid waste that would have been disposed of in the absence of landfill diversion practices such as recycling, reuse and composting.

Response: Development resulting from the proposed SsCPA will utilize appropriate mechanisms for solid waste disposal, including the recycling, reuse, and composting of waste materials for on-site or off-site uses. As outlined in *Table 5: Projected Solid Waste Capacity*, New River Regional Landfill, the area's main landfill, will not be adversely impacted by site development.

STORMWATER MANAGEMENT ELEMENT

Stormwater Management Element Goal 1

Design, construct, and maintain a stormwater management system that reduces the incidence of flooding, and protects, preserves, and enhances desirable water quality conditions, and to the maximum extent feasible, preserves and utilizes the existing natural systems.

Response: Stormwater Management Facilities (SMF's) can be constructed to mitigate the potential impacts of 100-year critical duration rainfall depth. The SMF's will be designed to contain the site's stormwater and to allow

percolation into the soil rather than run directly into the downstream receiving surface waters.

PUBLIC SCHOOLS FACILITIES ELEMENT

Public School Facilities Element Goal 2

Provide adequate public school capacity to accommodate enrollment demand within a financially feasible, five-year capital improvements program.

Response: Since the proposed SsCPA does not permit an increase in potential dwelling units, no public school facility impacts are anticipated.

URBAN DESIGN ELEMENT

Urban Design Element Objective 1.2

Promote urban livability and aesthetics, including the safety, comfort, and convenience of pedestrians, bicyclists and transit users, while still providing for the needs of car drivers.

Response: The site's redevelopment can enhance the sidewalk system and public realm, which encourages greater pedestrian interaction.

Urban Design Element Objective 1.4

The City should ensure that the location of off-street surface parking lots reflects quality urban design.

Response: Parking can be located mostly to the facility's side and rear. Additional design features, such as landscaping and buffering, that promote quality urban design have been discussed throughout this report.

CONSERVATION ELEMENT

Conservation Element Goal 2

Mitigate the effects of growth and development on environmental resources.

Response: The site is within Gainesville's urban core, located on SW 5th Avenue, and one block west of SW 6th Street. There are no environmental characteristics that prohibit site redevelopment. Therefore, approval of this SsCPA application will encourage redevelopment in the City's urban core, and thereby reduce development pressure near environmental resources at the urban fringe.

Any stormwater runoff that results from the development will be mitigated in accordance with the City of Gainesville and St. Johns River Water Management District (SJRWMD) requirements.

120806E

Based on the Natural Resources Conservation Service (NRCS) soils data (*Figure 5*), on-site soils are suitable for urban-type development. Additional site-specific evaluations will be conducted during site redevelopment to determine suitability of specific locations for buildings and support structures. Existing on-site vegetation will be retained to the maximum extent practicable to help maintain soil stability.

The site was also analyzed using Federal Emergency Management Agency (FEMA) 100-year floodplain areas and the National Wetlands Inventory, and the database of Alachua County Regulated Wetlands (*Figure 6*). No floodplain or wetland areas have been located on site.

URBAN SPRAWL ANALYSIS

The approval of this SsCPA does not constitute urban sprawl. As defined in Florida Statutes, 'Urban Sprawl' means "a development pattern characterized by low density, automobile-dependent development with either a single use or multiple uses that are not functionally related, requiring the extension of public facilities and services in an inefficient manner, and failing to provide a clear separation between urban and rural uses" (§ 163.3164(51)).

The thirteen (13) indicators of urban sprawl formerly identified in Rule 9J-5, Florida Administrative Code (FAC), now repealed, are incorporated into Chapter 163. Section 163.3177(6)(a)9.a states:

"The evaluation of the presence of these indicators shall consist of an analysis of the plan or plan amendment within the context of features and characteristics unique to each locality..."

As demonstrated by the following analysis, the proposed SsCPA does not trigger any urban sprawl indicators, and adoption of this SsCPA will discourage the proliferation of urban sprawl within the City of Gainesville and Alachua County.

1. Promotes, allows or designates for development substantial areas of the jurisdiction to develop as low-intensity, low-density, or single-use development or uses in excess of demonstrated need.

Response: The site is located in the city of Gainesville's urban core, which is characterized by commercial uses located along major corridors and proximate residential neighborhoods. This amendment requests to change the site's Residential High Density (RH) FLU classification to Urban Mixed-Use 2 (UMU-2). The proposed SsCPA retains the ability to develop 62 dwelling units, as permitted under the existing RH FLU classification, while allowing the opportunity to develop up to ±27,000 square feet of nonresidential space. Therefore, this SsCPA increases only intensity on the site, and creates an opportunity for a mix of uses.

Promotes, allows, or designates significant amounts of urban development to occur in rural areas at substantial distances from existing urban areas while leaping over undeveloped lands which are available and suitable for development.

Response: The site is *not* located at the urban fringe; rather it is located within the City of Gainesville's urban core. The mixed-use UMU-2 FLU classification and the site's location in the urban core discourage development in rural areas. Approval of this SsCPA encourages other redevelopment within this area, further decreasing the need for urban fringe development.

3. Promotes, allows, or designates urban development in radial, strip, isolated, or ribbon patterns generally emanating from existing urban developments.

Response: The site is located in the City of Gainesville's urban core. The proposed amendment promotes a mix of uses on a single site, and is compatible with adjacent uses, such as multi-family residential, office, and retail. Furthermore, the amendment request supports and extends the mixed-use development pattern from the adjacent Innovation District.

4. As a result of premature or poorly planned conversion of rural land to other uses, fails adequately to protect and conserve natural resources, such as wetlands, floodplains, native vegetation, environmentally sensitive areas, natural groundwater aquifer recharge areas, lakes, rivers, shorelines, beaches, bays, estuarine systems, and other significant natural systems.

Response: The site is located in an urban setting, which is primarily devoid of wetlands and significant natural resource systems, with the exception of Tumblin Creek located to the property's west. The site is buffered from the creek by an adjacent parcel that contains multi-family housing. Stormwater will be mitigated in accordance with the City of Gainesville and St. Johns River Water Management District (SJRWMD) requirements.

5. Fails adequately to protect adjacent agricultural areas and activities, including silviculture, and including active agricultural and silvicultural activities as well as passive agricultural activities and dormant, unique and prime farmlands and soils.

Response: Due to the site's urban setting, no agricultural activities are adjacent to the site, nor will any be interupted or discontinued.

6. Fails to maximize use of existing public facilities and services.

Response: The site utilizes existing public facilities and services supplied by Gainesville Regional Utilities (GRU) and the City of Gainesville Public Works Department, in the form of roads, sidewalks, and other services.

7. Fails to maximize use of future public facilities and services.

Response: The site will utilize the City's existing and future public facilities and services.

8. Allows for land use patterns or timing which disproportionately increase the cost in time, money and energy, of providing and maintaining facilities and services, including roads, potable water, sanitary sewer, stormwater management, law enforcement, education, health care, fire and emergency response, and general government.

Response: The site is located in an urban area that is already supported by public facilities and services. Therefore, site redevelopment attributable to this SsCPA does not disproportionately increase the cost in time, money, or energy by providing and maintaining these facilities and services.

9. Fails to provide a clear separation between rural and urban uses.

Response: Located in the City of Gainesville's urban core, this site further defines urban space, as well as relieves development pressure at the urban fringe and in rural areas.

10. Discourages or inhibits infill development or the redevelopment of existing neighborhoods and communities.

Response: The proposed SsCPA encourages urban infill through the redevelopment of existing neighborhoods or communities. Redevelopment will significantly improve the site's visual aesthetic and potentially bring a mix of compatible uses to the surrounding community.

11. Fails to encourage an attractive and functional mix of uses.

Response: The site is currently occupied by two (2) vacant buildings that was built in the late 1950's. The proposed SsCPA allows a mixture of residential and nonresidential uses adjacent to the SW 6th Street corridor and the Innovation District. The proposed SsCPA allows attractive and functional design features that ensure compatibility with adjacent properties.

12. Results in poor accessibility among linked or related land uses.

Response: The surrounding neighborhood has a gridded street network. Sidewalks that link both nonresidential uses on arterial roadways and residential uses within the neighborhood line most streets. This site fronts SW 5th Avenue, which has a sidewalk located along its northern right-ofway (ROW). This site's redevelopment can improve the existing sidewalk system by providing connection along SW 5th Avenue's southern ROW to increase pedestrian accessibility and safety within the neighborhood. The approval of this SsCPA promotes such improvements.

13. Results in the loss of significant amounts of functional open space.

Response: The 0.62-acre site consists of two (2) vacant buildings and a parking lot. Therefore, the existing open space on-site is very limited. The site's majority of open space is located in the property's southwestern corner and may be preserved where practicable to buffer adjacent uses. The site's redevelopment will remain consistent with open space requirements as they are outlined in the City of Gainesville Comprehensive Plan and LDC.

In addition to the thirteen (13) indicators of urban sprawl, Florida Statutes section 163.3177(6)(a)9.b identifies eight (8) development pattern or urban form criteria. If four (4) or more of those criteria are met, the presumption is that the amendment discourages urban sprawl. The proposed amendment and

corresponding development are found to meet the following four (4) criteria as identified in §163.3177(6)(a)9.b.(I), (II), (III), and (VII).

 Sec. (163.3177(6)(a)9.b(l)): Directs or locates economic growth and associated land development to geographic areas of the community in a manner that does not have an adverse impact on and protects natural resources and ecosystems.

Response: The site is located in the City of Gainesville's urban core, an area characterized by both residential and nonresidential uses and minimal natural resources and ecosystems. The site is currently developed with two (2) vacant buildings and does not contain significant natural resources or ecosystems.

2. Sec. (163.3177(6)(a)9.b(II)): Promotes the efficient and cost-effective provision or extension of public infrastructure and services.

Response: The site utilizes existing public facilities and services supplied by Gainesville Regional Utilities (GRU) and the City of Gainesville Public Works Department. Any future redevelopment will retain the use of GRU and City infrastructure and services, including centralized potable water and sanitary sewer. The site's proposed mixed-use nature and adjacency to the Rosa Parks RTS Downtown Station, Santa Fe College, and the University of Florida encourages alternative transportation modes in the area. Additionally, reducing single-occupancy vehicle dependency increases the useful lifespan of roadway infrastructure throughout the City of Gainesville and Alachua County.

 Sec. (163.3177(6)(a)9.b(III)): Promotes walkable and connected communities and provides for compact development and a mix of uses at densities and intensities that will support a range of housing choices and a multimodal transportation system, including pedestrian, bicycle, and transit, if available.

Response: The site is located within the City of Gainesville's urban core and is proximate to the Rosa Parks RTS Downtown Station. Additionally, the site is located within an area heavily used by bicyclists and pedestrians, as the site is close to Santa Fe College, the University of Florida, and downtown. The mixed-use nature of the proposed SsCPA allows tenants to work in close proximity to where they live, and provide additional commercial opportunities proximate to the neighborhood.

4. Sec. (163.3177(6)(a)9.b(VII)): Creates a balance of uses based upon demands of the residential population for the nonresidential needs of an area.

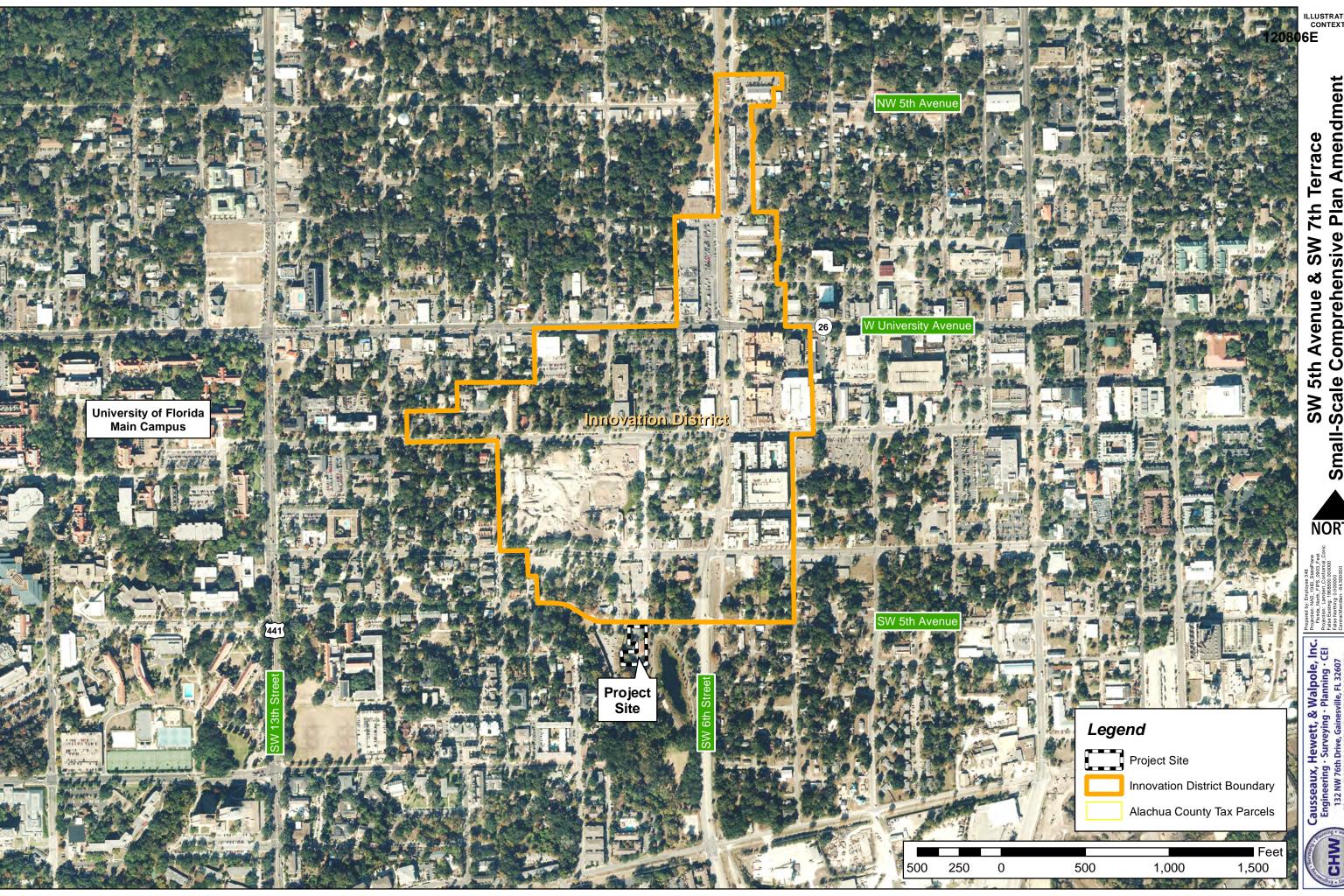
Response: This SsCPA provides nonresidential opportunities that are not currently permitted on-site while they are allowed on adjacent parcels to the north. The modest additional nonresidential space, if developed as such, will likely consist of retail or offices and provide added employment

and service opportunities to area residents. Site redevelopment will encourage redevelopment of adjacent properties, which further promotes urban infill and redevelopment in the urban core.

120806E

Application Package Table of Contents

- 1. Cover Letter
- 2. CPA Application
- 3. Owner Affidavit
- 4. Legal Description
- 5. Tax Records and Warranty Deeds
- 6. Neighborhood Workshop Materials
- 7. Justification Report
- 8. Map Set



SW 5th Avenue & SW 7th Terrace Small-Scale Comprehensive Plan Amendment & Rezoning Applications

NORTH

