LEGISLATIVE # 120616A

1
2
2
3

ORDINANCE NO. 120616

An ordinance of the City of Gainesville, Florida, amending the Future Land
Use Map and the Future Land Use Element of the Comprehensive Plan by
overlaying the land use category of "Planned Use District" on certain
property with the underlying land use categories of "Mixed-Use Low
Intensity and Mixed-Use Residential" known as "University Corners'
generally located between West University Avenue on the South, Northwes
3rd Avenue on the North, Northwest 13th Street (US 441) on the East, and
Northwest 14th Street on the West, as more specifically described in thi
ordinance; providing development conditions; providing directions to the
City Manager; providing a severability clause; providing a repealing clause
and providing an effective date.

WHEREAS, the Planned Use District (PUD) land use category is an overlay land use district, which may be applied to any specific property in the City, that allows the consideration of unique, innovative or narrowly construed land use proposals that might otherwise not be allowed in the underlying land use category; and

WHEREAS, the property that is the subject of this ordinance has underlying land use categories of Mixed-Use Low-Intensity and Mixed-Use Residential; and

WHEREAS, on May 9, 2005, the City Commission adopted Ordinance No. 040656, which overlaid the Planned Use District (PUD) land use category with implementing land use regulations on the subject property; on May 14, 2007, the City Commission adopted Ordinance No. 060733, which amended the subject property's Planned Use District (PUD) land use overlay and implementing land use regulations; and

WHEREAS, by initiation of a petition by the owners of the subject property, notice was given as required by law that the subject property's Planned Use District (PUD) land use overlay and implementing land use regulations be amended; and

DRAFT 4/19/13

1	WHEREAS, the amendment to the subject property's Planned Use District (PUD) land
2	use overlay and implementing land use regulations proposed herein qualifies as a small-scale
3	development amendment as provided in Chapter 163, Florida Statutes; and
4	WHEREAS, notice was given as required by law and a public hearing regarding the
5	petition was held by the City Plan Board on December 3, 2012; and
6	WHEREAS, notice was given as required by law and a public hearing regarding the
7	petition was held by the City Commission on January 3, 2013; and
8	WHEREAS, at least ten (10) days' notice has been given once by publication in a
9	newspaper of general circulation notifying the public of this proposed ordinance and of a public
10	hearing in the City Hall Auditorium, First Floor, City Hall in the City of Gainesville; and
11	WHEREAS, the public hearing was held pursuant to the notice described above at which
12	hearing the parties in interest and all others had an opportunity to be and were, in fact, heard.
13	NOW, THEREFORE, BE IT ORDAINED BY THE CITY COMMISSION OF THE
14	CITY OF GAINESVILLE, FLORIDA:
15	Section 1. The Future Land Use Map of the City of Gainesville Comprehensive Plan is
16	amended by overlaying the "Planned Use District" (PUD) category on the following described
17	property that has underlying land use categories of Mixed-Use Low-Intensity and Mixed-Use
18	Residential:
19 20 21 22 23 24	See legal description attached as Exhibit "A" and made a part hereof as if set forth in full. The property is depicted on the map attached as Exhibit "B" and made a part hereof as if set forth in full. In the event of conflict or inconsistency, Exhibit "A" shall prevail over Exhibit "B."
25	Section 2. The Future Land Use Element of the City of Gainesville Comprehensive Plan

4/19/13 DRAFT

- 1 is amended by adding a new Policy 4.3.7 to read as follows:
- 4.3.7 The property governed by this policy shall be known as the University Corners Planned 2
- Use District (PUD) for land use purposes. The PUD property, as depicted on the map labeled 3
- University Corner PUD and Underlying Future Land Use in the Future Land Use Map Series, 4 5

shall be governed by the following conditions:

6 7

8

The uses permitted on the property shall be limited to commercial uses, general office and medical office uses, multi-family residential dwelling units (apartments or condominiums), a hotel, a place of religious assembly, and an above ground parking structure(s).

9 10

11 The maximum building square footage permitted for the commercial, office, hotel and 12 residential buildings shall not exceed in the aggregate 950,000 square feet.

13

14 The maximum square footage permitted for the parking structure(s) shall not exceed in the c. aggregate 380,000 square feet. 15

16 17

The maximum number of residential dwelling units shall not exceed 500 units. The maximum number of hotel rooms shall not exceed 250 rooms.

18 19

20 Useable open space (open air plaza, open air arcades on the ground level, and open air 21 pool/recreation areas on multiple building levels) shall be equal to or greater than 80,000 square 22 feet.

23 24

The maximum building height of all buildings (except the parking structure) is limited to 110 feet measured from grade level to the top of the building plate. The tower features, stairs, elevators, and elevator machine room may exceed the maximum height.

26 27 28

29

25

The maximum building height of the parking structure is limited to 110 feet measured from grade level to the top of the guard rail. The tower features, accessory recreational facilities, stairs, elevators, and elevator machine room may exceed the maximum height.

30 31 32

The maximum number of stories for all buildings (except the parking structure) is limited to ten (10) stories above grade level.

33 34

- 35 Vehicular access to the property shall be limited to ingress and egress from Northwest 14th Street, Northwest 3rd Avenue, and Northwest 13th Street (US 441). Pedestrian and bicycle 36 access to the site shall be provided by sidewalks that surround the four sides of the property. 37
- There shall be a system of plazas, arcades and sidewalks that will provide access to all uses 38
- 39 throughout the site.

40

DRAFT 4/19/13

j. The owner/developer shall construct bus shelter(s) that are architecturally compatible with the development at the development site on either West University Avenue or Northwest 13th Street (US 441), or both, at a location(s) coordinated with the City Manager through the Gainesville Regional Transit System (RTS) and the Gainesville Public Works Department.

1 2

k. This ordinance does not vest any development on the property described in Section 1 of this ordinance for concurrency as provided in the City's Comprehensive Plan. The owner/developer shall apply for and meet concurrency management standards at the time of application for development plan approval. An application for a Certificate of Final Concurrency must be submitted with the application for final development plan approval.

Section 3. A Planned Development (PD) zoning ordinance is required to implement the PUD land use overlay, and must be adopted by the City Commission within 18 months of the effective date of this amendment as provided in Section 7 of this ordinance. The underlying Future Land Use Map categories of Mixed-Use Low-Intensity and Mixed-Use Residential on the property as depicted on attached Exhibit "C" and made a part hereof are neither abandoned nor repealed; such categories are inapplicable as long as the property is developed and used in accordance with the implementing PD zoning ordinance. If the aforesaid time period expires without the adoption of an implementing PD zoning ordinance, this ordinance shall be void and have no further force and effect and the City may amend the Future Land Use Map accordingly upon proper notice and action.

Section 4. The City Manager or designee is authorized and directed to make the necessary changes to the Future Land Use Map and to the text, maps and other data in the City of Gainesville Comprehensive Plan in order to comply with this ordinance.

Section 5. If any word, phrase, clause, paragraph, section or provision of this ordinance or the application hereof to any person or circumstance is held invalid or unconstitutional, such finding shall not affect the other provisions or applications of this ordinance that can be given

DRAFT 4/19/13

1 effect without the invalid or unconstitutional provision or application, and to this end the 2 provisions of this ordinance are declared severable. 3 Section 6. Ordinance No. 040656 and Ordinance No. 060733 are hereby superseded in 4 their entirety and are hereby repealed effective on the effective date of this plan amendment. All 5 other ordinances or parts of ordinances in conflict herewith are to the extent of such conflict 6 hereby repealed on the effective date of this plan amendment. 7 **Section 7.** This ordinance shall become effective immediately upon adoption; however, 8 the effective date of this plan amendment, if the amendment is not timely challenged, shall be 31 9 days after adoption. If timely challenged, this amendment shall become effective on the date the 10 state land planning agency or the Administration Commission enters a final order determining 11 this adopted amendment to be in compliance with Chapter 163, Florida Statutes. 12 development orders, development permits, or land uses dependent on this amendment may be 13 issued or commenced before this plan amendment has become effective. 14 PASSED AND ADOPTED this day of _______, 2013 15 16 17 18 **CRAIG LOWE** MAYOR 19 20 21 APPROVED AS TO FORM AND LEGALITY: ATTEST: 22 23 24 By: By: NICOLLE M. SHALLEY 25 KURT LANNON 26 CLERK OF THE COMMISSION CITY ATTORNEY

-5-

Petition No. PB-12-124 PUD

27 28

29

This ordinance passed this day of May, 2013.

LEGAL DESCRIPTION UNIVERSITY CORNERS

A PARCEL OF LAND LOCATED IN THE L. T. ROUX SUBDIVISION AS RECORDED IN PLAT BOOK A, PAGE 155 OF THE PUBLIC RECORDS OF ALACHUA COUNTY, FLORIDA AND BEING MORE PARTICULARLY DESCRIBED AS FOLLOWS:

BEGIN AT THE NORTHWEST CORNER OF LOT 5, BLOCK 1 OF SAID L. T. ROUX SUBDIVISION, ALSO BEING THE INTERSECTION OF THE SOUTH RIGHT OF WAY LINE OF NW 3rd AVENUE AND THE EAST RIGHT OF WAY LINE OF NW 14th STREET; THENCE RUN SOUTH 89°54′05″ EAST, ALONG SAID SOUTH RIGHT OF WAY LINE OF NW 3rd AVENUE, A DISTANCE OF 314.57 FEET; THENCE RUN SOUTH 44°28′08″ EAST, ALONG SAID SOUTH RIGHT OF WAY LINE, A DISTANCE OF 21.11 FEET TO IT'S INTERSECTION WITH THE WEST RIGHT OF WAY LINE OF NW 13th STREET, (STATE ROAD 25/U.S. HIGHWAY 441); THENCE RUN ALONG SAID WEST RIGHT OF WAY LINE OF NW 13th STREET, THE FOLLOWING FOUR (4) COURSES:

- 1.) SOUTH 00°11'19" WEST, A DISTANCE OF 26.41 FEET TO THE POINT OF CURVATURE OF A CURVE CONCAVE TO THE WEST HAVING A RADIUS OF 4545.05 FEET;
- 2.) 276.32 FEET ALONG THE ARC OF SAID CURVE TO THE RIGHT, THROUGH A CENTRAL ANGLE 3°29'00", SUBTENDED BY A CHORD BEARING AND DISTANCE OF SOUTH 01°55'49" WEST, 276.28 FEET TO A POINT OF TANGENCY;
- 3.) SOUTH 03°42'40" WEST, A DISTANCE OF 235.43 FEET;
- 4.) SOUTH 09°36'26" WEST, A DISTANCE OF 48.57 FEET TO IT'S INTERSECTION WITH THE NORTH RIGHT OF WAY LINE OF WEST UNIVERSITY AVENUE, (STATE ROAD 26);

THENCE RUN NORTH 89°55′58″ WEST, ALONG SAID NORTH RIGHT OF WAY LINE OF WEST UNIVERSITY AVENUE, A DISTANCE OF 243.69 FEET TO THE SOUTHEAST CORNER OF LANDS AS DESCRIBED AND RECORDED IN OFFICIAL RECORDS BOOK 3962, AT PAGE 1339 PUBLIC RECORDS OF ALACHUA COUNTY, FLORIDA; THENCE RUN NORTH 89°55′40″ WEST, ALONG THE SOUTH LINE OF SAID LANDS, A DISTANCE OF 54.50 FEET TO THE SOUTHWEST CORNER OF SAID LANDS AND ALSO BEING ON THE EAST RIGHT OF WAY LINE OF NORTHWEST 14th STREET; THENCE RUN NORTH 00°08′06″EAST, ALONG SAID EAST RIGHT OF WAY LINE OF NORTHWEST 14th STREET, A DISTANCE OF 200.10 FEET TO THE NORTHWEST CORNER OF SAID LANDS; THENCE RUN NORTH 00°09′28″ EAST, CONTINUING ALONG SAID EAST RIGHT OF WAY LINE, A DISTANCE OF 400.52 FEET TO THE POINT OF BEGINNING. ALL THE ABOVE DESCRIBED LANDS ARE LYING AND BEING IN THE NORTHEAST 1/4 OF SECTION 6, TOWNSHIP 10 SOUTH, RANGE 20 EAST, ALACHUA COUNTY, FLORIDA.

Ε

City of Gainesville **Land Use Designations**

RL Residential Low Density (up to 12 du/acre) RMResidential Medium Density (8-30 du/acre) Residential High Density (8-100 du/acre) RH MUR Mixed Use Residential (up to 75 du/acre) Urban Mixed Use 1 (UMU-1: 8-75 du/acre; & UMU1 up to 25 additional du/acre by special use permit) UMU2

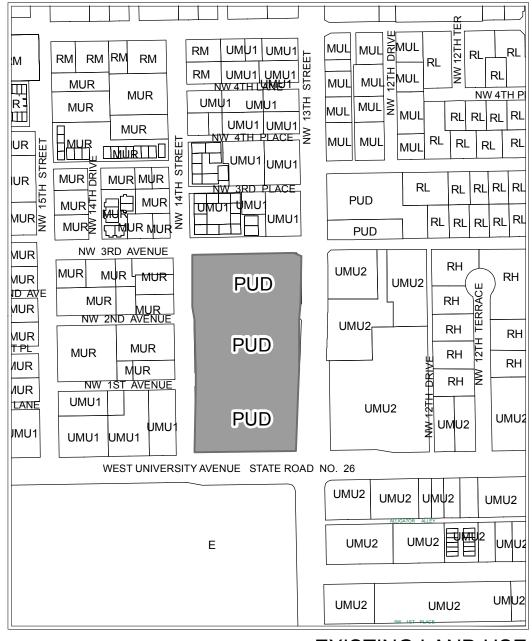
Urban Mixed Use 2 (UMU-2: 10 to 100 du/acre; & up to 25 addtional du/acre by special use permit)

Education

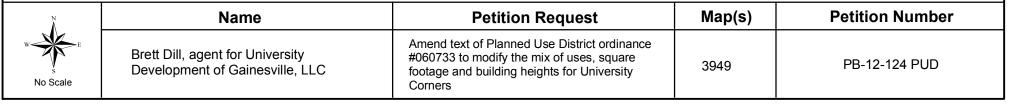
PUD Planned Use District

> Planned Devlopment amendment to modify the mix of uses, square footage and building heights for University Corners

> > Area under petition consideration



EXISTING LAND USE



City of Gainesville Land Use Designations

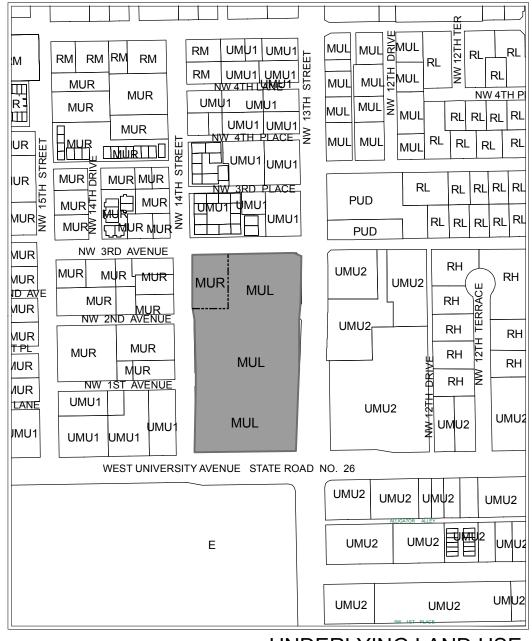
RL Residential Low Density (up to 12 du/acre) RMResidential Medium Density (8-30 du/acre) Residential High Density (8-100 du/acre) RH MUL MIxed use Low Intensity (10-30 du/acre) MUR Mixed Use Residential (up to 75 du/acre) Urban Mixed Use 1 (UMU-1: 8-75 du/acre; & UMU1 up to 25 additional du/acre by special use permit) Urban Mixed Use 2 (UMU-2: 10 to 100 du/acre; & UMU2 up to 25 addtional du/acre by special use permit)

E Education

PUD Planned Use District

Planned Devlopment amendment to modify the mix of uses, square footage and building heights for University Corners

Area under petition consideration



UNDERLYING LAND USE

