







Planning and Development Services

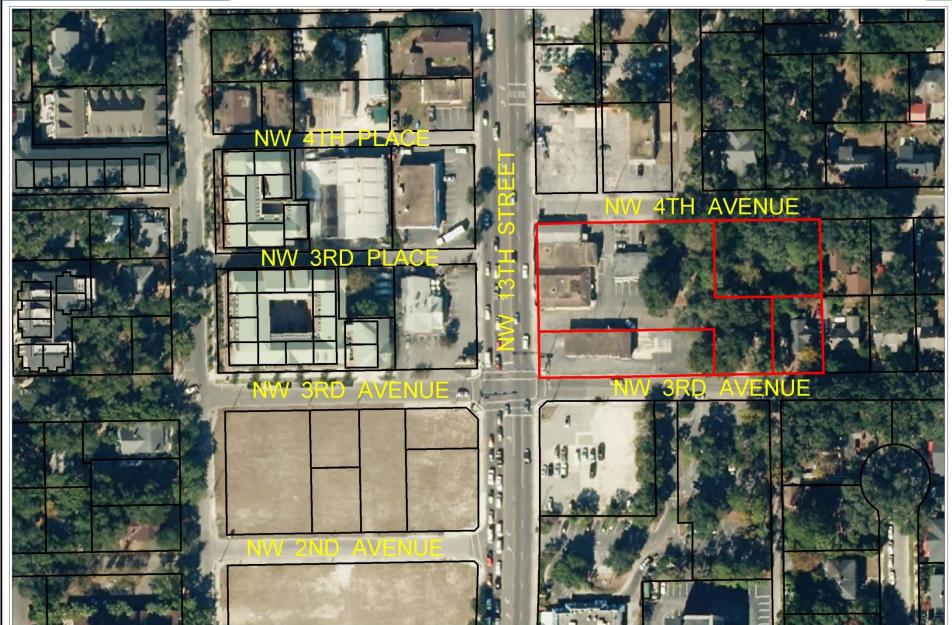
PB-13-85 PDA

Planned Development Amendment and rezoning to PD from RMF-5 (NW 13th Street Mixed Use PD)

(City Legistar No. 130515)

Prepared by Scott Wright 12/19/13







GAINE VILLE Existing Zoning Map

130515H

City of Gainesville **Zoning Districts**

RMF-5 12 units/acre Single-Family/Multiple-Family Residential 8-43 units/acre Residential High Density RH-1 8-30 units/acre Mixed Use Low Intensity MU-1 Up to 75 units/acre Urban Mixed-Use UMU-1 UMU-2 Up to 100 units/acre Urban Mixed-Use

PD Planned Development



Area under petition consideration



Major changes to PD

- Includes new 0.14-acre parcel to the southeast
- Removes 20,000 sq ft office
- Increases from 168 to 202 multifamily units
- Reduces building height from 8 to 6 stories (and 106' to 85')
- Extends parking structure further to the east
- Removes 56" heritage live oak
- Revises building elevations













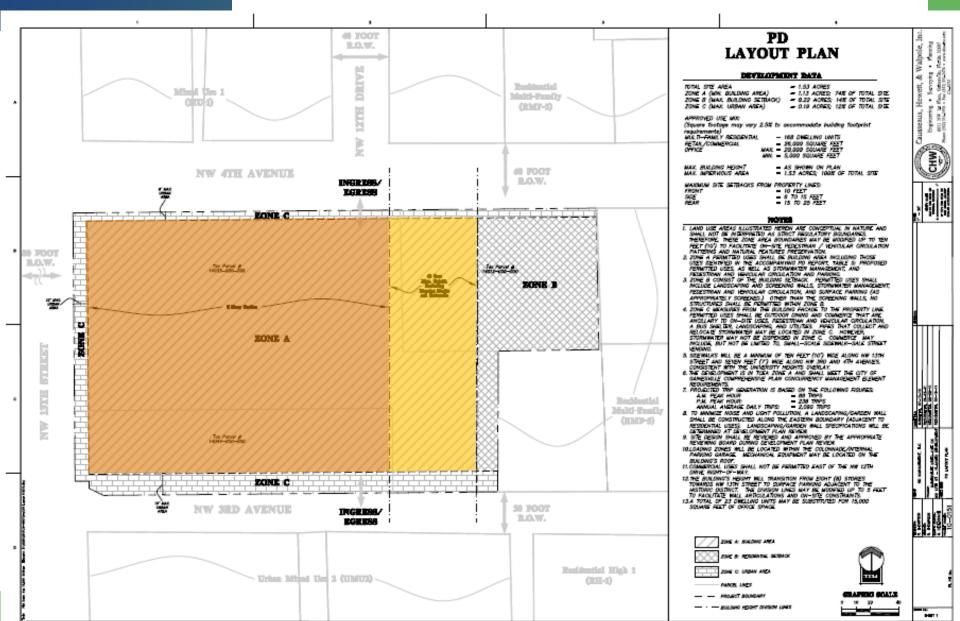






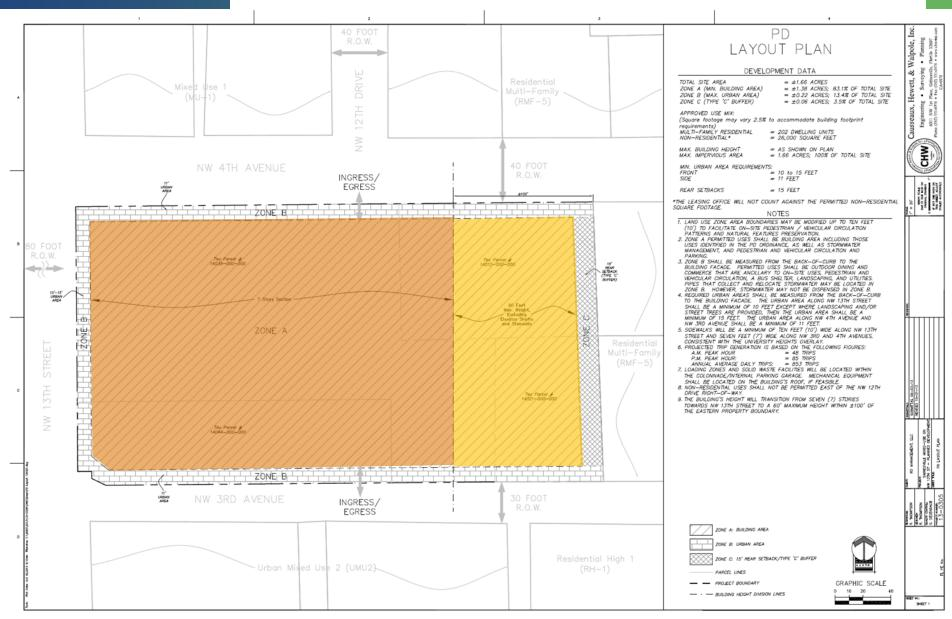


GAINE VILLE PD Layout Plan





GAINE VILLE PD Layout Plan





GAINE VILLE Building Elevations Building Elevations



View From NW 13th St.



GAINE VILLE Building Elevations Building Elevations



View From NW 4th Ave



GAINE VILLE Building Elevations Building Elevations



View From East

Staff Recommendation: 130515H

Approval of *NW 13th Street Mixed Use PD (PB-13-85)* with recommended conditions from staff and the City Plan Board