







#### Planning and Development Services

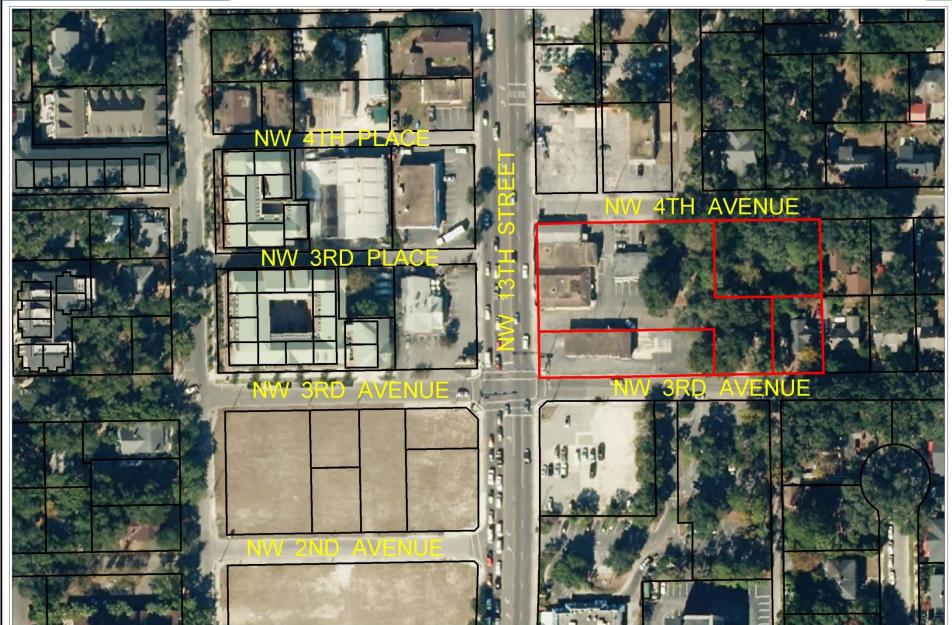
#### **PB-13-85 PDA**

## Planned Development Amendment and rezoning to PD from RMF-5 (NW 13<sup>th</sup> Street Mixed Use PD)

(City Legistar No. 130515)

Prepared by Scott Wright 1/16/14







#### GAINE VILLE Existing Zoning Map

#### 130515H

#### City of Gainesville **Zoning Districts**

RMF-5 12 units/acre Single-Family/Multiple-Family Residential 8-43 units/acre Residential High Density RH-1 8-30 units/acre Mixed Use Low Intensity MU-1 Up to 75 units/acre Urban Mixed-Use UMU-1 UMU-2 Up to 100 units/acre Urban Mixed-Use

PD Planned Development



Area under petition consideration



#### **Major changes to PD**

- Includes new 0.14-acre parcel to the southeast
- Removes 20,000 sq ft office
- Increases from 168 to 202 multifamily units
- Reduces building height from 8 to 6 stories (and 106' to 85')
- Extends parking structure further to the east
- Removes 56" heritage live oak
- Revises building elevations













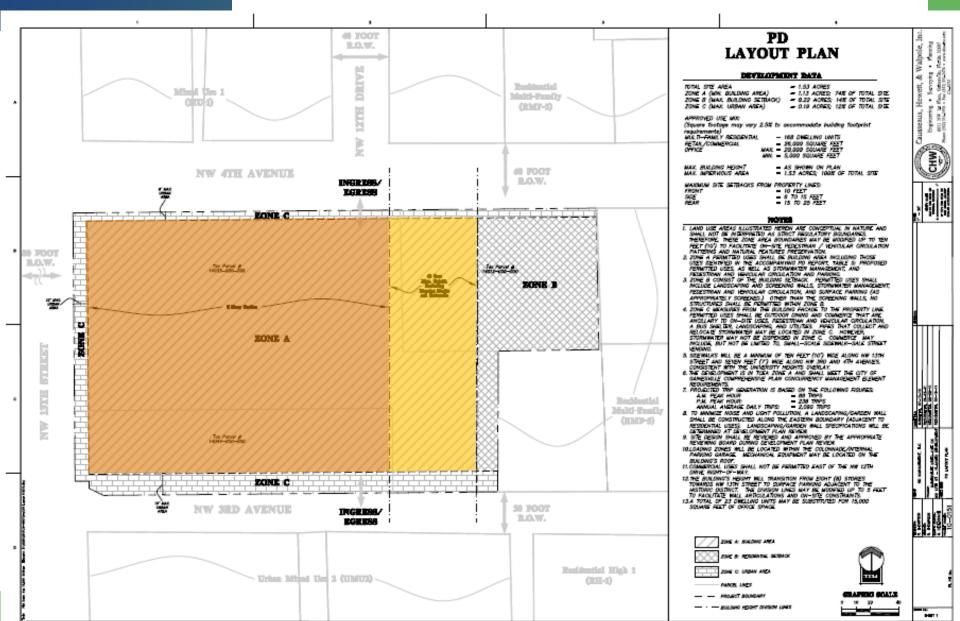






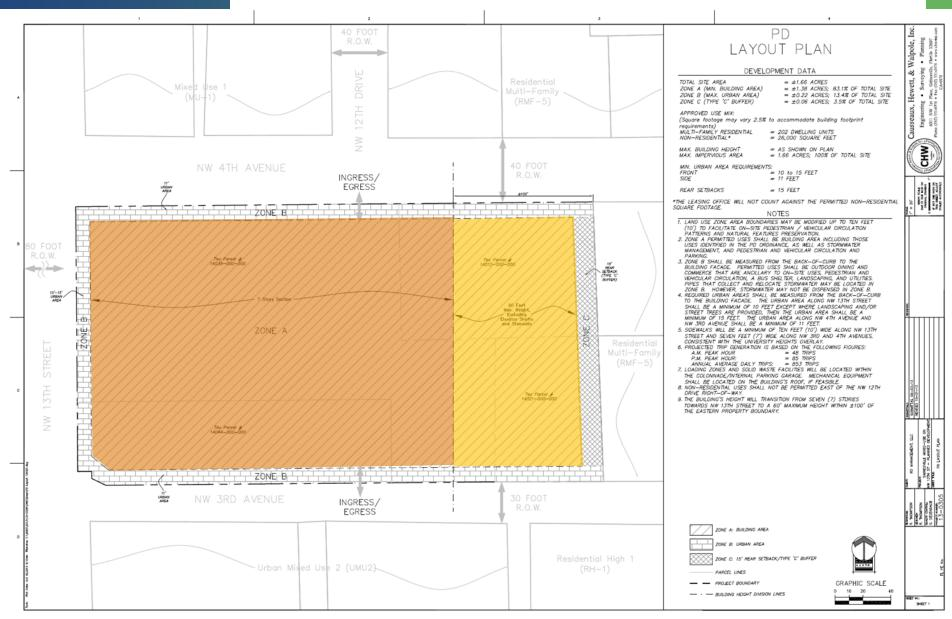


#### GAINE VILLE PD Layout Plan





#### GAINE VILLE PD Layout Plan





## GAINE VILLE Building Elevations Building Elevations



View From NW 13th St.



## GAINE VILLE Building Elevations Building Elevations



View From NW 4th Ave



## GAINE VILLE Building Elevations Building Elevations



**View From East** 

#### Staff Recommendation: 130515H

# **Approval** of *NW 13<sup>th</sup> Street Mixed Use PD (PB-13-85)* with recommended conditions from staff and the City Plan Board