Legislative # 150944A

ORDINANCE NO. 150944

An ordinance amending the Zoning Map Atlas of the City of Gainesville, Florida, by rezoning approximately 13.33 acres of property that is generally located at 2801 SW Williston Road near the southeastern corner of Williston Road and SW 29th Drive, as more specifically described in this ordinance, from Alachua County Residential and Professional District (RP) to City of Gainesville Multiple-Family Medium-Density Residential District (RMF-7); providing directions to the City Manager; providing a severability clause; providing a repealing clause; and providing an effective date.

WHEREAS, notice was given as required by law that the Zoning Map Atlas of the City of Gainesville. Florida, be amended by rezoning the subject property; and

WHEREAS, the City Plan Board, which acts as the local planning agency pursuant to Section 163.3174, Florida Statutes, held a public hearing on April 28, 2016, and voted to recommend that the City Commission approve this rezoning; and

WHEREAS, an advertisement no less than two columns wide by ten (10) inches long was placed in a newspaper of general circulation and provided the public with at least seven (7) days' advance notice of this ordinance's first public hearing to be held by the City Commission in the City Hall Auditorium, located on the first floor of City Hall in the City of Gainesville; and

WHEREAS, a second advertisement no less than two columns wide by ten (10) inches long was placed in the aforesaid newspaper and provided the public with at least five (5) days' advance notice of this ordinance's second public hearing to be held by the City Commission; and

WHEREAS, the public hearings were held pursuant to the notice described above at which hearings the parties in interest and all others had an opportunity to be and were, in fact, heard; and

WHEREAS, the City Commission finds that the rezoning of the subject property will be consistent with the City of Gainesville Comprehensive Plan when City of Gainesville Ordinance No. 150943 becomes effective as provided therein.

1	NOW, THEREFORE, BE IT ORDAINED BY THE CITY COMMISSION OF THE
2	CITY OF GAINESVILLE, FLORIDA:
3	Section 1. The Zoning Map Atlas of the City of Gainesville is amended by rezoning the
4	following property from Alachua County Residential and Professional District (RP) to City of
5	Gainesville Multiple-Family Medium-Density Residential District (RMF-7):
6 7 8 9	See legal description attached as Exhibit A and made a part hereof as if set forth in full. The location of the property is shown on Exhibit B for visual reference. In the event of conflict or inconsistency, Exhibit A shall prevail over Exhibit B .
10 11	Section 2. The City Manager or designee is authorized and directed to make the
12	necessary changes to the Zoning Map Atlas to comply with this ordinance.
13	Section 3. If any word, phrase, clause, paragraph, section or provision of this ordinance
14	or the application hereof to any person or circumstance is held invalid or unconstitutional, such
15	finding shall not affect the other provisions or applications of this ordinance that can be given
16	effect without the invalid or unconstitutional provision or application, and to this end the
17	provisions of this ordinance are declared severable.
18	Section 4. All ordinances or parts of ordinances in conflict herewith are to the extent of
19	such conflict hereby repealed.
20	Section 5. This ordinance shall become effective immediately upon adoption; however,
21	the rezoning shall not become effective until the amendment to the City of Gainesville
22	Comprehensive Plan adopted by Ordinance No. 150943 becomes effective as provided therein.
23	
24	PASSED AND ADOPTED this day of, 2016.
25	

DRAFT

5/4/16 1 2 LAUREN POE 3 **MAYOR** 4 5 Approved as to form and legality: 6 Attest: 7 8 Ву: _ 9 By:_ NICOLLE M. SHALLEY KURT LANNON 10 CLERK OF THE COMMISSION **CITY ATTORNEY** 11 12 13 14 This ordinance passed on first reading this _____ day of ______, 2016. 15 16 This ordinance passed on second reading this _____ day of ______, 2016. 17

SW WILLISTON ROAD VOLUNTARY ANNEXATION

A TRACT OF LAND BEING A PORTION OF LOTS 2 AND 6 OF SERENOLA PLANTATION, AS RECORDED IN DEED BOOK "L", PAGES 480 AND 481 OF THE PUBLIC RECORDS OF ALACHUA COUNTY, FLORIDA (HEREAFTER ABBREVIATED PRACF); BEING MORE PARTICULARLY DESCRIBED AS FOLLOWS:

FOR A POINT OF REFERENCE BEGIN ON THE EXISTING CITY OF GAINESVILLE LIMIT LINE AS PER CITY ORDINANCE NUMBER 001912 (0-01-57) AT A POINT MARKING THE INTERSECTION OF THE SOUTHERLY RIGHT OF WAY LINE OF STATE ROAD NO. 331 (ALSO KNOWN AS S.W. WILLISTON ROAD) AND THE WEST LINE OF S.W. 29TH DRIVE EXTENSION AS DESCRIBED IN OFFICIAL RECORDS BOOK 2499, PAGE 1000 (HEREAFTER ABBREVIATED ORB, PG), EXHIBIT "B", PRACF; THENCE CONTINUE ALONG SAID CITY LIMIT LINE THE FOLLOWING 3 COURSES: 1.) NORTH 49° 03' 23" EAST ALONG SAID SOUTHERLY RIGHT OF WAY LINE A DISTANCE OF 80.00 FEET TO THE NORTHEASTERLY CORNER OF SAID EXHIBIT "B" ALSO BEING THE NORTHWESTERLY CORNER OF EXHIBIT "C" OR SAID ORB 2499, PG 1000; 2.) NORTH 49° 03' 23" EAST ALONG SAID SOUTHERLY RIGHT OF WAY LINE A DISTANCE OF 419.94 FEET TO THE NORTHEASTERLY CORNER OF SAID EXHIBIT "C", ALSO BEING THE NORTHWESTERLY CORNER OF LANDS DESCRIBED IN ORB 3484, PG 1458. PRACF: 3.) NORTH 49° 03' 23" EAST ALONG SAID SOUTHERLY RIGHT OF WAY LINE A DISTANCE OF 250.26 FEET TO THE NORTHEASTERLY CORNER OF LANDS DESCRIBED IN ORB 3484, PG 1458, PRACF, ALSO BEING THE NORTHWESTERLY CORNER OF PARCEL I OF LANDS DESCRIBED IN ORB 803, PG 289, PRACF AND A POINT OF INTERSECTION ON THE EXISTING CITY OF GAINESVILLE LIMIT LINE AS PER CITY ORDINANCE NUMBER 030250 (0-03-67); THENCE CONTINUE ALONG SAID CITY OF GAINESVILLE LIMIT LINE THE FOLLOWING 5 COURSES: 1.) LEAVING SAID SOUTHERLY RIGHT-OF-WAY LINE AND ALONG THE EASTERLY LINE OF SAID PARCEL (ORB 3484, PG 1458), SOUTH 40° 54' 00" EAST, 871.55 FEET TO A CONCRETE MONUMENT AT THE SOUTHEASTERLY CORNER OF SAID PARCEL (ORB 3484, PG 1458) ALSO BEING THE SOUTHWESTERLY CORNER OF PARCEL I, DESCRIBED IN ORB 803, PG 289, PRACF: 2.) THENCE SOUTH 49° 05' 43" WEST, 250.26 FEET TO A CONCRETE MONUMENT FOUND AT THE SOUTHWESTERLY CORNER OF SAID PARCEL (ORB 3484, PG 1458); 3.) THENCE NORTH 40° 54' 00" WEST ALONG THE WEST BOUNDARY OF SAID PARCEL (ORB 2028, PG 254) A DISTANCE OF 144.98 FEET; 4.) THENCE SOUTH 49° 05' 14" WEST, PARALLEL WITH THE SOUTHERLY RIGHT OF WAY LINE OF SAID STATE ROAD NO. 331, A DISTANCE OF 419.94 FEET TO THE SOUTHEASTERLY CORNER OF AFOREMENTIONED LANDS DESCRIBED IN ORB 2499, PG 1000 EXHIBIT "B" (SW 29TH DRIVE EXTENSION); 5.) THENCE SOUTH 49° 05' 14" WEST, PARALLEL WITH THE SOUTHERLY RIGHT OF WAY LINE OF SAID STATE ROAD NO. 331, A DISTANCE OF 80.00 FEET TO THE SOUTHWESTERLY CORNER OF AFOREMENTIONED LANDS DESCRIBED IN ORB 2499, PG 1000 EXHIBIT "B" (SW 29TH DRIVE EXTENSION); THENCE LEAVING SAID EXISTING CITY OF GAINESVILLE LIMIT LINE PER ORDINANCE NUMBER 030250 (0-03-67) AND ALONG THE WEST LINE OF SAID EXHIBIT "B", NORTH 40° 54' 00" WEST A DISTANCE OF 725.71 FEET TO THE POINT OF BEGINNING, SAID TRACT CONTAINING 13.33 ACRES MORE OR LESS.

EXHIBIT "B" TO ORDINANCE NO. 150944

PAGE 1 OF 2

City of Gainesville Zoning Districts

RMF-7 8-21 units/acre Multiple-Family Residential RMF-8 8-30 units/acre Multiple-Family Residential

OF General Office BUS General Business BI Business Industrial

PS Public Services and Operations

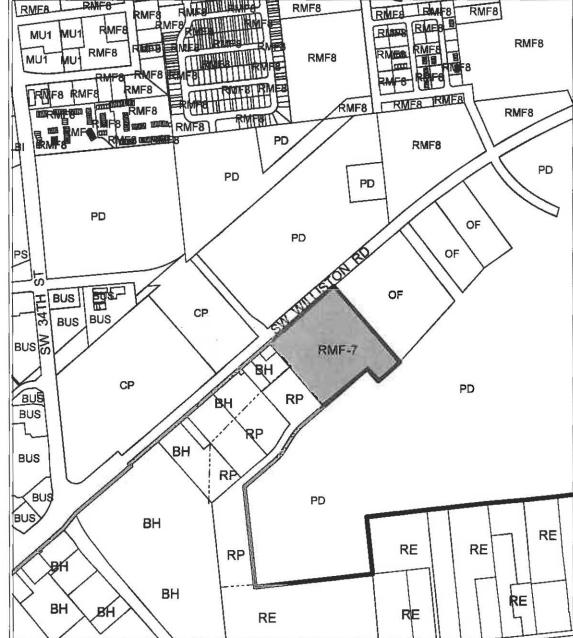
CP Corporate Park
PD Planned Development

Alachua County Zoning Districts

RE Residential Estate: 1 unit per 2 acres or less
RP Residential Professional: up 5.1 units/acre
BH Highway oriented business services

Division line between two zoning districts
City Limits





PROPOSED ZONING



City of Gainesville, applicant

Name

Petition Request

Rezone property from Alachua County Residential

Professional (RP) to City of Gainesville RMF-7: 8-21
units/acre multiple-family district

Petition Number

PB-16-46 ZON

EXHIBIT "B" TO ORDINANCE NO. 150944

PAGE 2 OF 2

City of Gainesville Zoning Districts

RMF-8 8-30 units/acre Multiple-Family Residential

OF General Office BUS General Business BI Business Industrial


PS Public Services and Operations

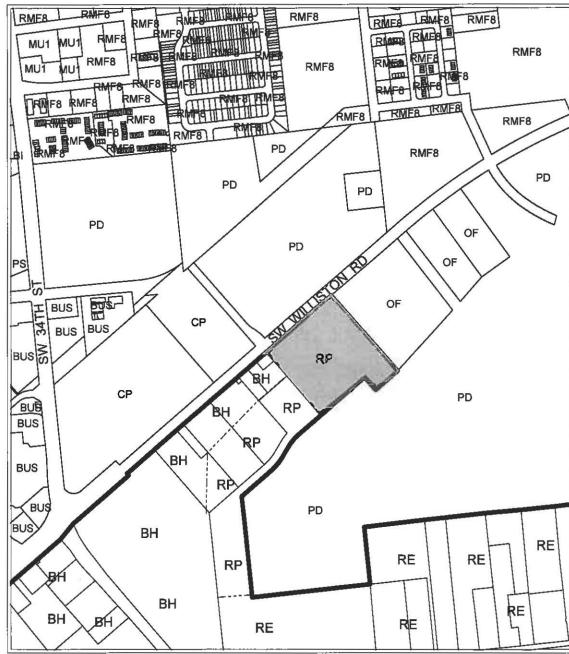
CP Corporate Park
PD Planned Development

Alachua County Zoning Districts

RE Residential Estate: 1 unit per 2 acres or less
RP Residential Professional: up 5.1 units/acre
BH Highway oriented business services

Division line between two zoning districts City Limits





EXISTING ZONING



City of Gainesville, applicant

Name

Petition Request

Rezone property from Alachua County Residential
Professional (RP) to City of Gainesville RMF-7: 8-21
units/acre multiple-family district

PB-16-46 ZON

Petition Number