Legislative # 160399

ORDINANCE NO. 160399

2 3 4

An ordinance amending the Zoning Map Atlas of the City of Gainesville, Florida, by rezoning approximately 157 acres of property that is generally located between the 1300-1800 block of Tower Road (75th Street) and the 1800 block of SW 20th Avenue, as more specifically described in this ordinance from Alachua County Multiple-family, medium-high density district (8-14 units per acre) (R-2A), and Single-family low density district (1-4 units per acre) (R-1A) to City of Gainesville Mixed use medium intensity district (12-30 units per acre) (MU-2); Mixed use low intensity district (8-30 units per acre) (MU-1); Multiple-family medium density residential district (8-21 units per acre) (RMF-5), and Single-family residential district (up to 12 units per acre) (RSF-4); providing directions to the City Manager; providing a severability clause; providing a repealing clause; and providing an effective date.

WHEREAS, notice was given as required by law that the Zoning Map Atlas of the City of Gainesville, Florida, be amended by rezoning the property that is the subject of this ordinance from Alachua County Multiple-family, medium-high density district (R-2A), and Single-family low density district (R-1A) to City of Gainesville MU-2, MU-1, RMF-7, RMF-5, and RSF-4; and WHEREAS, the City Plan Board, which acts as the local planning agency pursuant to Section 163.3174, Florida Statutes, held a public hearing on September 22, 2015, and voted to recommend that the City Commission approve this rezoning; and

WHEREAS, an advertisement no less than two columns wide by ten (10) inches long was placed in a newspaper of general circulation and provided the public with at least seven (7) days' advance notice of this ordinance's first public hearing to be held by the City Commission in the City Hall Auditorium, located on the first floor of City Hall in the City of Gainesville; and WHEREAS, a second advertisement no less than two columns wide by ten (10) inches long was placed in the aforesaid newspaper and provided the public with at least five (5) days'

advance notice of this ordinance's second public hearing to be held by the City Commission; and

-1-

DRAFT	11/14/2016
-------	------------

1	WHEREAS, public hearings were held pursuant to the notice described above at which
2	hearings the parties in interest and all others had an opportunity to be and were, in fact, heard;
3	and
4	WHEREAS, the City Commission finds that the rezoning of the property described
5	herein will be consistent with the City of Gainesville Comprehensive Plan when City of
6	Gainesville Ordinance No. 160398 becomes effective as provided therein.
7	NOW, THEREFORE, BE IT ORDAINED BY THE CITY COMMISSION OF THE
8	CITY OF GAINESVILLE, FLORIDA:
9	Section 1. The Zoning Map Atlas of the City of Gainesville is amended by rezoning the
10	following property from Alachua County Multiple-family, medium-high density district (8-14 units
11	per acre) (R-2A), and Single-family low density district (1-4 units per acre) (R-1A) to City of
12	Gainesville Mixed use medium intensity district (12-30 units per acre) (MU-2); Mixed use low
13	intensity district (8-30 units per acre) (MU-1); Multiple-family medium density residential district
14	(8-21 units per acre) (RMF-7); Residential low density district (up to 12 units per acre) (RMF-5),
15	and Single-family residential district (up to 8 units per acre) (RSF-4):
16 17 18 19	See legal description attached as Exhibit "A" and made a part hereof as if set forth in full. The location of the property is shown on Exhibit "B" for visual reference. In the event of conflict or inconsistency, Exhibit "A" shall prevail over Exhibit "B".
20 21	Section 2. The City Manager or designee is authorized and directed to make the
22	necessary changes to the Zoning Map Atlas to comply with this ordinance.
23	Section 3. If any word, phrase, clause, paragraph, section or provision of this ordinance
24	or the application hereof to any person or circumstance is held invalid or unconstitutional, such
25	finding shall not affect the other provisions or applications of this ordinance that can be given
26	effect without the invalid or unconstitutional provision or application, and to this end the

DRAFT 11/14/2016

1	provisions of this ordinance are declared severable.				
2	Section 4. All ordinances or parts of ordinances in conflict herewith are to the extent of				
3	such conflict hereby repealed.				
4	Section 5. This ordinance shall become effective immediately upon adoption; however				
5	the rezoning shall not become effective until the amendment to the City of Gainesville				
6	Comprehensive Plan adopted by Ordinance No. 160398 becomes effective as provided therein.				
7	PASSED AND ADOPTED this	day of	, 2016.		
8 9 10 11					
12		LAUREN POE			
13 14		MAYOR			
15 16 17	Attest:	Approved as to form and legality:			
18	Ву:	Bv:			
19	KURT LANNON	By: NICOLLE M. SHALLEY			
20 21 22 23	CLERK OF THE COMMISSION				
24 25	This ordinance passed on first reading this	day of	_ 2016.		
26	This ordinance passed on second reading the	is day of	, 2016.		

EXHIBIT "A" TO ORDINANCE NO. 160399 PAGE 1 OF 7



JACKSONVILLE | GAINESVILLE | OCALA 8363 Agyio Businese Loop, Ste. 3, Jacksonville, Pioride 32264 132 NW 76th Drive, Grissentile, Pioride 32807 101 RE 1st Avenue, Ocale, Floride 34470

DATE: July 29, 2016

PROJECT NAME: Henderson property - Tower Road

PROJECT NO: 15-0500

DESCRIPTION FOR: Mixed Use Low/MU-1 Area

A PARCEL OF LAND LYING AND BEING IN LOT & OF SECTION 9, TOWNSHIP 10 SOUTH, RANGE 19 EAST, ALACHUA COUNTY, FLORIDA, AS PER PLAT THEREOF AS RECORDED IN PLAT BOOK A, PAGE 10 OF THE PUBLIC RECORDS OF ALACHUA COUNTY, FLORIDA AND BEING MORE PARTICULARLY DESCRIBED AS FOLLOWS:

COMMENCE AT THE INTERSECTION OF THE EAST RIGHT OF WAY LINE OF SW 75TH STREET (TOWER ROAD) AND THE SOUTH LINE OF SAID LOT 4: THENCE MORTH 88°58'50"EAST. ALONG SAID SOUTH LINE OF LOT 4. A DISTANCE OF 2365.94 FEET TO THE POHT OF DESMINING; THENCE HORTH 01°01'10"WEST, A DISTANCE OF 158.78 FEET; THENCE NORTH 90°09°00°EAST. A DISTANCE OF 75.87 FEET TO THE BEGINNING OF A CURVE CONCAVE NORTHN/ESTERLY, HAVING A RADIUS OF 80.00 FEET, AND BEING SUBTENDED BY A CHORD HAVING A BEARING AND DISTANCE OF MORTH 58°16'04" EAST, 84.15 FEET; THEMCE NORTHEASTERLY ALONG THE ARC OF SAID CURVE THROUGH A CENTRAL ANGLE OF 63°27'52", AN ARC DISTANCE OF 66.61 FEET TO THE POINT OF TANGENCY; THENCE MORTH 26"32"08" EAST, A DISTANCE OF 93.22 FEET TO THE BEGINNING OF A CURVE COMCAVE SOUTHERLY, HAVING A RADIUS OF 25.00 FEET AND BEING SUBTENDED BY A CHORD HAVING A BEARING AND DISTANCE OF MORTH 71°32'08" EAST, 35.36 FEET: THENCE EASTERLY ALONG THE ARC OF SAID CURVE THROUGH A CENTRAL ANGLE OF 80°00'00", AN ARC LENGTH OF 39.27 FEET TO THE POINT OF TANGENCY; THENCE SOUTH 63°27'52" EAST, A DISTANCE OF 357.42 FEET TO THE WESTERLY RIGHT OF WAY LINE OF SW 20TH AVENUE (RIGHT OF WAY WIDTH VARIES): THENCE SOUTH 25'22'50' WEST, ALONG SAID WESTERLY RIGHT OF WAY LINE. A DISTANCE OF 116.53 FEET TO THE AFOREMENTIONED SOUTH LINE OF LOT 4 AND THE MORTHEAST CORNER OF TOWER OAKS RIDGE, ACCORDING TO THE PLAT THEREOF RECORDED IN PLAT BOOK L. PAGE 18 OF SAID PUBLIC RECORDS: THEMCE SOUTH 88'58'50" WEST, ALONG THE SOUTH LINE OF LOT 4 AND THE NORTH LINE OF SAID TOWER OAKS RIDGE, A DISTANCE OF 477.63 FEET TO THE POINT OF REGINNING.

THE ABOVE DESCRIBED PARCEL CONTAINS 2.226 ACRES MORE OR LESS.

EXHIBIT "A" TO ORDINANCE NO. 160399 PAGE 2 OF 7



JACKSONVILLE | GAINESVILLE | OCALA 6253 Arryka Sustmana Loop, 616, 3, Jacksonviko, Florido 38244 132 NW 70th Drive, Cohrandia, Florido 32207 101 NE 1st Awares, Ocala, Florido 21470

DESCRIPTION

DATE: July 29, 2016

PROJECT NAME: Henderson property - Tower Road

PROJECT NO: 15-0500

DESCRIPTION FOR: Mixed Use Medium/MU-2 Area

A PARCEL OF LAND LYING AND BEING IN LOTS 3 & 4 IN SECTION 9, TOWNSHIP 10 SOUTH, RANGE 19 EAST, ALACHUA COUNTY, FLORIDA, AS PER PLAT THEREOF AS RECORDED IN PLAT BOOK A, PAGE 10 OF THE PUBLIC RECORDS OF ALACHUA COUNTY, FLORIDA AND BEING MORE PARTICULARLY DESCRIBED AS FOLLOWS:

COMMENCE AT THE INTERSECTION OF THE EAST RIGHT OF WAY LINE OF SW 75TH STREET (TOWER ROAD) AND THE MORTH LINE OF SAID LOT 3 FOR THE POWY OF BEGINNING; THENCE WORTH 88°56'39"EAST, ALONG SAID NORTH LINE OF LOT 3, A DISTANCE OF 265.00 FEET; THENCE SOUTH 0°51'18"EAST, A DISTANCE OF 407.80 FEET TO THE CENTERLINE OF A 100 FOOT WIDE POWER LINE EASEMENT AS DESCRIBED AND RECORDED IN OFFICIAL RECORDS BOOK 103, PAGE 48 OF THE PUBLIC RECORDS OF ALACHUA COUNTY, FLORIDA; THENCE NORTH 89°22'57"EAST, ALONG SAID CENTERLINE, A DISTANCE OF 535.00 FEET; THENCE SOUTH 0°51'18"EAST, A DISTANCE OF 609.89 FEET; THENCE SOUTH 89°08'42"WEST, A DISTANCE OF 250.00 FEET; THENCE SOUTH 0°51'18"EAST, A DISTANCE OF 497.61 FEET TO THE SOUTH LINE OF AFOREMENTIONED LOT 4 IN SECTION 9; THENCE SOUTH 88°58'50"WEST, ALONG SAID SOUTH LINE OF LOT 4, A DISTANCE OF 550.00 FEET TO THE AFOREMENTIONED EAST RIGHT OF WAY LINE OF SW 75° STREET; THENCE NORTH 0°51'18"WEST, ALONG SAID EAST RIGHT OF WAY LINE, A DISTANCE OF 1518.17 FEET TO THE POINT OF BEGINNING.

THE ABOVE DESCRIPED PARCEL CONTAINS 19,999 ACRES MORE OR LESS.

EXHIBIT "A" TO ORDINANCE NO. 160399 PAGE 3 OF 7



JACKSONVILLE | GAINESVILLE | OCALA 8593 Argylo Business Loop, Sta. 3, Jacksonvilla, Plorida 32214 132 NW 70th Orive, Gatesaville, Plorida 32607 101 NE 1st Avenus, Ocale, Plorida 34470

WWW.20M-WELQUIN

DATE: 29 July 2016

PROJECT NAME: Handerson property - Towar Road

PROJECT NO: 15-0500

DERCRIPTION FOR: Residential Low/RMF-8 Area

A PARCEL OF LAND LYING AND BEING IN LOTS 2, 3 & 4 IN SECTION 9, TOWNSHIP 10 SOUTH, RANGE 19 EAST, ALACHUA COUNTY, FLORIDA, AS PER PLAT THEREOF AS RECORDED IN PLAT BOOK A, PAGE 10 OF THE PUBLIC RECORDS OF ALACHUA COUNTY, FLORIDA AND BEING MORE PARTICULARLY DESCRIBED AS FOLLOWS:

COMPLENCE AT THE INTERSECTION OF THE EAST RIGHT OF WAY LINE OF SW 75TH STREET (TOWER ROAD) AND THE NORTH LINE OF SAID LOT 3: THENCE NORTH 00°68'38"EAST. ALONG SAID MORTH LINE OF LOT 3, A DISTANCE OF 1888.61 FEET TO THE SOUTHEAST CORNER OF LANDS AS DESCRISED AND RECORDED IN OFFICIAL RECORDS BOOK 831. PAGE 492 OF THE PUBLIC RECORDS OF ALACHUA COUNTY, FLORIDA: THENCE MORTH 0°48'54"MEST, ALONG THE EAST LIME OF SAID LANDS, A DISTANCE OF 323.58 FEET TO THE SOUTHWEST CORMER OF LANDS AS DESCREED AND RECORDED IN OFFICIAL RECORDS BOOK 4225, PAGE 488 OF THE PUBLIC RECORDS OF ALACHUA COUNTY, FLORIDA: THENCE NORTH 86°01'18"EAST, ALONG THE SOUTH LINE OF SAID LANDS, A DISTANCE OF 483.90 FEET TO THE SOUTHEAST CORNER OF SAID LANDS AND THE FOINT OF BESIDERS: THEMCE SOUTH 0'49'08"EAST, A DISTANCE OF 409.08 FEET: THENCE SOUTH 80'30'21"WEST. A DISTANCE OF 24.94 FEET: THENCE SOUTH 0°09'20"EAST, A DISTANCE OF 196.50 FEET: THENCE SOUTH 89°30'21"WEST, A DISTANCE OF 80.00 FEET; THENCE SOUTH 0°00'00"WEST, A DISTANCE OF 50.13 FEET TO THE CENTERLINE OF A 100 FOOT WIDE POWER LINE EASSMENT AS DESCRIBED AND RECORDED IN OFFICIAL RECORDS BOOK 108, PAGE 48 OF THE PUBLIC RECORDS OF ALACHMA COUNTY, FLORIDA: THEMOS SOUTH RE'22'57"WEST. ALONG SAID CENTERLINE. A DISTANCE OF 1293.85 FEET: THENCE SOUTH 0°51′18″EAST. A DISTANCE OF 608.89 FEET; THENCE SOUTH 89"08"42"WEST, A DISTANCE OF 250.00 FEET: THEMCE SOUTH 0°51'18"EAST. A DISTANCE OF 497.61 FEET TO THE SOUTH LINE OF AFOREMENTIONED LOT 4 IN SECTION 9; THENCE MORTH 88*58'50"EAST, ALONG SAID SOUTH LINE OF LOT 4. A DISTANCE OF 1815.94 FEET: THENCE NORTH 01*01*10*WEST. A DISTANCE OF 153.76 FEET; THENCE WORTH 90'00'00"EAST, A DISTANCE OF 75.87 FEET TO THE BEGINNING OF A CURVE CONCAVE NORTHWESTERLY, HAVING A RADIUS OF 60.00 FEET. AND BEING SUSTENDED BY A CHORD HAVING A BEARING AND DISTANCE OF NORTH 58°18'04" EAST, 84.15 FEET; THENCE NORTHEASTERLY ALONG THE ARC OF SAID CURVE THROUGH A CENTRAL ARIGLE OF 63"27"52", AN ARC DISTANCE OF 88.61 FEET TO THE POINT OF TANGENCY; THENCE MORTH 26*32'08" EAST, A DISTANCE OF 66.22 FEET TO THE BEGINNING OF A CURVE COMCAVE SOUTHERLY, HAVING A RADIUS OF 25.00 FEET AND BEING SUBTENDED BY A CHORD HAVING A BEARING AND DISTANCE OF NORTH 71°32'08" EAST, 35.36 FEET; THENCE EASTERLY ALONG THE ARC OF SAID CURVE THROUGH A CENTRAL ANGLE OF 90°00'00". AN ARC LENGTH OF 39.27 FEET TO THE POINT OF TANGENCY: THENCE SOUTH 83"27"52" EAST, A DISTANCE OF 357.42 FEET TO THE WESTERLY RIGHT OF WAY LINE OF SW 20TH AVENUE (RIGHT OF WAY WIDTH VARIES); THENCE NORTH 25°22'50" EAST, ALONG SAID WESTERLY RIGHT OF WAY LINE, A DISTANCE OF 14.56 FEET TO THE BEGINNING OF A CURVE CONCAVE SOUTHEASTERLY, HAVING A RADIUS OF 1959.86 FEET, AND BEING SUBTENDED BY A CHORD HAVING A BEARING AND

planning.design.surveying.enginsering.construction.

EXHIBIT "A' TO ORDINANCE NO. 160399 PAGE 4 OF 7

DISTANCE OF NORTH 34°44′55" EAST, 636.83 FEET; THENCE NORTHEASTERLY ALONG THE ARC OF SAID CURVE, AND SAID WESTERLY RIGHT OF WAY LINE, THROUGH A CENTRAL ANGLE OF 18°42′01", AN ARC DISTANCE OF 639.66 FEET TO AN INTERSECTION WITH THE WEST LINE OF THE EAST 1980 FEET OF AFOREMENTIONED SECTION 9, TOWNSHIP 10 SOUTH, RANGE 19 EAST, ALACHUA COUNTY, FLORIDA; THENCE NORTH 00°30′02" WEST, ALONG SAID WEST LINE OF THE EAST 1980 FEET, A DISTANCE OF 1646.10 FEET TO THE NORTH LINE OF AFOREMENTIONED LOT 2 IN SAID SECTION 9; THENCE SOUTH 88°55′49" WEST, ALONG SAID NORTH LINE, A DISTANCE OF 1535.15 FEET TO AN INTERSECTION WITH THE BOUNDARY OF LAND DESCRIBED IN OFFICIAL RECORDS BOOK 4225, PAGE 486 OF SAID PUBLIC RECORDS; THENCE THE FOLLOWING THREE (3) COURSES ALONG THE BOUNDARY OF SAID LANDS; (1) THENCE SOUTH 00°51′50" EAST, A DISTANCE OF 105.96 FEET; (2) THENCE NORTH 89°02′47" EAST, A DISTANCE OF435.62 FEET; (3) THENCE SOUTH 00°49′08" EAST, A DISTANCE OF 329.92 FEET TO THE POINT OF BEGINNING.

THE ABOVE DESCRIBED PARCEL CONTAINS 90.575 ACRES MORE OR LESS.

EXHIBIT "A" TO ORDINANCE NO. 160399 PAGE 5 OF 7



JACKSONVILLE | GAIMESVILLE | OCALA 0003 Argylo Eurinema Loop, 85a. S. Jacksonsilla, Plorido 30204 152 NW 76th Drive, Octobrolle, Rotto 2020/ 101 HE 1st Averse, Ocala, Florida 34479

DESCRIPTION

DATE: July 29, 2016

PROJECT MALE: Henderson property - Youer Road

PROJECT NO: 15-0500

DESCRIPTION FOR: Residential Medium/RMF-7 Area

A PARCEL OF LAND LYING AND BEING IN LOT 3 IN SECTION 9, TOWNSHIP 10 SOUTH, RANGE 19 EAST, ALACHUA COUNTY, FLORIDA, AS PER PLAT THEREOF AS RECORDED IN PLAT BOOK A, PAGE 10 OF THE PUBLIC RECORDS OF ALACHUA COUNTY, FLORIDA AND BEING MORE PARTICULARLY DESCRIBED AS FOLLOWS:

COMMENCE AT THE INTERSECTION OF THE EAST RIGHT OF WAY LINE OF SW 75TH STREET (TOWER ROAD) AND THE MORTH LINE OF SAID LOT 3: THEMCE MORTH 68°56'39"EAST. ALONG SAID NORTH LINE OF LOT 3, A DISTANCE OF 285.00 FEET TO THE POINT OF 類整理論論解例: THENCE CONTINUE ALONG SAID MORTH LINE OF LOT 3. NORTH 89°58'39"EAST. A DISTANCE OF 1423.61 FEET TO THE SOUTHEAST CORNER OF LAMOS AS DESCRIBED AND RECORDED IN OFFICIAL RECORDS BOOK 931, PAGE 462 OF THE PUBLIC RECORDS OF ALACHUA COUNTY, FLORIDA: THENCE NORTH 6"48"54"WEST, ALONG THE EAST LINE OF SAID LANDS, A DISTANCE OF 323,58 FEET TO THE SOUTHWEST CORNER OF LANDS AS DESCRIBED AND RECORDED IN OFFICIAL RECORDS BOOK 4225, PAGE 486 OF THE PUBLIC RECORDS OF ALACHUA COUNTY, FLORIDA: THENCE HORTH \$9°01'18"EAST, ALONG THE SOUTH LINE OF SAID LAMDS, A DISTANCE OF 493,90 FEET TO THE SOUTHEAST CORNER OF SAID LANDS; THENCE SOUTH 0°49'69"EAST, A DISTANCE OF 499,93 FEET; THENCE SOUTH 89°30'21"WEST. A DISTANCE OF 24.94 FEET; THENCE SOUTH 0°00'20"EAST. A DISTANCE OF 195.50 FEET; THENCE SOUTH 89"30"21"WEST, A DISTANCE OF 60.00 FEET; THENCE SOUTH 0°00'00"WEST. A DISTANCE OF 50.13 FEET TO THE CENTERLINE OF A 100 FOOT WIDE POWER LINE EASEMENT AS DESCRIBED AND RECORDED IN OFFICIAL RECORDS BOOK 108, PAGE 46 OF THE PUBLIC RECORDS OF ALACHUA COUNTY, FLORIDA: THENCE SOUTH 89°22'57"WEST, ALONG SAID CENTERLINE. A DISTANCE OF 1828.65 FZET: THENCE NORTH 0°51'18'WEST, A DISTANCE OF 407.80 FEET TO THE POINT OF BECKERING.

THE ABOVE DESCRIBED PARCEL CONTAINS 21.719 ACRES MORE OR LESS.

EXHIBIT "A" TO ORDINANCE NO. 160399 PAGE 6 OF 7



JACKSONVILLE | GAINESVILLE | OCALA 6863 (Appylo Burines) Loop, Eint 8, Journal of Mills, Fiorice 18204 182 NW 76th Drive, Contra wife, Fiorice 18207 101 NE 1st America, Oppila, Fiorice 186670

DATE: July 29, 2016

PROJECT NAME: Handerson property - SW 20th Ave

PROJECT NO: 15-0500

DESCRIPTION FOR: Single Family/RSF-4 Area

A PARCEL OF LAND LYING AND BEING IN SECTIONS 9 & 10, TOWNSHIP 10 SOUTH, RANGE 19 EAST, ALACHUA COUNTY, FLORIDA, AND BEING MORE PARTICULARLY DESCRIBED AS FOLLOWS:

BEGIN AT THE NORTHEAST CORNER OF PORTOFINO CLUSTER SUBDIVISION PHASE 1. ACCORDING TO THE PLAT THEREOF RECORDED IN PLAT BOOK 25, PAGE 58 OF THE PUBLIC RECORDS OF ALACHUA COUNTY, FLORIDA, SAID CORNER LYING ON THE SOUTHERLY RIGHT OF WAY LINE OF SW 20TH AVENUE (RAW WIDTH VARIES) AND BEING ON A CURVE CONCAVE SOUTHEASTERLY, HAVING A RADIUS OF 1859,86 FEET AND BEING SUBTENDED BY A CHORD HAVING A BEARING AND DISTANCE OF NORTH 69°02'08" EAST, 301.31 FEET: THENCE NORTHEASTERLY ALONG THE ARC OF SAID CURVE THROUGH A CENTRAL ANGLE OF 18*36'21", AN ARC DISTANCE OF 603.98 FEET TO AN INTERSECTION WITH THE NORTHWEST CORNER OF AN ADDITIONAL RIGHT OF WAY TAKING AS DESCRIBED IN OFFICIAL RECORDS BOOK 4358, PAGE 1783 OF SAID PUBLIC RECORDS: THENCE THE FOLLOWING FIFTEEN (15) COURSES ALONG SAID ADDITIONAL RIGHT OF WAY TAKING: (1) SOUTH 11°39'44" EAST, 3.00 FEET TO THE BEGINNING OF A CURVE CONCAVE SOUTHEASTERLY, HAVING A RADIUS OF 1858.86 FEET AND BEING SUBTENDED BY A CHORD HAVING A BEARING AND DISTANCE OF NORTH 83°57'50" EAST, 384,07 FEET: (2) THENCE NORTHEASTERLY ALONG THE ARC OF SAID CURVE THROUGH A CENTRAL ANGLE OF11°15'07", AN ARC DISTANCE OF 364.63 FEET TO THE END OF SAID CURVE; (3) THENCE NORTH 89°34'53" EAST, A DISTANCE OF 54.93 FEET; (4) THENCE SOUTH 00°25'07" EAST, A DISTANCE OF 7.00 FEET: (5) THENCE NORTH 89°34'53" EAST, A DISTANCE OF 80.00 FEET: (6) THENCE SOUTH 00°25'07" EAST, A DISTANCE OF 4.00 FEET; (7) THENCE NORTH 89°34'53" EAST, A DISTANCE OF 180.00 FEET; (8) THENCE SOUTH 00°25'07" EAST, A DISTANCE OF 7.00 FEET; (9) THENCE NORTH 89°34'53" EAST, A DISTANCE OF 101.42 FEET; (10) THENCE NORTH 76"05'08" EAST, A DISTANCE OF 59.99 FEET; (11) THENCE MORTH 89"34'53" EAST, A DISTANCE OF 320.25 FEET; (12) THENCE SOUTH 00°25'07" EAST, A DISTANCE OF 12.00 FEET: (13) THENCE NORTH 89°34'53" EAST, A DISTANCE OF 50.00 FEET; (14) THENCE NORTH 00°25'07" WEST, A DISTANCE OF 12.86 FEET; (15) THENCE NORTH 84°24'41" EAST, A DISTANCE OF 68.14 FEET TO THE NORTHEAST CORNER OF SAID R/W TAKING AND THE SOUTHERLY RIGHT OF WAY LINE OF SW 20TH AVERUE; THENCE NORTH 89°34'53" EAST, ALONG SAID SOUTHERLY RIGHT OF WAY LINE. A DISTANCE OF 101.93 FEET: THEMCE SOUTH 00°25'07" EAST, ALONG SAID SOUTHERLY RIGHT OF WAY LINE, A DISTANCE OF 25.00 FEET; THENCE NORTH 89°34'53" EAST, ALONG SAID SOUTHERLY RIGHT OF WAY LINE, A DISTANCE OF 569.40 FEET TO A POINT ON THE WESTERLY RIGHT OF WAY LINE OF INTERSTATE NO. 75 (300' WIDE RIGHT OF WAY), SAID POINT LYING ON A CURVE CONCAVE SOUTHWESTERLY, HAVING A RADIUS OF 22768.32 FEET, AND SEING SUBTENDED BY A CHORD BEARING AND DISTANCE OF SOUTH 35°59'35" EAST, 139.95 FEET; THENCE SOUTHEASTERLY ALONG SAID CURVE AND SAID WESTERLY RIGHT OF WAY LINE, THROUGH A CENTRAL ANGLE OF 00°21'08". AN ARC DISTANCE OF 139.95 FEET TO THE END OF SAID CURVE AND TO AN INTERSECTION WITH THE MORTHERLY LINE OF LANDS DESCRIBED IN

planning.dealgr.surveying.angineering.construction.

EXHIBIT "A" TO ORDINANCE NO. 160399 PAGE 7 OF 7

OFFICIAL RECORDS BOOK 1997, PAGE 2460 OF SAID PUBLIC RECORDS; THENCE THE FOLLOWING SEVEN (7) COURSES ALONG SAID NORTHERLY BOUNDARY LINE; (1) THENCE SOUTH 89°34′37″ WEST, A DISTANCE OF 349.69 FEET; (2) THENCE SOUTH 00°25′23″ EAST, A DISTANCE OF 220.00 FEET; (3) THENCE SOUTH 59°34′37″ WEST, A DISTANCE OF 480.00 FEET; (4) THENCE SOUTH 89°34′37″ WEST, A DISTANCE OF 809.87 FEET; (5) THENCE NORTH 60°24′48″ WEST, A DISTANCE OF 431.27 FEET; (6) THENCE NORTH 00°24′48″ WEST, A DISTANCE OF 230.00 FEET TO THE BEGINNING OF A CURVE CONCAVE SOUTHEASTERLY, HAVING A RADIUS OF 1729.86 FEET AND BEING SUBTENDED BY A CHORD HAVING A BEARING AND DISTANCE OF SOUTH 69°57′03″ WEST, \$13.83 FEET; THENCE SOUTHWESTERLY ALONG THE ARC OF SAID CURVE THROUGH A CENTRAL ANGLE OF 20°26′21″, AN ARC DISTANCE OF 617.09 FEET TO THE NORTHEASTERLY LINE OF AFOREMENTIONED PORTOFINO CLUSTER SUBDIVISION PHASE 1; THENCE NORTH 30°15′33″ WEST, ALONG SAID NORTHERLY LINE, A DISTANCE OF 130.00 FEET TO THE POINT OF BEGINNING.

THE ABOVE DESCRIBED PARCEL CONTAINS 22.196 ACRES MORE OR LESS.

City of Gainesville Zoning District Categories

RSF-1 3.5 units/acre Single-Family residential RSF-4 8 units/acre Single-Family residentail

RMF-5 12 units/acre Single-Family/Multiple Family residential

RMF-7 8-21 units/ace Multiple Family residential
MU-1 8-30 units/acre Mixed-Use low intensity
MU-2 12-30 units/acre Mixed-Use medium intensity

PD Planned Development

CON Conservation

PS Public Services and Operations

Alachua County Zoning District Categories

A Agriculture C-1 Conservation

RE-1 Single-Family, Low Density (1 unit per 2 acres to 2 units/acre)

R-1A Single-Family, Low Density (1-4 units/acre)

R-2A Multiple-Family, Medium-High Density (8-14 units/acre)

R-3 Multiple-Family High Density (14-24 units/acre)

PD Planned Development
BP Business and Professional

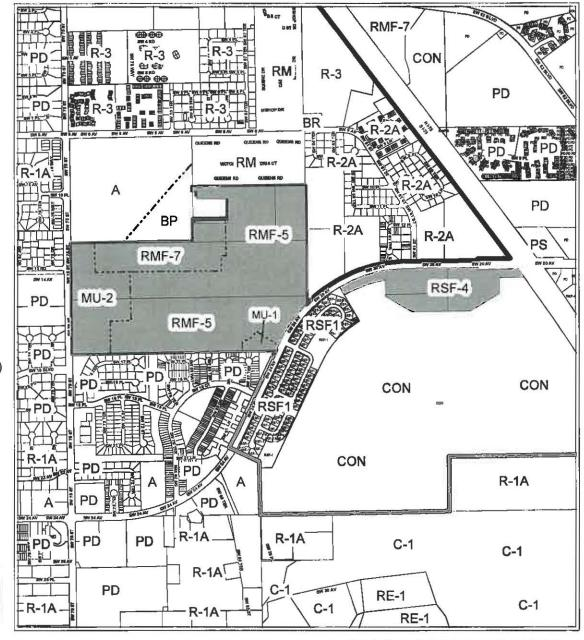
BR Business, Retail

RM Manufactured-Mobile Home Park


under petition consideration

Division line between two zoning districts

City Limits



PROPOSED ZONING



City of Gainesville Zoning District Categories

3.5 units/acre Single-Family Residential RSF-1

RMF-7 8-21 units/acre Multiple-Family Medium Density Residential

Planned Development PD

CON Conservation

Public Services and Operations PS

Alachua County Zoning District Categories

Agriculture C-1 Conservation

Single-Family, Low Density (1 unit per 2 acres to 2 units per acre) RE-1

Single-Family, Low Density (1-4 units/acre) R-1A

R-2A Multiple-Family, Medium-High Density (8-14 units/acre)

Multiple-Family High Density (14-24 units/acre) R-3

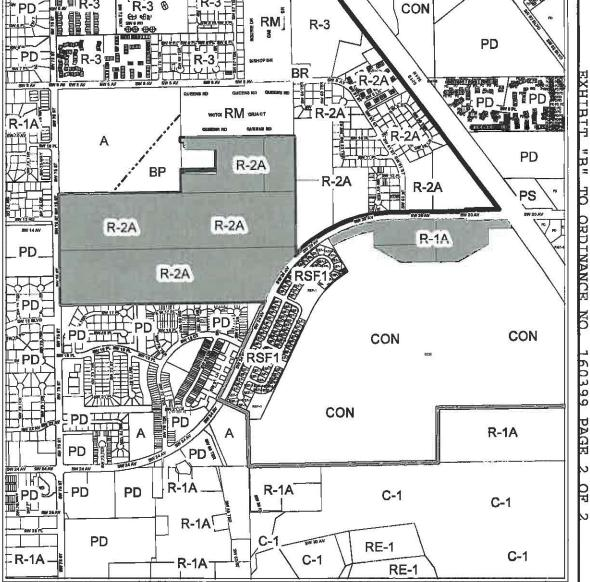
PD Planned Development BP **Business and Professional**

BR Business, Retail

RM Manufactured-Mobile Home Park

> under petition consideration

Division line between two zoning districts C-1 R-1A-C-1 R-1A RE-1 City Limits **EXISTING ZONING** Name **Petition Request Petition Number** Rezone property from Alachua County Multiple-Family, medium-high density district (R-2A) and Single-family, low-density district (R-1A) City of Gainesville PB-16-108 ZON to City of Gainesville MU-2, MU-1, RMF-5, RMF-7 and RSF-4 No Scale



RMF-7