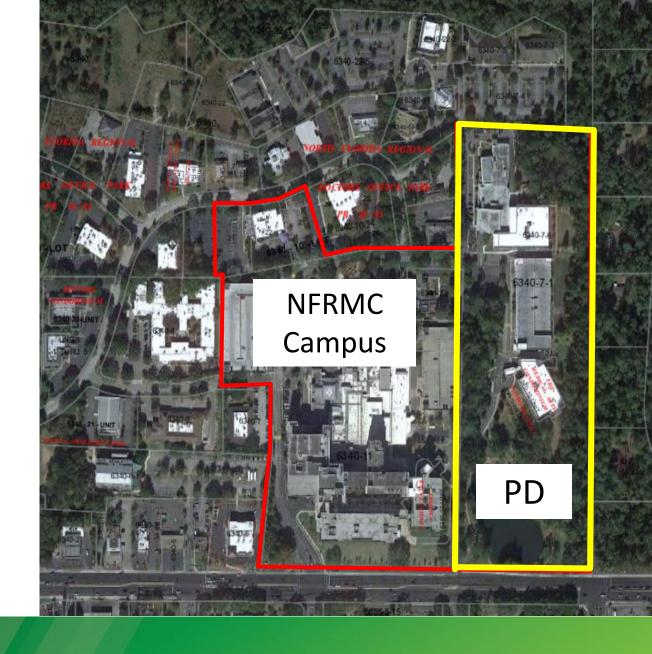


NFRMC PD Amendment Petition PB-18-45 PDA & Ordinance 180016

July 19, 2018



PD Location
Relative to
North Florida
Regional
Medical
Center
Campus





NFRMC Planned Development (PD)

- Originally adopted as an Alachua County PUD 7/28/92
- Annexed into the City 9/2/92
- City retained Alachua County PUD conditions
 & provisions when rezoned 4/8/96
- Amendments to the PD
 - **1**0/9/95; 7/22/02; 6/14/04
- Existing City PD Layout Plan adopted 6/14/04



NFRMC PD Amendment

- The 2004 amendment to the PD did not update the PD text to City Code & terminology
- Proposed amendment is to update:
 - PD Layout Plan to show a proposed new parking garage & reflect existing conditions
 - PD text to bring it in conformance with City Code



Proposed amendments to PD

- Revised PD Layout Plan
 - Indicates proposed location of new parking garage
 - Show location of identified Surface
 Water feature & Buffer area
 - Update existing conditions at the site

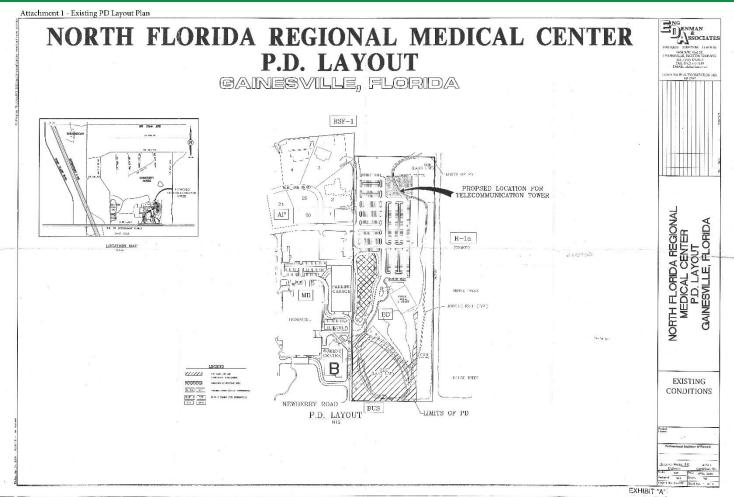


Proposed amendments to PD

- Revised PD text and conditions
 - Revise all text to reflect City of Gainesville Code & terminology
 - Remove references to Alachua County
 - Allow additional 10,000 square feet of GFA & up to 7 stories in height in PD
 - Clarify that square footage associated with parking garages and cell tower accessory buildings does not count against total allowed square footage



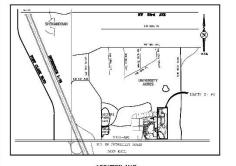
Existing NFRMC PD Layout Plan



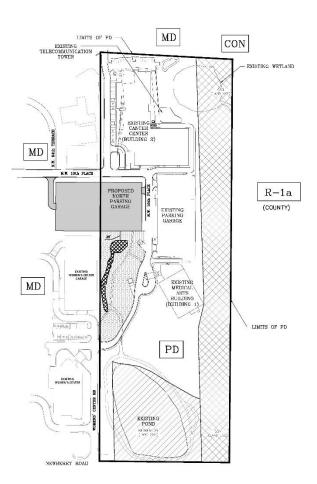


NORTH FLORIDA REGIONAL MEDICAL CENTER P.D. LAYOUT PLAN

CITY OF GAINESVILLE, FLORIDA



LOCATION MAP



PD DEVELOPMENT DATA AXIMUM GROSS FLOOR AREA = 170,000 SF		
1	59,995 S.F.	MEDICAL ARTS BUILDING (M.A.B.)
8	96,500 S.F.	CANCER CENTER
TOTAL:	156,495 S.F.	

NOTES

SQUARE FOOTAGES ASSOCIATED WITH STRUCTURED PARKING OR ACCESSORY STRUCTURES FOR THE TELECOMMUNICATIONS TOWER SHALL NOT COUNT AGAINST THE MAXIMUM ALLOWABLE BUILDING SQUARE FOOTAGE.

THIS P.D. IS LOCATED IN ZONE B OF THE CITY'S TMPA.

THE PROPOSED LOCATION OF THE NORTH PARKING GARAGE AND SURFACE WATER BUFFER AREA, AS SHOWN ON THE P.D. LAYOUT PLAN, IS APPROXIMATE. THE EXACT LOCATION SHALL BE DETERMINED AT THE DEVELOPMENT PLAN STAGE.

7		



	P.D. A	NAIS TOOM
ns/gred:	cs	Sheet No.:
CAT:	D.	01.00
recket	CS	J C1.00
110: 07/	16/2018	

LEGEND OFF EARD USE NAP DESCRIPTION REGISATION OFFICIAND USE MAP DESIGNATION CON ××××× SUPPLIES MATER MITTH MY SUMFACE WATER BUFFER AMEN (" JE AC) PD MB EXISTING ZONNE (CITY)

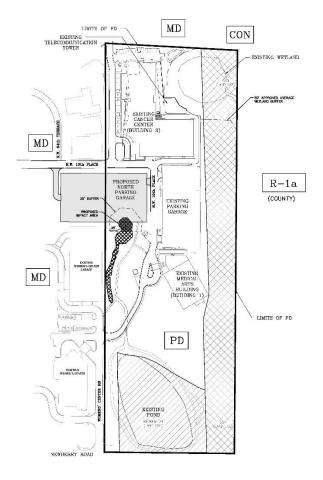


Environmental Assessment

- Boundaries of regulated surface water prepared by environmental consultant and verified by City staff
- Existing wetland in NE area of PD previously delineated and approved as shown on the proposed PD Layout Plan



CITY OF GAINESVILLE, FLORIDA



GRAPHIC SCALE

Professional Engineer of Record

Sergio J. Reyes, P.E. CITY SUBMITTAL

NORTH FLORIDA REGIONAL MEDICAL CENTER

NOTES THE PROPOSED LOCATION OF THE NORTH PARKING GARAGE, AS SHOWN ON THE P.D. LAYOUT PLAN, IS APPROXIMATE. THE EXACT LOCATION SHALL BE DETERMINED AT THE DEVELOPMENT PLAN STAGE.

THE EXISTING SURFACE WATER AREA TO BE IMPACTED BY THE PROPOSED PARKING GARAGE CONSTRUCTION IS APPROXIMATELY 2,185 SF (0.05 AC).
 THE 35' BUFFER AREA SURROUNDING THE SURFACE WATER IMPACT AREA TO BE AFFECTED BY CONSTRUCTION IS APPROXIMATELY 6,809 SF (0.16 AC).

ENVIRONMENTAL

Cas/grad:	CS	Sheet No.:
Dream:	JO.	01.00
Checked	CS	T C1.20

LEGEND OFFICHED USE NAP DESENTEN RECECTION CEY LAND USE NAP ××××× LISTING JUNIOR (COUNTY)

PD MD

engineers • surveyors • planners

Project Summary

- Revisions to PD Layout Plan
- Revisions to PD Conditions
- Staff Recommendation: Approval
- Plan Board Recommendation: Approval
- Applicant requests approval of Petition PB 18-45-18 PDA & Ordinance 180016

