Legislative # 190982

1 **ORDINANCE NO. 190982** 2 3 An ordinance of the City of Gainesville, Florida, amending the Future Land Use Map of the Comprehensive Plan by changing the land use categories of 4 approximately 86.64 acres of property generally located south of SW Williston 5 Road, west of SW 29th Drive, north of SW 56th Avenue, and east of SW 34th 6 Street, as more specifically described in this ordinance, from Alachua County 7 Commercial, Alachua County Office/Residential, and Alachua County 8 9 Residential to City of Gainesville Commercial (C), City of Gainesville Office (O) and City of Gainesville Single-Family (SF) City of Gainesville Urban Mixed-Use 10 (UMU); providing directions to the City Manager; providing a severability 11 12 clause; providing a repealing clause; and providing an effective date. 13 14 WHEREAS, Section 163.3167, Florida Statutes, requires the City of Gainesville to maintain a 15 Comprehensive Plan to guide the future development and growth of the city; and 16 WHEREAS, the City of Gainesville Comprehensive Plan, as required by Section 163.3177(1), 17 Florida Statutes, must provide the principles, guidelines, standards, and strategies for the 18 orderly and balanced future economic, social, physical, environmental, and fiscal development 19 of the city as reflected by the community's commitments to implement such plan; and 20 WHEREAS, Section 163.3177(6), Florida Statutes, requires the City of Gainesville 21 Comprehensive Plan to include a Future Land Use Element with a Future Land Use Map that 22 designates the future general distribution, location, and extent of the uses of land for 23 residential, commercial, industry, agriculture, recreation, conservation, education, public 24 facilities, and other categories of the public and private uses of land, with the goals of 25 protecting natural and historic resources, providing for the compatibility of adjacent land uses, 26 and discouraging the proliferation of urban sprawl; and 27 WHEREAS, this ordinance, which was noticed as required by law, will amend the Future Land

28 Use Map of the Comprehensive Plan by changing the land use category of the property that is

29 the subject of this ordinance; and

WHEREAS, the City Plan Board, which acts pursuant to the authority granted in Section 4.02 of
the Charter Laws of the City of Gainesville and which acts as the Local Planning Agency
pursuant to Section 163.3174, Florida Statutes, held a public hearing on February 27, 2020, and
voted to recommend that the City Commission approve this Future Land Use Map amendment;
and

6 WHEREAS, an advertisement no less than two columns wide by ten inches long was placed in a
7 newspaper of general circulation and provided the public with at least seven days' advance
8 notice of this ordinance's first public hearing (i.e., transmittal hearing) to be held by the City
9 Commission; and

WHEREAS, after the first public hearing, the City of Gainesville transmitted copies of this proposed amendment to the reviewing agencies and any other local government unit or state agency that requested same; and

WHEREAS, a second advertisement no less than two columns wide by ten inches long was placed in the aforesaid newspaper and provided the public with at least five days' advance notice of this ordinance's second public hearing (i.e., adoption hearing) to be held by the City Commission; and

17 WHEREAS, public hearings were held pursuant to the notice described above at which hearings

18 the parties in interest and all others had an opportunity to be and were, in fact, heard; and

19 WHEREAS, prior to adoption of this ordinance, the City Commission has considered any written

20 comments received concerning this Future Land Use Map amendment.

21 NOW, THEREFORE, BE IT ORDAINED BY THE CITY COMMISSION OF THE CITY OF GAINESVILLE, 22 FLORIDA:

SECTION 1. The Future Land Use Map of the City of Gainesville Comprehensive Plan is
 amended by changing the land use categories of the following property from Alachua County
 Commercial, Alachua County Office/Residential, and Alachua County Residential to City of
 Gainesville Commercial (C), City of Gainesville Office (O) and City of Gainesville Single Family
 (SF) City of Gainesville Urban Mixed-Use (UMU);

See legal description attached as **Exhibit A** and made a part hereof as if set forth 6 in full. The location of the property is shown on **Exhibit B** for visual reference. 7 The individual parcels' land use categories are shown in Exhibit C. In the event 8 9 of conflict or inconsistency, Exhibit A shall prevail over Exhibit B and Exhibit C. 10 11 SECTION 2. Within ten working days of the transmittal (first) hearing, the City Manager or 12 designee is authorized and directed to transmit this Future Land Use Map amendment and appropriate supporting data and analyses to the reviewing agencies and to any other local 13 14 government or governmental agency that has filed a written request for same with the City. 15 Within ten working days of the adoption (second) hearing, the City Manager or designee is 16 authorized and directed to transmit this amendment to the state land planning agency and 17 any other agency or local government that provided comments to the City regarding the 18 amendment. 19 **SECTION 3.** The City Manager or designee is authorized and directed to make the necessary 20 changes to maps and other data in the City of Gainesville Comprehensive Plan in order to

21 comply with this ordinance.

22 **SECTION 4.** If any word, phrase, clause, paragraph, section, or provision of this ordinance or 23 the application hereof to any person or circumstance is held invalid or unconstitutional, such

24 finding will not affect the other provisions or applications of this ordinance that can be given

effect without the invalid or unconstitutional provision or application, and to this end the
 provisions of this ordinance are declared severable.

3 SECTION 5. All ordinances or parts of ordinances in conflict herewith are to the extent of such
 4 conflict hereby repealed on the effective date of this amendment to the Comprehensive Plan.

5 SECTION 6. This ordinance will become effective immediately upon adoption; however, the 6 effective date of this amendment to the City of Gainesville Comprehensive Plan, if the 7 amendment is not timely challenged, will be 31 days after the state land planning agency 8 notifies the City that the plan amendment package is complete in accordance with Section 9 163.3184, Florida Statutes. If timely challenged, this Comprehensive Plan amendment will 10 become effective on the date the state land planning agency or the Administration Commission 11 enters a final order determining the amendment to be in compliance with Chapter 163, Florida 12 Statutes. No development orders, development permits, or land uses dependent on this 13 Comprehensive Plan amendment may be issued or commenced before this amendment has

14 become effective.

15	PASSED AND ADOPTED this	day of, 2020.	
16			
17			
18		LAUREN POE	
19		MAYOR	
20			
21	Attest:	Approved as to form and legality:	
22			
23			
24			
25	OMICHELE D. GAINEY	NICOLLE M. SHALLEY	
26	CLERK OF THE COMMISSION	CITY ATTORNEY	
27			
28	8 This ordinance passed on transmittal (first) reading this day of		
29	 - сонтосно в данни и протокование		
		Л	

1 This ordinance passed on adoption (second) reading this _____ day of ______ 2020.

Legal Description

DESCRIPTION FOR ANNEXATION AT THE SOUTHEAST CORNER OF SW WILLISTON ROAD AND ROCKY POINT ROAD INCLUDING A PORTION OF TAX PARCEL # 07240-000-000 AND TAX PARCELS # 07240-037-000, 07176-012-000, 07176-016-000, 07176-011-000, 07176-010-000, 07176-007-000 & 07176-000-000.

A PORTION OF THE MAP OF PROPERTY BELONGING TO MACKEY & HUDSON AS RECORDED IN DEED BOOK "J", PAGE 906 AND A PORTION OF LOTS 2, 3, AND 4 OF SERENOLA PLANTATION, AS RECORDED IN DEED BOOK "L", PAGES 480 AND 481 OF THE PUBLIC RECORDS OF ALACHUA COUNTY, FLORIDA AND A PORTION OF THE GARY GRANT, ALL LYING AND BEING IN TOWNSHIP 10 SOUTH, RANGE 19 EAST, ALACHUA COUNTY, FLORIDA, BEING MORE PARTICULARLY DESCRIBED AS FOLLOWS:

COMMENCE AT A POINT ON THE EXISTING CITY OF GAINESVILLE LIMIT LINE PER ORDINANCE NUMBER 001912 MARKING THE INTERSECTION OF THE SOUTH RIGHT-OF-WAY LINE OF SW WILLISTON ROAD ALSO KNOWN AS STATE ROAD 331 AND THE NORTHWEST CORNER OF THE "TOGETHER WITH" PORTION OF THAT CERTAIN PARCEL OF LAND AS DESCRIBED IN OFFICIAL RECORDS BOOK 4475, PAGE 1006 ALSO BEING THE SOUTHWEST CORNER OF THE INTERSECTION OF SAID WILLISTON ROAD AND SW 29TH DRIVE AND THE POINT OF BEGINNING OF THE HEREIN DESCRIBED PARCEL; THENCE ALONG SAID EXISTING CITY OF GAINESVILLE LIMIT LINE PER ORDINANCE NUMBER 001912 THE FOLLOWING 5 COURSES: 1.) S 09°05'14" W. 1,608.85 FEET 2.) S 40°54'46" E, 20.00 FEET; 3.) S 49°05'14" W, 649.34 FEET; 4.) S 21°41'17" W, 65.19 FEET TO THE EAST LINE OF ROCKY POINT ROAD; 5.) S 49°05'14" W, 100.00 FEET TO THE WEST LINE OF ROCKY POINT ROAD: THENCE LEAVING SAID EXISTING CITY OF GAINESVILLE LIMIT LINE S 40°52'37"E ALONG THE WEST RIGHT-OF-WAY LINE OF SAID ROCKY POINT ROAD ALSO BEING KNOWN AS COUNTY ROAD NUMBER 23, A DISTANCE OF 1,718.50 FEET TO A POINT ON A SOUTHWESTERLY PROJECTION OF THE SOUTHERLY RIGHT-OF-WAY LINE OF SW 56TH AVENUE; THENCE N 73°09'53 E ALONG SAID PROJECTION AND RIGHT-OF-WAY LINE A DISTANCE OF 175.36 FEET TO A POINT OF INTERSECTION ON SAID RIGHT-OF-WAY; THENCE N 84°06'56" E ALONG SAID SOUTH RIGHT-OF-WAY A DISTANCE OF 149.37 FEET TO A POINT LYING S 05°56'18" E. 33.00 FEET ON A SOUTHERLY EXTENSION OF THE WEST LINE OF SAID SERENOLA PLANTATION FROM A CONCRETE MONUMENT AT THE SOUTHWEST CORNER OF SAID SERENOLA PLANTATION ALSO BEING THE SOUTHWEST CORNER OF LOT 4 OF SAID SERENOLA PLANTATION: THENCE CONTINUE N 84°06'56" E ALONG SAID SOUTH RIGHT-OF-WAY A DISTANCE OF 1318.36 FEET TO A POINT ON A SOUTHERLY PROJECTION OF THE WEST LINE OF THAT CERTAIN PARCEL OF LAND AS DESCRIBED IN OFFICIAL RECORDS BOOK 4161, PAGE 270: THENCE N 05°32'43" W ALONG SAID SOUTHERLY PROJECTION 33.00 FEET TO A POINT ON THE NORTH RIGHT-OF-WAY LINE OF SAID SW 56TH AVENUE ALSO BEING THE SOUTHWEST

> ONE OF THREE: NOT COMPLETE WITHOUT ALL THREE SHEETS Exhibit A to Ordinance No. 190982 page 1 of 3

CORNER OF SAID PARCEL; THENCE CONTINUE N 05°32'43" W ALONG SAID WEST LINE A DISTANCE OF 663.75 FEET TO THE NORTHWEST CORNER OF SAID PARCEL ALSO BEING A POINT ON THE EXISTING CITY OF GAINESVILLE LIMIT LINE PER ORDINANCE NUMBER 030250; THENCE CONTINUE ALONG SAID EXISTING CITY LIMIT LINE THE FOLLOWING 7 COURSES; 1.) SOUTH 84°06 56" WEST, PARALLEL WITH THE SOUTH LINE OF SAID SERENOLA PLANTATION. 1023.15 FEET TO A POINT LYING 300 FEET PERPENDICULAR TO THE WEST LINE OF SAID SERENOLA PLANTATION, AT A POINT WHICH LIES NORTH 05°56'18" WEST, 663.44 FEET FROM THE CONCRETE MONUMENT FOUND AT THE SOUTHWEST CORNER OF SAID SERENOLA PLANTATION, AND SOUTH 05°56'18" EAST, 3939.09 FEET FROM A REBAR AND CAP (JW MYERS, PLS 3447) FOUND AT THE NORTHWEST CORNER OF SAID SERENOLA PLANTATION: 2.) NORTH 05°56'18" WEST, PARALLEL TO THE WEST LINE OF SAID SERENOLA PLANTATION, 879.95 FEET; 3.) NORTH 49°05'14" EAST, 330.77 FEET TO THE BEGINNING OF A CURVE CONCAVE NORTHWESTERLY AND HAVING A RADIUS OF 540.00 FEET; 4.) NORTHEASTERLY, ALONG THE ARC OF SAID CURVE AN ARC DISTANCE OF 172.00 FEET THROUGH A CENTRAL ANGLE OF 18°14'59" TO THE END OF SAID CURVE, SAID ARC BEING SUBTENDED BY A CHORD HAVING A BEARING AND DISTANCE OF NORTH 39° 57' 45" EAST, 171.27 FEET; 5.) NORTH 30°50'15" EAST 94.84 FEET TO THE BEGINNING OF A CURVE CONCAVE SOUTHEASTERLY AND HAVING A RADIUS OF 460.00 FEET; 6.) NORTHEASTERLY, ALONG THE ARC OF SAID CURVE, THROUGH A CENTRAL ANGLE OF 18°14'59" AN ARC DISTANCE OF 146.52 FEET TO THE END OF SAID CURVE. SAID ARC BEING SUBTENDED BY A CHORD HAVING A BEARING AND DISTANCE OF N 39°57'45" E, 145.90 FEET; 7.) NORTH 49°05'14" EAST, 251.14 FEET TO A POINT ON THE EXISTING CITY OF GAINESVILLE LIMIT LINE PER ORDINANCE NO.150818 ALSO BEING THE SOUTHWEST CORNER OF THE "TOGETHER WITH" PORTION OF THAT CERTAIN PARCEL OF LAND AS DESCRIBED IN OFFICIAL RECORDS BOOK 4475, PAGE 1006; THENCE ALONG THE WESTERLY LINE OF SAID PARCEL AND EXISTING CITY LIMIT LINE NORTH 40°54'00" WEST, 726.04 FEET TO THE POINT OF BEGINNING, SAID PARCEL CONTAINING 86.64 ACRES, MORE OR LESS.

> TWO OF THREE: NOT COMPLETE WITHOUT ALL THREE SHEETS Exhibit A to Ordinance No. 190982 page 2 of 3

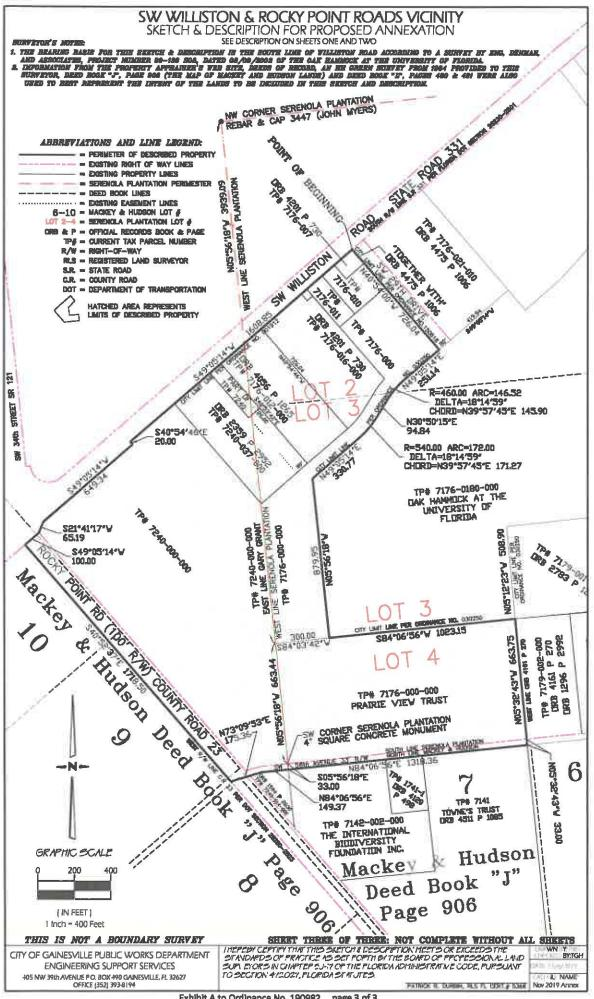
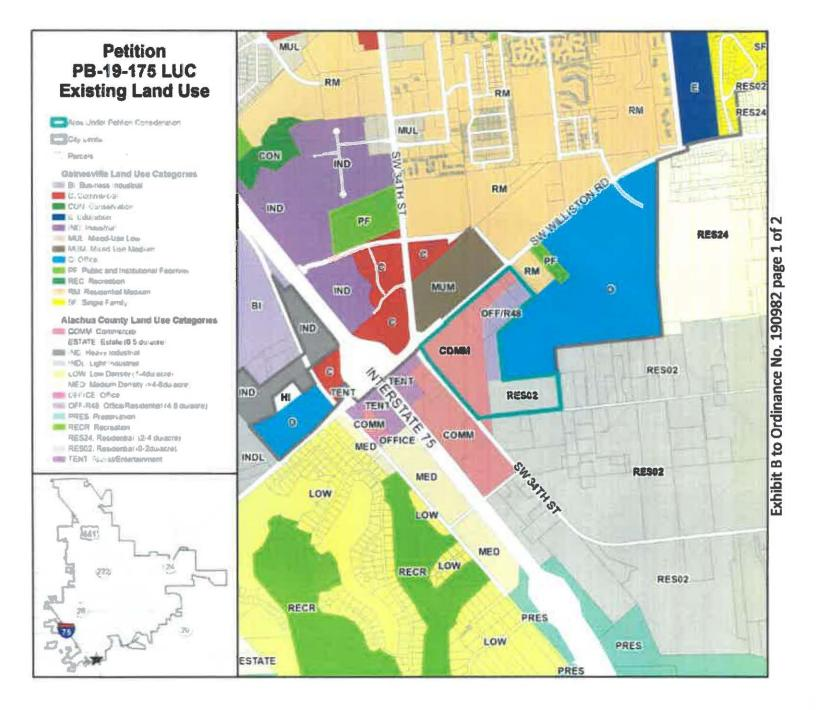
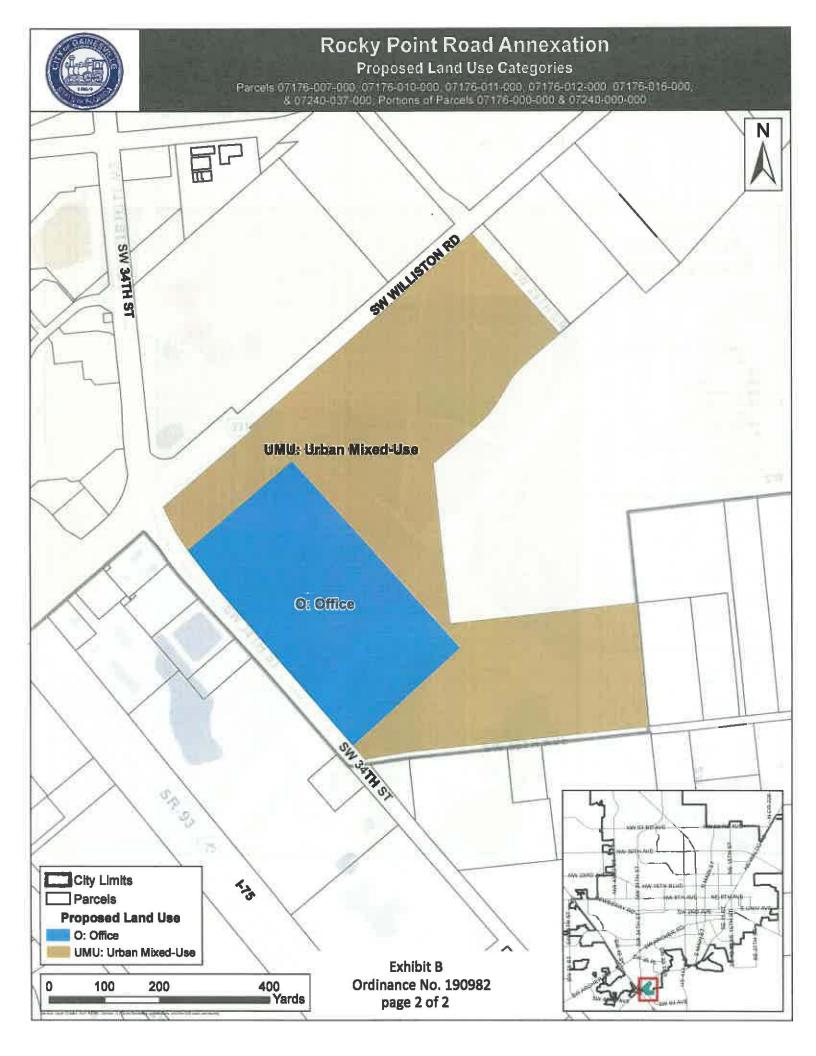


Exhibit A to Ordinance No. 190982 page 3 of 3





LAND USE CATEGORIES

Parcel Number	Existing LUC	Proposed LUC
07176-007-000	СОММ	EUMU
07176-010-000	СОММ	EUMU
07176-011-000	СОММ	E UMU
07240-037-000	COMM, OFF/R	OMU
07176-016-000	COMM, OFF/R	OMU
07176-012-000	COMM, OFF/R	A NMN
07240-000-000 A PORTION OF	СОММ	<u>е ими</u> , о
07176-000-000	COMM, OFF/R, RES	O, SF <u>UMU</u>

Key - Land Use Categories

UMU - City of Gainesville Urban Mixed Use

O – City of Gainesville Office

C - City of Gainesville Commercial

SF -- City of Gainesville Single Family

COMM – Alachua County Commercial

OFF/R – Alachua County Office/Residential

RES – Alachua County Residential