Legislative # 190983

1	ORDINANCE NO. 190983
2	
3	An ordinance of the Clty of Gainesville, Florida, amending the Zoning Map
4	Atlas by rezoning approximately 86.64 acres of property generally located
5	south of SW Williston Road, west of SW 29th Drive, north of SW 56th Avenue,
6	and east of SW 34 th Street, as more specifically described in this ordinance,
7	from Alachua County Business Highway (BH) district, Alachua County
8	Residential Professional (RP) district, and Alachua County Single Family Estate
9	Residential (RE) district to City of Gainesville General Office (OF) district , City
10	of Gainesville General Business (BUS) district, and City of Gainesville
11	Residential Single-Family (RSF-1) district and City of Gainesville Urban 7 (U7)
12	district; providing directions to the City Manager; providing a severability
13	clause; providing a repealing clause; and providing an effective date.
14	
15	
16	WHEREAS, Section 163.3167, Florida Statutes, requires the City of Gainesville to maintain a
17	Comprehensive Plan to guide the future development and growth of the city; and
18	WHEREAS, Section 163.3177(6), Florida Statutes, requires the City of Gainesville
19	Comprehensive Plan to include a Future Land Use Element with a Future Land Use Map that
20	designates the future general distribution, location, and extent of the uses of land for
21	residential, commercial, industry, agriculture, recreation, conservation, education, public
22	facilities, and other categories of the public and private uses of land, with the goals of
23	protecting natural and historic resources, providing for the compatibility of adjacent land uses,
24	and discouraging the proliferation of urban sprawl; and
25	WHEREAS, the City of Gainesville is required by Section 163.3202, Florida Statutes, to adopt or
26	amend and enforce land development regulations that are consistent with and implement the
27	Comprehensive Plan and that are combined and compiled into a single land development code
28	for the city; and

1

1	WHEREAS, the City of Gainesville Land Development Code (Chapter 30 of the City of Gainesville
2	Code of Ordinances) establishes zoning districts to implement the Comprehensive Plan and
3	land development regulations on specific classifications of land within the city; and
4	WHEREAS, this ordinance, which was noticed as required by law, will amend the Zoning Map
5	Atlas by rezoning the property that is the subject of this ordinance; and
6	WHEREAS, the City Plan Board, which acts pursuant to the authority granted in Section 4.02 of
7	the Charter Laws of the City of Gainesville and which acts as the Local Planning Agency
8	pursuant to Section 163.3174, Florida Statutes, held a public hearing on February 27, 2020, and
9	voted to recommend that the City Commission approve this rezoning; and
10	WHEREAS, an advertisement no less than two columns wide by ten inches long was placed in a
11	newspaper of general circulation and provided the public with at least seven days' advance
12	notice of this ordinance's first public hearing to be held by the City Commission; and
13	WHEREAS, a second advertisement no less than two columns wide by ten inches long was
14	placed in the aforesaid newspaper and provided the public with at least five days' advance
15	notice of this ordinance's second public hearing to be held by the City Commission; and
16	WHEREAS, public hearings were held pursuant to the notice described above at which hearings
17	the parties in interest and all others had an opportunity to be and were, in fact, heard; and
18	WHEREAS, the City Commission finds that the rezoning of the subject property will be
1 9	consistent with the City of Gainesville Comprehensive Plan when the amendment to the
20	Comprehensive Plan adopted by Ordinance No. 190982 becomes effective as provided therein.
21	NOW, THEREFORE, BE IT ORDAINED BY THE CITY COMMISSION OF THE CITY OF GAINESVILLE,
22	FLORIDA:

Petition PB-19-176 ZON CODE: Words <u>underlined</u> are additions; words stricken are deletions.

2

1 SECTION 1. The Zoning Map Atlas of the City of Gainesville is amended by rezoning the following property from Alachua County Business Highway (BH) district, Alachua County 2 Residential Professional (RP) district, and Alachua County Single Family Estate Residential (RE) 3 district to City of Gainesville General Office (OF) district, City of Gainesville General Business 4 (BUS) district, and City of Gainesville Residential Single-Family (RSF-1) district and City of 5 Gainesville Urban 7 (U7) district: 6 See legal description attached as **Exhibit A** and made a part hereof as if set forth 7 in full. The location of the property is shown on **Exhibit B** for visual reference. 8 9 The individual parcels' zoning districts are shown in Exhibit C. In the event of 10 conflict or inconsistency, Exhibit A shall prevail over Exhibit B and Exhibit C. 11 SECTION 2. The City Manager or designee is authorized and directed to make the necessary 12 changes to the Zoning Map Atlas to comply with this ordinance. 13 SECTION 3. If any word, phrase, clause, paragraph, section, or provision of this ordinance or 14 15 the application hereof to any person or circumstance is held invalid or unconstitutional, such finding will not affect the other provisions or applications of this ordinance that can be given 16 effect without the invalid or unconstitutional provision or application, and to this end the 17 provisions of this ordinance are declared severable. 18 **SECTION 4.** All ordinances or parts of ordinances in conflict herewith are to the extent of such 19 20 conflict hereby repealed. SECTION 5. This ordinance will become effective immediately upon adoption; however, the 21 rezoning will not become effective until the amendment to the City of Gainesville 22 Comprehensive Plan adopted by Ordinance No. 190982 becomes effective as provided therein. 23 24

PASSED AND ADOPTED this day of	, 2020.
	LAUREN POE
	MAYOR
Attest:	Approved as to form and legality:
OMICHELE D. GAINEY	NICOLLE M. SHALLEY
CLERK OF THE COMMISSION	CITY ATTORNEY
This ordinance passed on first reading this	day of, 20
This ordinance passed on second reading t	his day of, 202

Legal Description

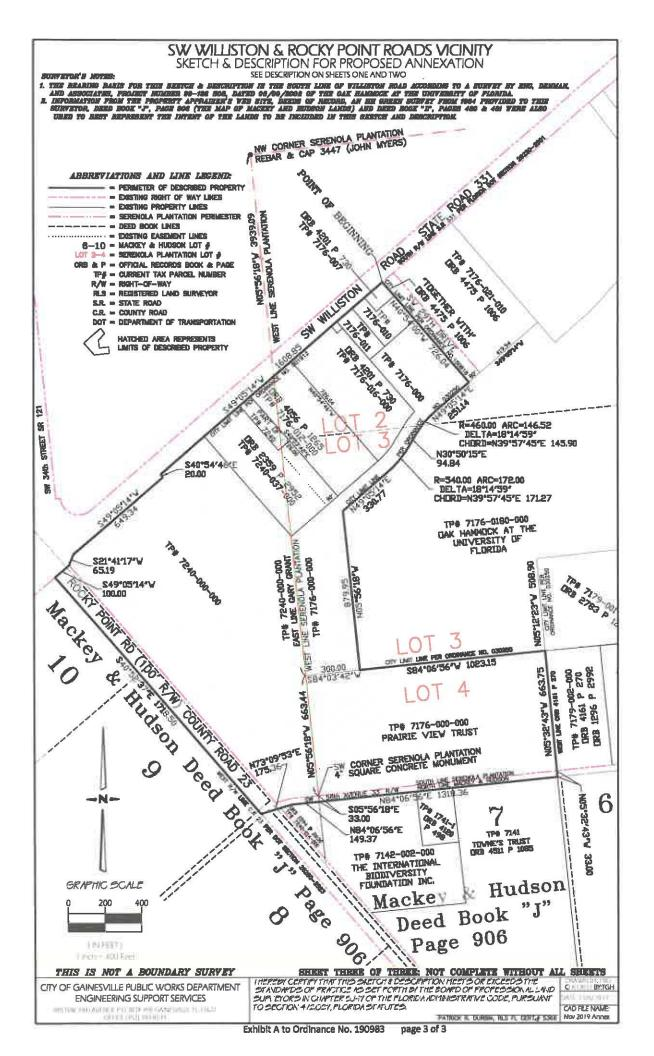
DESCRIPTION FOR ANNEXATION AT THE SOUTHEAST CORNER OF SW WILLISTON ROAD AND ROCKY POINT ROAD INCLUDING A PORTION OF TAX PARCEL # 07240-000-000 AND TAX PARCELS # 07240-037-000, 07176-012-000, 07176-016-000, 07176-011-000, 07176-010-000, 07176-007-000 & 07176-000-000.

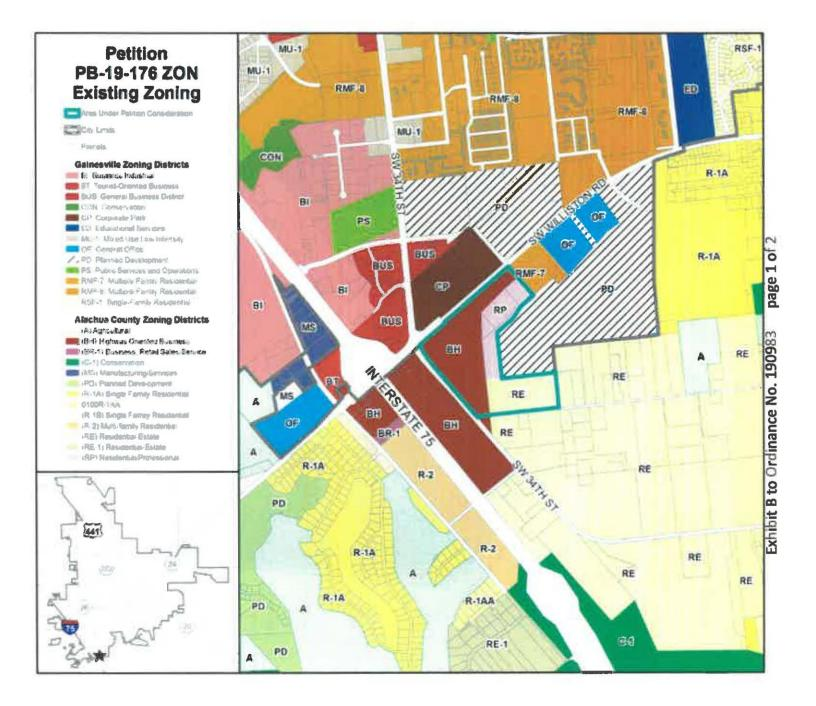
A PORTION OF THE MAP OF PROPERTY BELONGING TO MACKEY & HUDSON AS RECORDED IN DEED BOOK "J", PAGE 906 AND A PORTION OF LOTS 2, 3, AND 4 OF SERENOLA PLANTATION, AS RECORDED IN DEED BOOK "L", PAGES 480 AND 481 OF THE PUBLIC RECORDS OF ALACHUA COUNTY, FLORIDA AND A PORTION OF THE GARY GRANT, ALL LYING AND BEING IN TOWNSHIP 10 SOUTH, RANGE 19 EAST, ALACHUA COUNTY, FLORIDA, BEING MORE PARTICULARLY DESCRIBED AS FOLLOWS:

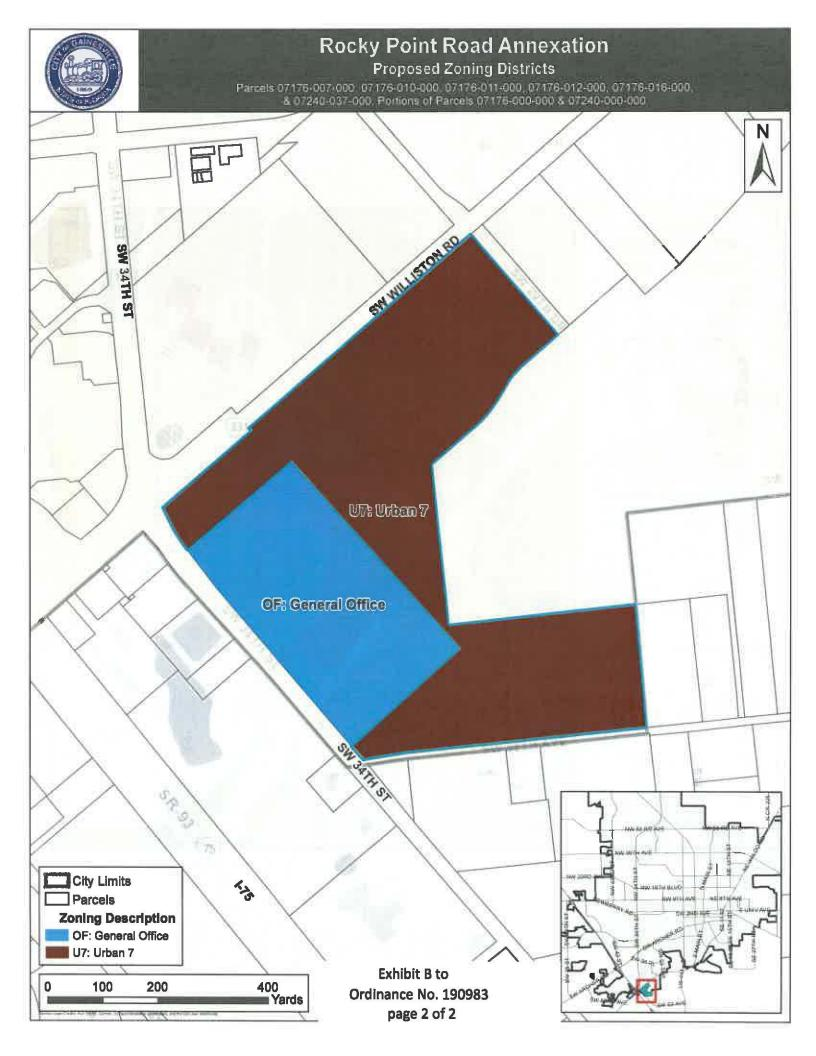
COMMENCE AT A POINT ON THE EXISTING CITY OF GAINESVILLE LIMIT LINE PER ORDINANCE NUMBER 001912 MARKING THE INTERSECTION OF THE SOUTH RIGHT-OF-WAY LINE OF SW WILLISTON ROAD ALSO KNOWN AS STATE ROAD 331 AND THE NORTHWEST CORNER OF THE "TOGETHER WITH" PORTION OF THAT CERTAIN PARCEL OF LAND AS DESCRIBED IN OFFICIAL RECORDS BOOK 4475. PAGE 1006 ALSO BEING THE SOUTHWEST CORNER OF THE INTERSECTION OF SAID WILLISTON ROAD AND SW 29TH DRIVE AND THE POINT OF BEGINNING OF THE HEREIN DESCRIBED PARCEL: THENCE ALONG SAID EXISTING CITY OF GAINESVILLE LIMIT LINE PER ORDINANCE NUMBER 001912 THE FOLLOWING 5 COURSES: 1.) S 09°05'14" W, 1.608.85 FEET 2.) S 40°54'46" E. 20.00 FEET: 3.) S 49°05'14" W. 649.34 FEET; 4.) S 21°41'17" W. 65.19 FEET TO THE EAST LINE OF ROCKY POINT ROAD; 5.) S 49°05'14" W, 100.00 FEET TO THE WEST LINE OF ROCKY POINT ROAD: THENCE LEAVING SAID EXISTING CITY OF GAINESVILLE LIMIT LINE S 40°52'37"E ALONG THE WEST RIGHT-OF-WAY LINE OF SAID ROCKY POINT ROAD ALSO BEING KNOWN AS COUNTY ROAD NUMBER 23, A DISTANCE OF 1,718.50 FEET TO A POINT ON A SOUTHWESTERLY PROJECTION OF THE SOUTHERLY RIGHT-OF-WAY LINE OF SW 56TH AVENUE; THENCE N 73°09'53 E ALONG SAID PROJECTION AND RIGHT-OF-WAY LINE A DISTANCE OF 175.36 FEET TO A POINT OF INTERSECTION ON SAID RIGHT-OF-WAY; THENCE N 84°06'56" E ALONG SAID SOUTH RIGHT-OF-WAY A DISTANCE OF 149.37 FEET TO A POINT LYING S 05°56'18" E. 33.00 FEET ON A SOUTHERLY EXTENSION OF THE WEST LINE OF SAID SERENOLA PLANTATION FROM A CONCRETE MONUMENT AT THE SOUTHWEST CORNER OF SAID SERENOLA PLANTATION ALSO BEING THE SOUTHWEST CORNER OF LOT 4 OF SAID SERENOLA PLANTATION; THENCE CONTINUE N 84°06'56" E ALONG SAID SOUTH RIGHT-OF-WAY A DISTANCE OF 1318.36 FEET TO A POINT ON A SOUTHERLY PROJECTION OF THE WEST LINE OF THAT CERTAIN PARCEL OF LAND AS DESCRIBED IN OFFICIAL RECORDS BOOK 4161. PAGE 270: THENCE N 05°32'43" W ALONG SAID SOUTHERLY PROJECTION 33.00 FEET TO A POINT ON THE NORTH RIGHT-OF-WAY LINE OF SAID SW 56TH AVENUE ALSO BEING THE SOUTHWEST

CORNER OF SAID PARCEL; THENCE CONTINUE N 05°32'43" W ALONG SAID WEST LINE A DISTANCE OF 663.75 FEET TO THE NORTHWEST CORNER OF SAID PARCEL ALSO BEING A POINT ON THE EXISTING CITY OF GAINESVILLE LIMIT LINE PER ORDINANCE NUMBER 030250: THENCE CONTINUE ALONG SAID EXISTING CITY LIMIT LINE THE FOLLOWING 7 COURSES; 1.) SOUTH 84°06 56" WEST, PARALLEL WITH THE SOUTH LINE OF SAID SERENOLA PLANTATION. 1023.15 FEET TO A POINT LYING 300 FEET PERPENDICULAR TO THE WEST LINE OF SAID SERENOLA PLANTATION, AT A POINT WHICH LIES NORTH 05°56'18" WEST, 663.44 FEET FROM THE CONCRETE MONUMENT FOUND AT THE SOUTHWEST CORNER OF SAID SERENOLA PLANTATION, AND SOUTH 05°56'18" EAST, 3939.09 FEET FROM A REBAR AND CAP (JW MYERS, PLS 3447) FOUND AT THE NORTHWEST CORNER OF SAID SERENOLA PLANTATION; 2.) NORTH 05°56'18" WEST, PARALLEL TO THE WEST LINE OF SAID SERENOLA PLANTATION, 879.95 FEET; 3.) NORTH 49°05'14" EAST, 330.77 FEET TO THE BEGINNING OF A CURVE CONCAVE NORTHWESTERLY AND HAVING A RADIUS OF 540.00 FEET; 4.) NORTHEASTERLY, ALONG THE ARC OF SAID CURVE AN ARC DISTANCE OF 172.00 FEET THROUGH A CENTRAL ANGLE OF 18°14'59" TO THE END OF SAID CURVE, SAID ARC BEING SUBTENDED BY A CHORD HAVING A BEARING AND DISTANCE OF NORTH 39° 57' 45" EAST, 171.27 FEET; 5.) NORTH 30°50'15" EAST 94.84 FEET TO THE BEGINNING OF A CURVE CONCAVE SOUTHEASTERLY AND HAVING A RADIUS OF 460.00 FEET; 6.) NORTHEASTERLY, ALONG THE ARC OF SAID CURVE, THROUGH A CENTRAL ANGLE OF 18°14'59" AN ARC DISTANCE OF 146.52 FEET TO THE END OF SAID CURVE. SAID ARC BEING SUBTENDED BY A CHORD HAVING A BEARING AND DISTANCE OF N 39°57'45" E, 145.90 FEET; 7.) NORTH 49°05'14" EAST, 251.14 FEET TO A POINT ON THE EXISTING CITY OF GAINESVILLE LIMIT LINE PER ORDINANCE NO.150818 ALSO BEING THE SOUTHWEST CORNER OF THE "TOGETHER WITH" PORTION OF THAT CERTAIN PARCEL OF LAND AS DESCRIBED IN OFFICIAL RECORDS BOOK 4475, PAGE 1006; THENCE ALONG THE WESTERLY LINE OF SAID PARCEL AND EXISTING CITY LIMIT LINE NORTH 40°54'00" WEST, 726.04 FEET TO THE POINT OF BEGINNING. SAID PARCEL CONTAINING 86.64 ACRES, MORE OR LESS.

> TWO OF THREE: NOT COMPLETE WITHOUT ALL THREE SHEETS Exhibit A to Ordinance No. 190983 page 2 of 3







ZONING DISTRICTS

Parcel Number	Existing Zoning Districts	Proposed Zoning Districts
07176-007-000	вн	BUS U7
07176-010-000	ВН	BUS U7
07176-011-000	BH	BUS UT
07240-037-000	BH, RP	OF <u>U7</u>
07176-016-000	BH, RP	OF <u>U7</u>
07176-012-000	BH, RP	OF <u>U7</u>
07240-000-000 A PORTION OF	ВН	BUS <u>U7</u> , OF
07176-000-000 A PORTION OF	BH, RP, RE	OF, RSF-1 <u>U7</u>

Key – Zoning Districts

<u>U7 – City of Gainesville Urban 7</u>

OF – City of Gainesville Office

BUS – City of Gainesville Generald Business

RSF-1 - City of Gainesville Single Family Residential

BH – Alachua County Highway Oriented Business

RP – Alachua County Residential/Professional

RE – Alachua County Residential Estate