# LEGISLATIVE # 200724A

#### **ORDINANCE NO. 200724**

1	
2	

7

8 9 An ordinance of the City of Gainesville, Florida, amending the Zoning Map Atlas by rezoning approximately 42.973 acres of property known as Oak Hall School generally located at 1700 SW 75<sup>th</sup> Street, as more specifically described in this ordinance, from Alachua County Planned Development (PD) to City of Gainesville Education (E); providing directions to the City Manager; providing a severability clause; providing a repealing clause; and providing an effective date.

10

13

14

15

16

17

18

19

20

21

22

23

26

27

11 12

WHEREAS, Section 163.3167, Florida Statutes, requires the City of Gainesville to maintain a

Comprehensive Plan to guide the future development and growth of the city; and

WHEREAS, Section 163.3177(6), Florida Statutes, requires the City of Gainesville Comprehensive Plan to include a Future Land Use Element with a Future Land Use Map that

designates the future general distribution, location, and extent of the uses of land for

residential, commercial, industry, agriculture, recreation, conservation, education, public

facilities, and other categories of the public and private uses of land, with the goals of

protecting natural and historic resources, providing for the compatibility of adjacent land uses,

and discouraging the proliferation of urban sprawl; and

WHEREAS, the City of Gainesville is required by Section 163.3202, Florida Statutes, to adopt or

amend and enforce land development regulations that are consistent with and implement the

Comprehensive Plan and that are combined and compiled into a single land development code

24 for the city; and

25 **WHEREAS,** the City of Gainesville Land Development Code (Chapter 30 of the City of Gainesville

Code of Ordinances) establishes zoning districts to implement the Comprehensive Plan and

land development regulations on specific classifications of land within the city; and

- 28 WHEREAS, this ordinance, which was noticed as required by law, will amend the Zoning Map
- 29 Atlas by rezoning the property that is the subject of this ordinance; and
- 30 WHEREAS, the City Plan Board, which acts pursuant to the authority granted in Section 4.02 of
- 31 the Charter Laws of the City of Gainesville and which acts as the Local Planning Agency
- pursuant to Section 163.3174, Florida Statutes, held a public hearing on January 28, 2021, and
- voted to provide a recommendation to the City Commission; and
- 34 **WHEREAS**, an advertisement no less than two columns wide by ten inches long was placed in a
- newspaper of general circulation and provided the public with at least seven days' advance
- notice of this ordinance's first public hearing to be held by the City Commission; and
- 37 **WHEREAS**, a second advertisement no less than two columns wide by ten inches long was
- 38 placed in the aforesaid newspaper and provided the public with at least five days' advance
- 39 notice of this ordinance's second public hearing to be held by the City Commission; and
- 40 WHEREAS, public hearings were held pursuant to the notice described above at which hearings
- 41 the parties in interest and all others had an opportunity to be and were, in fact, heard; and
- 42 WHEREAS, the City Commission finds that the rezoning of the subject property will be
- 43 consistent with the City of Gainesville Comprehensive Plan when the amendment to the
- 44 Comprehensive Plan adopted by Ordinance No. 200723 becomes effective as provided therein.
- NOW, THEREFORE, BE IT ORDAINED BY THE CITY COMMISSION OF THE CITY OF GAINESVILLE,
- 46 **FLORIDA**:
- 47 **SECTION 1.** The Zoning Map Atlas of the City of Gainesville is amended by rezoning the
- 48 following property from Alachua County Planned Development (PD) to City of Gainesville
- 49 Education (E):

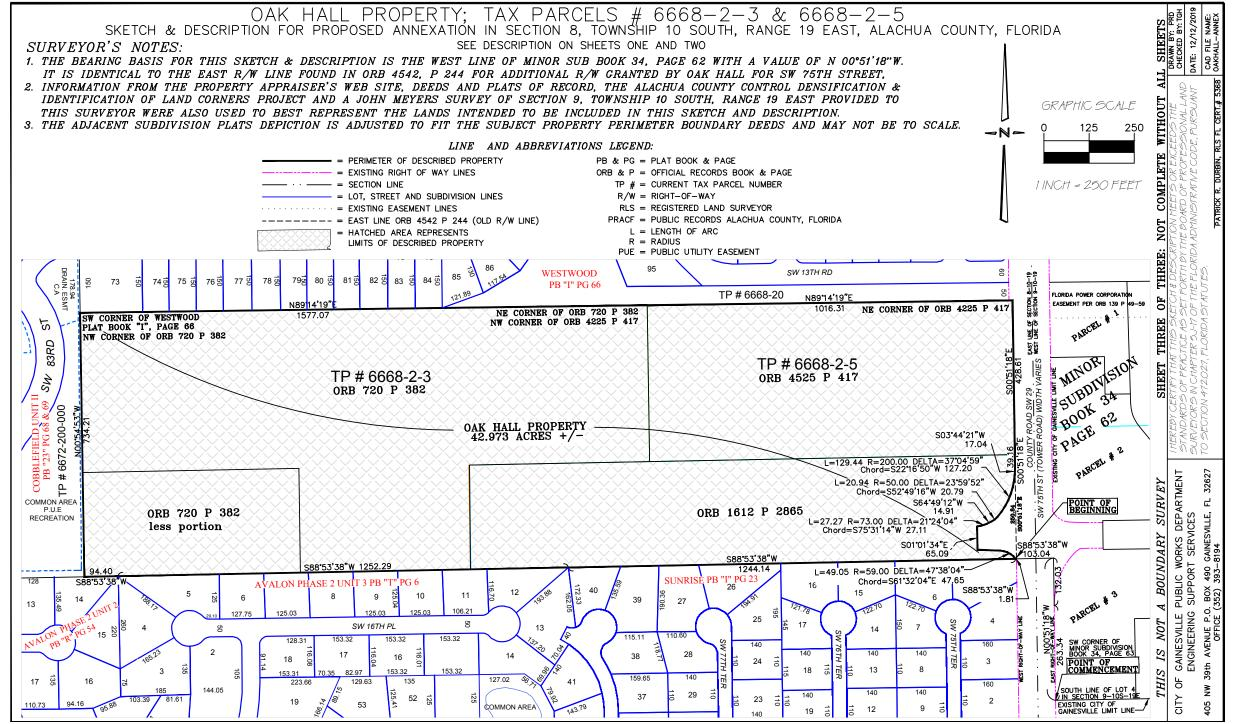
50		as <b>Exhibit A</b> and made a part hereof as if set			
51	in full. The location of the property is shown on <b>Exhibit B</b> for visual reference.				
52 52	in the event of conflict or inco	nsistency, <b>Exhibit A</b> shall prevail over <b>Exhibit I</b>	<b>5</b> .		
53 54	SECTION 2. The City Manager or designee is authorized and directed to make the necessary				
55	changes to the Zoning Map Atlas to comply with this ordinance.				
56	SECTION 3. If any word, phrase, class	use, paragraph, section, or provision of this c	ordinance or		
57	the application hereof to any person or circumstance is held invalid or unconstitutional, such				
58	finding will not affect the other provisions or applications of this ordinance that can be given				
59	effect without the invalid or unconstitutional provision or application, and to this end the				
60	provisions of this ordinance are declared severable.				
61	SECTION 4. All ordinances or parts of ordinances in conflict herewith are to the extent of such				
62	conflict hereby repealed.				
63	SECTION 5. This ordinance will become effective immediately upon adoption; however, the				
64	rezoning will not become effective until the amendment to the City of Gainesville				
65	Comprehensive Plan adopted by Ordinance No. 200723 becomes effective as provided therein.				
66					
67	PASSED AND ADOPTED this day of	of, 2021.			
68					
69					
70					
71		LAUREN POE			
72		MAYOR			
73	Attest:	Approved as to form and logality:			
74 75	Allest.	Approved as to form and legality:			
76					
77					
78	OMICHELE D. GAINEY	NICOLLE M. SHALLEY			
79	CITY CLERK	CITY ATTORNEY			

80
81
82 This ordinance passed on first reading this \_\_\_\_ day of \_\_\_\_, 2021.
83
84 This ordinance passed on second reading this \_\_\_\_ day of \_\_\_\_, 2021.

## OAK HALL PROPERTY; TAX PARCELS 6668-2-3 & 6668-2-5 DESCRIPTION FOR PROPOSED ANNEXATION IN SECTION 8, TOWNSHIP 10 SOUTH, RANGE 19 EAST, ALACHUA COUNTY, FLORIDA

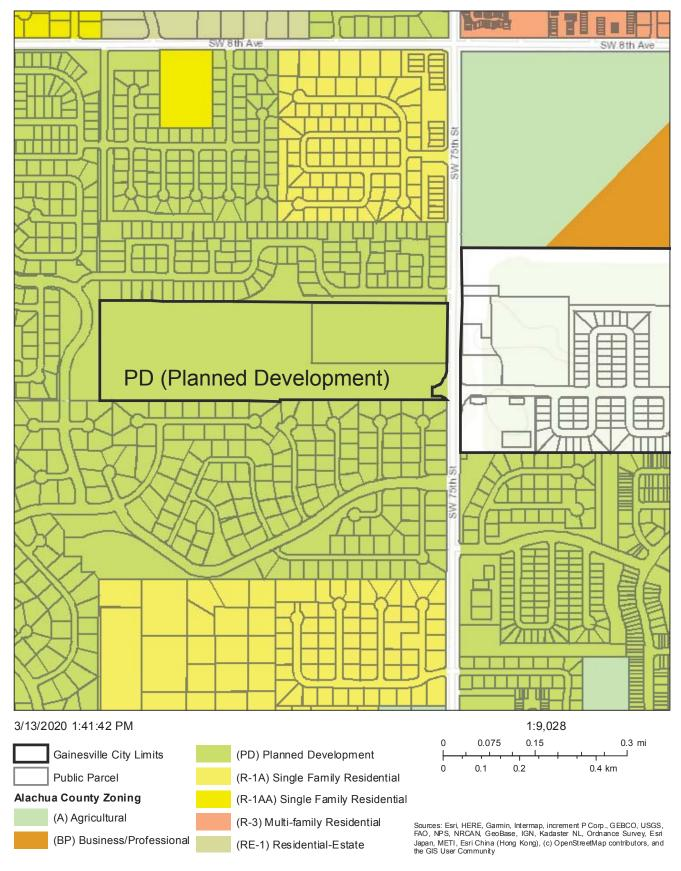
A PARCEL OF LAND LYING AND BEING IN SECTION 8, TOWNSHIP 10 SOUTH, RANGE 19 EAST, ALACHUA COUNTY, FLORIDA, BEING MORE PARTICULARLY DESCRIBED AS FOLLOWS:

COMMENCE AT THE SOUTHWEST CORNER OF PARCEL # 3 OF MINOR SUBDIVISION BOOK 34, PAGE 62 FILED AS AN UNRECORDED MAP IN THE PUBLIC RECORDS OF ALACHUA COUNTY. FLORIDA (HEREAFTER REFERRED TO AS PRACF) ALSO BEING A POINT ON THE EXISTING CITY OF GAINESVILLE LIMIT LINE PER CITY ORDINANCE NUMBER 150912 AND AT THE POINT OF INTERSECTION OF THE EAST RIGHT-OF-WAY LINE OF S.W. 75TH STREET (ALSO KNOWN AS TOWER ROAD) AND THE SOUTH LINE OF LOT NUMBER 4 IN SECTION 9, TOWNSHIP 10 SOUTH, RANGE 19 EAST SAID ALACHUA COUNTY, FLORIDA; THENCE N 00°51'18" W ALONG SAID CITY LIMIT LINE, THE WEST LINE OF SAID PARCEL # 3 AND THE EAST RIGHT-OF-WAY LINE OF S.W. 75TH STREET A DISTANCE OF 263.34 FEET TO A POINT OF INTERSECTION ON THE WEST LINE OF SAID LOT 3; THENCE LEAVING SAID WEST LINE OF LOT # 3 CONTINUE ALONG SAID CITY LIMIT LINE N 00°51'18" W A DISTANCE OF 132.03 FEET TO A POINT ON THE EASTERLY EXTENSION OF THE NORTH LINE OF "SUNRISE", PER THE PLAT THEREOF RECORDED IN PLAT BOOK "I", PAGE 23 PRACF; THENCE LEAVING SAID EXISTING CITY OF GAINESVILLE LIMIT LINE. S 88°53'38" W ALONG SAID EXTENSION A DISTANCE OF 103.04 FEET TO THE SOUTHEAST CORNER OF THAT CERTAIN PARCEL OF LAND AS DESCRIBED IN OFFICIAL RECORDS BOOK 4542, PAGE 244 (HEREAFTER ABBREVIATED ORB , P ) PRACF ALSO BEING A POINT ON THE NORTH LINE OF SAID PLAT OF "SUNRISE": THENCE CONTINUE S 88°53'38" W ALONG THE SOUTH LINE OF SAID PARCEL ALSO BEING THE SOUTH LINE OF THAT CERTAIN PARCEL OF LAND AS DESCRIBED IN ORB 1612, P 2865 PRACF A DISTANCE OF 1.81 FEET TO THE POINT OF BEGINNING OF THE HEREIN DESCRIBED PARCEL: THENCE CONTINUE S 88°53'38" W ALONG THE SOUTH LINE OF SAID PARCEL AND NORTH LINE OF SAID PLAT A DISTANCE OF 1244.14 FEET TO THE NORTHWEST CORNER OF SAID PLAT ALSO BEING THE NORTHEAST CORNER OF "AVALON PHASE 2, UNIT III" PER THE PLAT THEREOF AS RECORDED IN PLAT BOOK "T", PAGE 6 PRACF; THENCE CONTINUE S 88°53'38" W ALONG THE NORTH LINE OF SAID PLAT, SOUTH LINE OF SAID PARCEL AND THE SOUTH LINE OF THAT CERTAIN PARCEL OF LAND AS DESCRIBED IN ORB 720 P 383 (INCLUDING "LESS PORTION") A DISTANCE OF 1252.29 FEET TO THE NORTHWEST CORNER OF SAID PLAT ALSO BEING THE NORTHEAST CORNER OF "AVALON PHASE 2, UNIT II" PER THE PLAT THEREOF AS RECORDED IN PLAT BOOK "R", PAGE 54 PRACF; THENCE CONTINUE S 88°53'38" W ALONG THE NORTH LINE OF SAID PLAT, AND SOUTH LINE OF SAID PARCEL A DISTANCE OF 94.40 FEET TO THE SOUTHWEST CORNER OF SAID PARCEL ALSO BEING THE SOUTHEAST CORNER OF "COBBLEFIELD UNIT II" PER THE PLAT THEREOF AS RECORDED IN PLAT BOOK "23", PAGES 68 & 69 PRACF; THENCE N00°54'53" W ALONG THE EAST LINE OF SAID "COBBLEFIELD UNIT II" A DISTANCE OF 734.21 FEET TO THE NORTHWEST CORNER OF SAID LANDS DESCRIBED IN ORB 720, P 383 PRACF ALSO BEING THE SOUTHWEST CORNER OF "WESTWOOD" PER THE PLAT THEREOF AS RECORDED IN PLAT BOOK "I", PAGE 66 PRACF; THENCE LEAVING SAID EAST LINE OF "COBBLEFIELD UNIT II", N 89°14'19" E ALONG THE NORTH LINE OF LANDS DESCRIBED IN SAID ORB 720, P 382 PRACF ALSO BEING THE SOUTH LINE OF SAID PLAT A DISTANCE OF 1577.07 FEET TO THE NORTHEAST CORNER OF SAID LANDS DESCRIBED IN ORB 720, P 382 PRACF ALSO BEING THE NORTHWEST CORNER OF THAT CERTAIN PARCEL OF LAND AS DESCRIBED IN ORB 4225, P 417 PRACF; THENCE CONTINUE N 89 °14'19" E ALONG THE SOUTH LINE OF SAID "WESTWOOD" AND NORTH LINE OF SAID LANDS DESCRIBED IN ORB 4525, P 417 PRACE A DISTANCE OF 1016.31 FEET TO THE NORTHEAST CORNER OF SAID LANDS ALSO BEING A POINT ON THE WEST RIGHT-OF-WAY LINE OF SAID S.W. 75TH STREET; THENCE S 00°51'18" E ALONG THE EAST LINE OF SAID LANDS AND WEST RIGHT-OF-WAY LINE OF SAID SW 75TH STREET A DISTANCE OF 428.61 FEET TO THE SOUTHEAST CORNER OF SAID LANDS ALSO BEING THE NORTHEAST CORNER OF LANDS DESCRIBED IN THE AFOREMENTIONED ORB 1612, P 2865 PRACF; THENCE CONTINUE ALONG THE EAST LINE OF SAID PARCEL ALSO BEING THE WEST RIGHT-OF-WAY LINE OF SAID SW 75TH STREET THE FOLLOWING 9 COURSES: 1.) S 00°51'18"E, 39.16 FEET; 2.) S 03°44'21" W, 17.04 FEET TO THE BEGINNING OF A CURVE CONCAVE TO THE NORTHWEST HAVING A RADIUS OF 200 FEET; 3.) ALONG THE ARC OF SAID CURVE 129.44 FEET THROUGH A CENTRAL ANGLE OF 37°04'59" BEING SUBTENDED BY A CHORD OF S 22°16'50" W, 127.20 FEET TO A POINT OF COMPOUND CURVATURE OF A CURVE CONCAVE TO THE NORTHWEST HAVING A RADIUS OF 50.00 FEET; 4.) ALONG THE ARC OF SAID CURVE 20.94 FEET THROUGH A CENTRAL ANGLE OF 23°59'52" BEING SUBTENDED BY A CHORD OF S 64°49'16" W, 20.79 FEET; 5.) S 64°49'12", 14.91 FEET TO THE BEGINNING OF A CURVE CONCAVE TO THE NORTHWEST HAVING A RADIUS OF 73.00 FEET; 6.) ALONG THE ARC OF SAID CURVE 27.27 FEET THROUGH A CENTRAL ANGLE OF 21°24'04" BEING SUBTENDED BY A CHORD OF S 75°31'14" W, 27.11; 7.) S 01°01'34", 65.09 FEET; 8.) S 87°38'07" E, 64.58 FEET TO THE BEGINNING OF A CURVE CONCAVE TO THE SOUTHWEST HAVING A RADIUS OF 59.00 FEET; 9.) ALONG THE ARC OF SAID CURVE 49.05 FEET THROUGH A CENTRAL ANGLE OF 47°38'04" BEING SUBTENDED BY A CHORD OF S 61°32'04" W, 47.65 FEET TO THE POINT OF BEGINNING OF THE HEREIN DESCRIBED PARCEL. CONTAINING 1,871,926 SQUARE FEET OR 42.973 ACRES, MORE OR LESS.

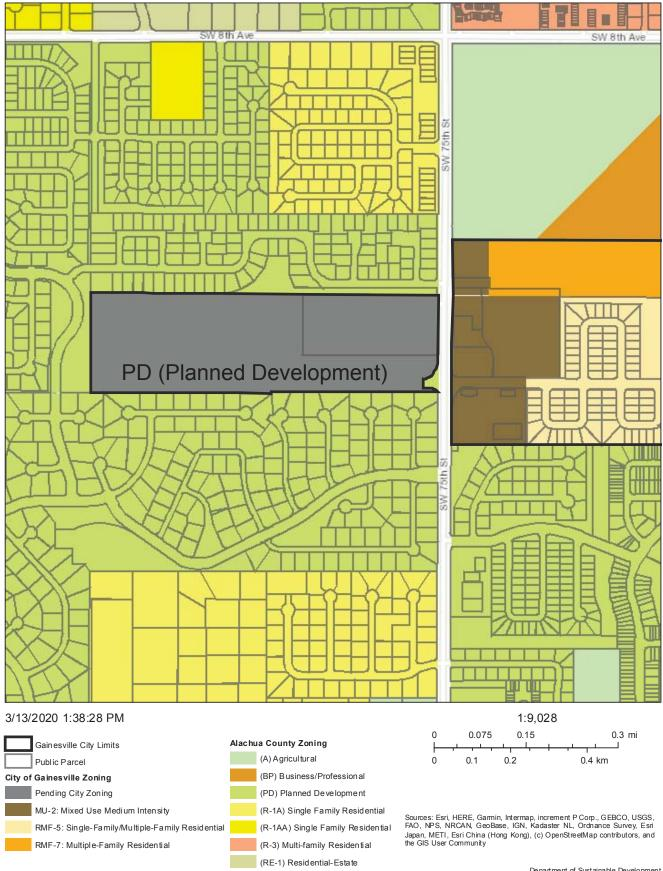


Page 3 of 3

### Oak Hall School Existing Zoning



### Oak Hall School Proposed Zoning



Department of Sustainable Development